



DEPARTMENT OF ASSESSMENT & TAXATION OF ASSESSMENT AND TAX ROLL



Preface

There have been no significant changes to the format or content of this Summary Book for 2021-22.

The entries in the Table of Contents below contain links to the appropriate page in this summary.

The page numbers of this document have been adjusted so the digital and printed versions match.

Table of Contents

General Information

Your Tax Dollar at Work	6
Average Tax Rate Countywide	7
Property Taxes Imposed Countywide	8
Property Value Countywide (by Property Class)	9
Average Residential RMV and Assessed Value	10
Total County Value and Total Taxes	11
Measure 5 Compression Loss by District	12
History of Real Market Value and Assessed Value	13
Top 20 Taxpayers in Washington County	14

Information by District

Real Market Value, M5 Value, and Assessed Value by Property Type by District	.15-24
Property Taxes Imposed by District and Measure 5 Category	.25-29
Detail of Taxing District Levies (Table 4a):	

County, Regional, Special
Washington County
Washington County - After 10/06/01
Washington County - After 01/01/13
Enhanced Sheriff Patrol District33
Urban Road Maintenance District
North Bethany County Service District35
Rainbow Lanes Special Road District
Metro Service District
Metro Service District - After 10/06/01
Metro Service District - After 01/01/13
Tri-Met

Port of Portland	.41
Tualatin Hills Park & Recreation District	.42
Tualatin Hills Park & Recreation District - After 10/06/01	.43
Tigard/Tualatin Aquatic District	.44
Tualatin Soil & Water Conservation District	.45
West Multnomah Soil & Water Conservation District	.46

Urban Renewal

osper Portland

Cities

City of Banks48
City of Banks - After 01/01/1349
City of Beaverton
City of Beaverton - After 10/06/0151
City of Cornelius
City of Cornelius - After 01/01/1353
City of Durham
City of Forest Grove
City of Forest Grove - After 10/06/01
City of Gaston
City of Hillsboro
City of Hillsboro - After 10/06/01
City of King City60
City of King City - Phase-In 201761
City of Lake Oswego - Operating62
City of Lake Oswego - After 10/06/0163
City of North Plains64
City of Portland65
City of Portland - Before 200166
City of Portland - After 10/06/0167
City of Portland - After 01/01/1368
City of Rivergrove
City of Sherwood70
City of Tigard71
City of Tigard - After 10/06/0172
City of Tualatin
City of Wilsonville

Fire Districts

Banks Rural Fire Protection District	75
Banks Rural Fire Protection District - After 01/01/13	76
Cornelius Rural Fire Protection District	77
Forest Grove Rural Fire Protection District	78
Gaston Rural Fire Protection District	79
Tualatin Valley Fire & Rescue	80
Tualatin Valley Fire & Rescue - After 10/06/01	81
Tualatin Valley Fire & Rescue - After 01/01/13	82

Water Districts

Clean Water Services	83
Raleigh Water District	84
Rivergrove Water District	85
Tualatin Valley Water District	86
West Slope Water District	87
Wolsborn Water District	88

Community College

Portland Community College	89
Portland Community College - After 10/06/01	90

Education Service Districts

Clackamas ESD	91
Multnomah ESD	92
NW Regional ESD	93
Willamette ESD	94

School Districts

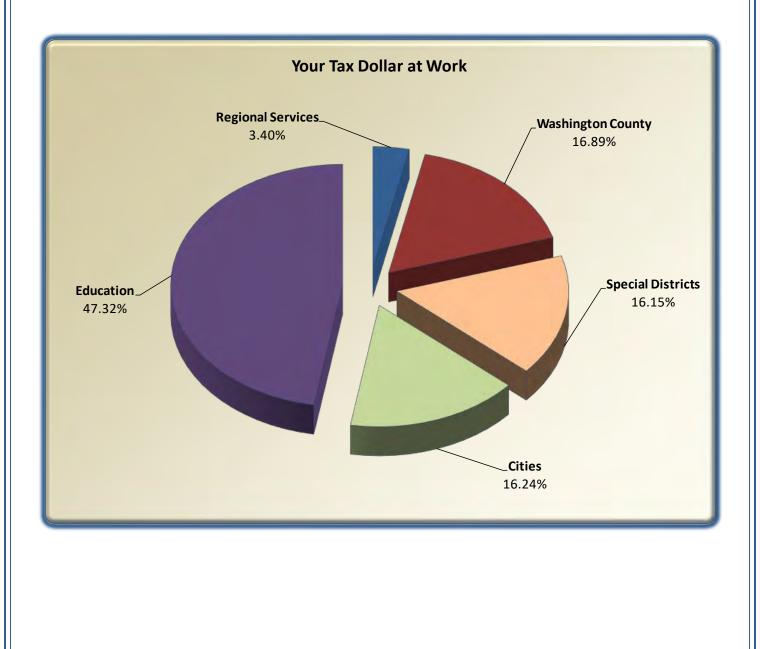
Banks School District	95
Banks School District - After 10/06/01	96
Beaverton School District	97
Beaverton School District - After 10/06/01	98
Forest Grove School District	99
Forest Grove School District - After 10/06/01	. 100

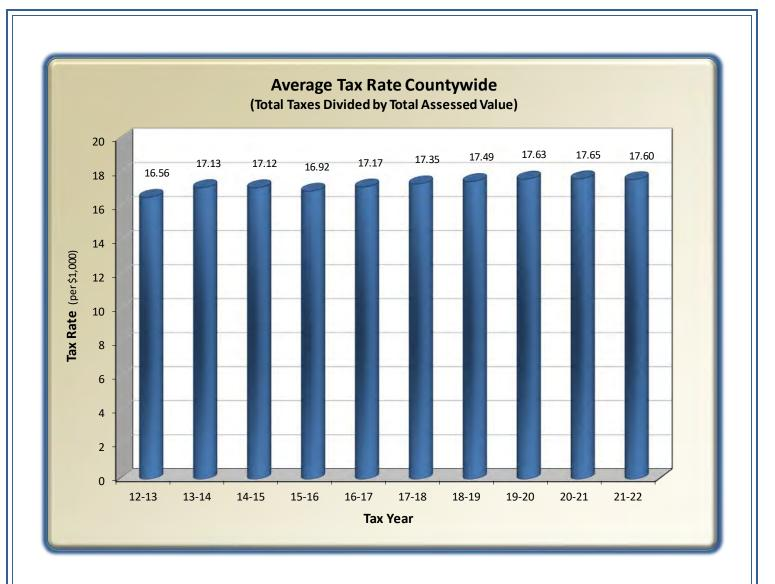
School Districts (Continued)

Information by Tax Code Area	
Tax Codes - Detail of Districts and Rates	. 125-240
Tax Rates by Code Area	. 241-252

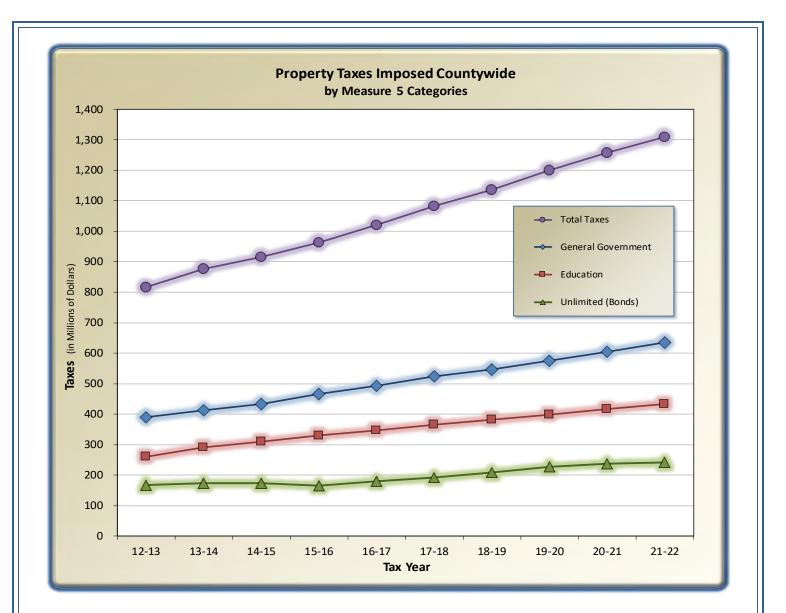
References and Guides	
Listing of Tax Code Prefixes for School Districts in Washington County	253
Listing of Tax Code Areas for Cities in Washington County	254
Glossary of Terminology	255-256

Department of Assessment & Taxation Summary of Assessment and Tax Roll 2021-2022

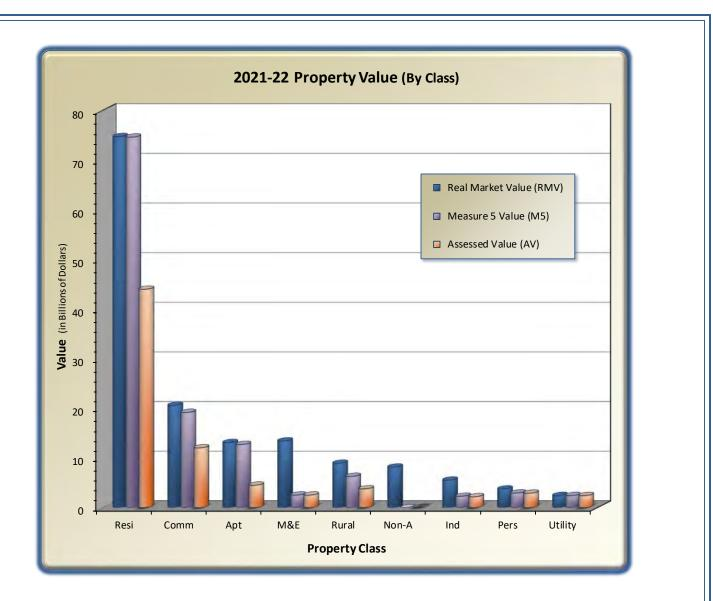




Tax Year	Property Taxes Levied	Tax Increase	Assessed Value	Value Increase	Tax Rate (per \$1,000)
21-22	\$1,308,813,816	4.0%	\$74,371,914,305	4.3%	17.60
20-21	\$1,257,993,592	4.9%	\$71,273,364,154	4.8%	17.65
19-20	\$1,199,410,118	5.6%	\$68,032,356,127	4.7%	17.63
18-19	\$1,136,109,030	5.1%	\$64,974,312,732	4.2%	17.49
17-18	\$1,081,328,939	5.9%	\$62,340,647,387	4.9%	17.35
16-17	\$1,020,651,805	6.0%	\$59,446,698,455	4.5%	17.17
15-16	\$962,850,377	5.1%	\$56,910,892,240	6.3%	16.92
14-15	\$915,946,763	4.5%	\$53,515,861,950	4.6%	17.12
13-14	\$876,876,619	7.3%	\$51,181,916,090	3.7%	17.13
12-13	\$817,381,673	2.1%	\$49,355,659,075	2.3%	16.56



Tax Year	General Government	Education	Unlimited (Bonds)	Total Taxes
21-22	\$634,164,807	\$433,002,466	\$241,646,608	\$1,308,813,816
20-21	\$603,597,842	\$416,279,524	\$238,116,226	\$1,257,993,592
19-20	\$574,449,536	\$398,559,683	\$226,400,899	\$1,199,410,118
18-19	\$545,655,493	\$381,063,346	\$209,390,191	\$1,136,109,030
17-18	\$523,646,888	\$365,757,882	\$191,924,169	\$1,081,328,939
16-17	\$492,624,739	\$347,398,232	\$180,628,834	\$1,020,651,805
15-16	\$466,855,383	\$330,891,001	\$165,103,993	\$962,850,377
14-15	\$432,552,190	\$310,600,507	\$172,794,066	\$915,946,763
13-14	\$412,571,651	\$290,241,977	\$174,062,991	\$876,876,619
12-13	\$390,099,665	\$260,006,408	\$167,275,600	\$817,381,673

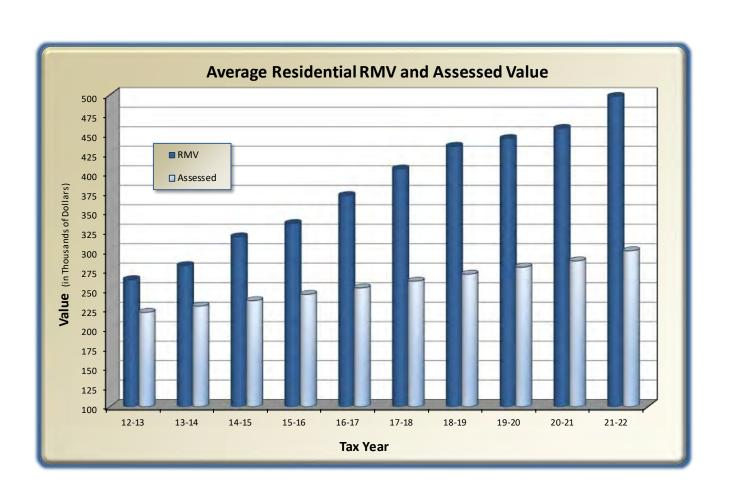


Property Class Grouping	2021-22 RMV	2021-22 M5	2021-22 AV
Residential	\$74,697,080,950	\$74,604,830,200	\$43,961,862,540
Commercial	\$20,589,439,740	\$19,178,988,460	\$12,044,653,950
Apartment	\$13,109,061,390	\$12,712,329,440	\$4,519,664,740
Machinery & Equipment	\$13,422,713,260	\$2,532,436,110	\$2,529,839,000
¹ Rural Residential	\$8,944,098,014	\$6,299,517,084	\$3,776,510,050
² Non-Assessable & Misc.	\$8,160,602,010	\$8,378,710	\$315,560
³ Industrial	\$5,542,504,210	\$2,289,497,480	\$2,192,609,550
Personal Property	\$3,753,084,991	\$2,953,283,628	\$2,913,912,615
Utility	\$2,441,568,896	\$2,441,568,896	\$2,432,546,300
Total	\$150,660,153,461	\$123,020,830,008	\$74,371,914,305

¹ Categories of Farm, Forest, and Rural are consolidated for 2021-22

² Non-Assessable & Misc. Category added for 2021-22

³ Industrial is state appraised



Tax Year	Average Real Market Value	Average Assessed Value
21-22	\$497,706	\$295,978
20-21	\$457,064	\$287,220
19-20	\$444,299	\$279,432
18-19	\$434,305	\$270,208
17-18	\$405,308	\$261,070
16-17	\$370,843	\$252,294
15-16	\$334,712	\$244,150
14-15	\$317,934	\$236,139
13-14	\$280,904	\$228,700
12-13	\$262,556	\$220,644

Typical residential properties are used to calculate the averages for Real Market Value, and Assessed Value each year. These are improved residential properties with a living area greater than 100 sq. ft. that are in residential neighborhoods. This list excludes properties with partial construction, exempt property, code-split accounts, pro-rated accounts, property with special use value, rural property, tract property and plexes.

Total County Value

Property Type	Real Market Value	Measure 5 Value	Taxable Assessed Value
Real Property	\$144,165,227,424	\$117,329,507,304	\$68,909,665,370
Personal Property	\$3,753,084,991	\$2,953,283,628	\$2,913,912,615
Manufactured Structures	\$300,272,150	\$296,470,180	\$115,790,020
Utility	\$2,441,568,896	\$2,441,568,896	\$2,432,546,300
Total	\$150,660,153,461	\$123,020,830,008	\$74,371,914,305

• For complete definitions of "Real Market Value", "Measure 5 Value", and "Taxable Assessed Value", please see the Glossary.

• The Assessment Date is January 1, 2021.

• Not reduced by Urban Renewal Excess Value.

Total Taxes

Property Type	Number of Accounts	Taxes
Real Property	195,562	\$1,215,656,206.32
Personal Property	22,675	\$51,074,188.38
Manufactured Structures	5,069	\$1,945,556.42
Utility	1,473	\$40,137,864.69
Total	224,779	\$1,308,813,815.81

• Includes all levies, special assessments, fees, and charges included in the tax statements.

Measure 5 Compression Loss by District

Education

School Districts	Tax Reduction
Banks School District	20,001.09
Beaverton School District	5,015,419.61
Forest Grove School District	68,774.97
Gaston School District	6,902.43
Hillsboro School District	874,546.11
Lake Oswego School District	36,537.27
Newberg School District	1,718.93
Portland School District	90,356.96
Scappoose School District	234.11
Sherwood School District	102,123.65
Tigard-Tualatin School District	2,526,843.23
Vernonia School District	206.26
West Linn School District	30,469.01

Community Colleges	Tax Reduction
Portland Community College	103,333.59

Education Service Districts	Tax Reduction
Clackamas ESD	102.16
Multnomah ESD	520.29
NW Regional ESD	55,945.59
Willamette ESD	109.40

General Government

County, Regional, Special	Tax Reduction
Washington County	635,289.79
Urban Road Maintenance District	0.73
Enhanced Sheriff Patrol District	52.96
Metro Service District	87,444.01
Port of Portland	155.61
Tualatin Hills Park & Recreation	2,525.40
Tigard/Tualatin Aquatic District	0.43
North Bethany Service District	3.27
Tualatin Soil & Water District	199.71

Cities	Tax Reduction
Gaston	141.95
Hillsboro	558.22
Portland	48,524.43

Fire	Tax Reduction
Banks RFPD	1.16
Gaston RFPD	1,525.40
Tualatin Valley Fire & Rescue	397,689.29

Urban Renewal Agencies	Tax Reduction
Portland UR	1,866.72
Portland Special Levy	465.63

Local Improvement Districts and Special Assessments				
Manufactured Home Dwelling Fee	10.57			
Road Maintenance LID	1,439.76			
Service District Lighting #1	422.87			
Job's Drainage District	108.87			

Education Total:

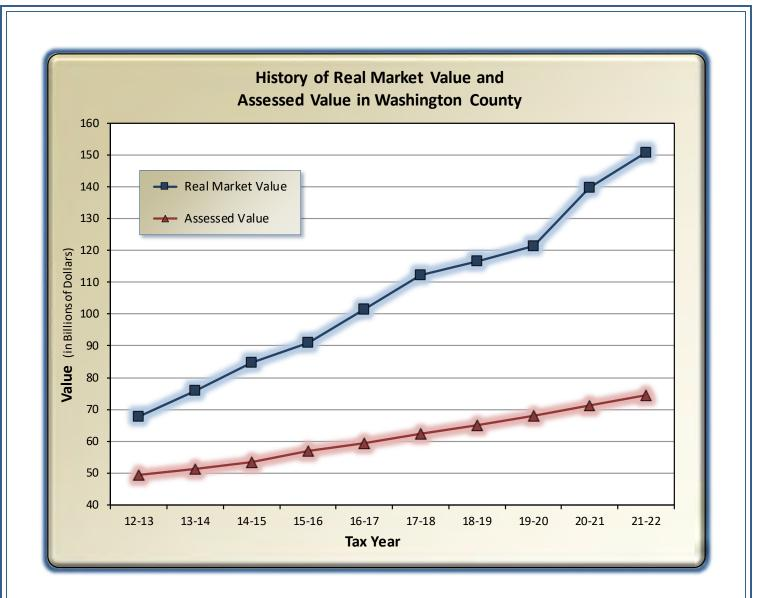
\$8,934,144.66

Government Total: \$1,178,426.78

Compression - Reduction in taxes required by the Measure 5 property tax rate limits approved in 1990. County assessors calculate compression as a dollar amount, but it can also be expressed as a tax rate. Compression is done on a property-by-property basis.

Measure 5 - Constitutional tax rate limitations passed by voters in November 1990, which can be found at Article XI, Section 11b, of the Oregon Constitution. Measure 5 limited school taxes to \$15 per \$1,000 of assessed value and non-school taxes to \$10 per \$1,000 of assessed value starting in 1991-92. The school limit fell by \$2.50 per \$1,000 each year until it reached \$5 per \$1,000 in 1995-96. The non-school limit remains at \$10 per \$1,000. Levies to pay bond principal and interest for capital construction projects are outside the limitation. The Measure 5 rate limits still apply under the provisions of Measure 50, passed in 1997, but now apply to M5 value.

Source: Oregon Property Tax Statistics, Oregon Dept. of Revenue (Rev. 8-02)



Tax Year	Real Market Value	Assessed Value
21-22	\$150,660,153,461	\$74,371,914,305
20-21	\$139,705,066,088	\$71,273,364,154
19-20	\$121,502,775,736	\$68,032,356,127
18-19	\$116,500,832,935	\$64,974,312,732
17-18	\$112,236,653,907	\$62,340,647,387
16-17	\$101,500,233,033	\$59,446,698,455
15-16	\$90,947,468,656	\$56,910,892,240
14-15	\$84,758,606,553	\$53,515,861,950
13-14	\$75,751,760,754	\$51,181,916,090
12-13	\$67,614,912,187	\$49,355,659,075

Rank	Owner Information	M50 Assd Value	Levied Taxes
1	INTEL CORPORATION	1,892,355,244	31,611,688.04
2	NIKE INC	1,450,518,012	25,402,283.21
3	PORTLAND GENERAL ELECTRIC CO	951,592,080	15,583,059.16
4	PACIFIC REALTY ASSOCIATES	426,502,345	7,406,381.99
5	NORTHWEST NATURAL GAS CO	430,076,890	6,903,541.58
6	VERIZON COMMUNICATIONS INC	338,930,000	5,706,086.26
7	GENENTECH INC	281,929,300	4,759,409.93
8	COMCAST CORPORATION	267,644,000	4,627,059.67
9	LAM RESEARCH CORPORATION	204,291,922	3,275,410.92
10	NORTHWEST FIBER LLC	195,724,800	3,240,040.45
11	BV CENTERCAL LLC	160,354,858	2,704,767.65
12	PPR WASHINGTON SQUARE LLC	149,818,353	2,659,693.05
13	FRED MEYER STORES INC	144,028,211	2,573,651.37
14	WORKDAY INC	140,081,449	2,364,568.02
15	MAXIM INTEGRATED PRODUCTS INC	135,363,010	2,229,685.96
16	WAL-MART	113,420,626	2,022,291.22
17	BEAVERTON LLC	118,470,960	1,956,426.51
18	LINCOLN CENTER LLC	108,792,857	1,898,977.55
19	PROVIDENCE HEALTH & SERVICES - OREGON	100,991,468	1,764,583.23
20	PORTLAND 2 LLC	73,547,120	1,522,850.51

2021-22 Top Taxpayers in Washington County

Wash	Washington County									
	Real	Personal	Mfd Str	Utility	Total	%	Change			
RMV	144,165,227,424	3,753,084,991	300,272,150	2,441,568,896	150,660,153,461	+	7.8%			
M5	117,329,507,304	2,953,283,628	296,470,180	2,441,568,896	123,020,830,008	+	7.3%			
AV	68,909,665,370	2,913,912,615	115,790,020	2,432,546,300	74,371,914,305	+	4.4%			

Enhai	Enhanced Sheriff Patrol									
	Real	Personal	Mfd Str	Utility	Total	%	Change			
RMV	42,369,022,650	455,548,069	133,254,300	413,703,615	43,371,528,634	+	7.3%			
M5	39,667,458,120	415,657,845	131,751,070	413,703,615	40,628,570,650	+	7.5%			
AV	22,997,958,740	408,472,540	50,110,220	413,084,300	23,869,625,800	+	3.4%			

Urbai	Urban Road Maintenance									
	Real	Personal	Mfd Str	Utility	Total	%	Change			
RMV	42,370,213,470	455,548,069	133,254,300	413,711,615	43,372,727,454	+	7.3%			
M5	39,668,648,940	415,657,845	131,751,070	413,711,615	40,629,769,470	+	7.5%			
AV	22,998,496,440	408,472,540	50,110,220	413,092,300	23,870,171,500	+	3.4%			

Rainb	Rainbow Lanes									
Real Personal Mfd Str Utility		Total	% Change							
RMV	32,962,730	20,407	239,120	1,085,600	34,307,857	+ 13.5%				
M5	27,937,450	20,407	239,120	1,085,600	29,282,577	+ 13.4%				
AV	14,378,690	7,770	165,110	1,085,600	15,637,170	+ 2.8%				

Metro								
	Real	Personal	Mfd Str	Utility	Total	%	Change	
RMV	134,409,045,910	3,646,068,702	271,676,860	2,175,743,689	140,502,535,161	+	7.8%	
M5	109,936,664,390	2,858,437,942	268,269,230	2,175,743,689	115,239,115,251	+	7.2%	
AV	64,504,409,790	2,821,672,434	101,460,910	2,167,521,300	69,595,064,434	+	4.4%	

Port	Port of Portland									
	Real	Personal	Mfd Str	Utility	Total	%	Change			
RMV	144,165,227,424	3,753,084,991	300,272,150	2,441,568,896	150,660,153,461	+	7.8%			
M5	117,329,507,304	2,953,283,628	296,470,180	2,441,568,896	123,020,830,008	+	7.3%			
AV	68,909,665,370	2,913,912,615	115,790,020	2,432,546,300	74,371,914,305	+	4.4%			

Tri-M	Tri-Met										
	Real	Personal	Mfd Str	Utility	Total	%	Change				
RMV	134,696,174,660	3,618,637,503	276,803,990	2,215,234,689	140,806,850,842	+	7.8%				
M5	110,110,610,530	2,830,627,733	273,375,530	2,215,234,689	115,429,848,482	+	7.2%				
AV	64,570,904,080	2,793,950,075	102,751,030	2,207,012,300	69,674,617,485	+	4.3%				

North	North Bethany Service District										
	Real	Personal	Mfd Str	Utility	Total	% Change					
RMV	1,627,841,570	110,166	0	9,986,000	1,637,937,736	+ 12.6%					
M5	1,341,119,580	99,695	0	9,986,000	1,351,205,275	+ 14.8%					
AV	772,957,780	77,095	0	9,986,000	783,020,875	+ 11.0%					

Tuala	Tualatin Hills Park & Recreation										
	Real	Personal	Mfd Str	Utility	Total	%	Change				
RMV	52,389,758,350	881,500,640	94,201,400	713,237,896	54,078,698,286	+	6.9%				
M5	48,749,162,800	869,129,906	93,547,240	713,237,896	50,425,077,842	+	6.8%				
AV	27,821,862,220	854,462,853	34,910,650	712,265,500	29,423,501,223	+	3.7%				

Aqua	Aquatic District (Tigard/Tualatin)										
	Real	Personal	Mfd Str	Utility	Total	tal % Chan					
RMV	20,868,687,390	465,239,292	50,765,220	311,703,718	21,696,395,620	+	6.1%				
M5	19,543,453,710	461,370,286	49,812,570	311,703,718	20,366,340,284	+	5.9%				
AV	11,804,664,660	452,622,924	19,349,010	311,101,800	12,587,738,394	+	3.2%				

West	West Multnomah Soil & Water Conservation District										
	Real	Personal	Mfd Str	Utility	Total	% Change					
RMV	257,666,070	1,208	2,880	1,834,000	259,504,158	+ 32.8%					
M5	257,665,780	1,208	2,880	1,834,000	259,503,868	+ 32.8%					
AV	145,469,220	1,208	0	1,834,000	147,304,428	+ 31.9%					

Tuala	Tualatin Soil & Water Conservation District										
	Real	Personal	Mfd Str	Utility	Total	%	Change				
RMV	143,907,561,354	3,753,083,783	300,269,270	2,439,734,896	150,400,649,303	+	7.8%				
M5	117,071,841,524	2,953,282,420	296,467,300	2,439,734,896	122,761,326,140	+	7.2%				
AV	68,764,196,150	2,913,911,407	115,790,020	2,430,712,300	74,224,609,877	+	4.3%				

Clean	Clean Water Services										
	Real	Personal	Mfd Str	Utility	Total	%	Change				
RMV	133,229,780,470	3,564,942,850	254,346,670	2,042,537,330	139,091,607,320	+	7.9%				
M5	109,058,648,070	2,777,075,835	251,215,300	2,042,537,330	114,129,476,535	+	7.2%				
AV	63,920,870,200	2,740,830,328	93,581,310	2,034,325,600	68,789,607,438	+	4.3%				

Portla	Portland Community College										
Real Personal Mfd Str		Utility	Total	% Change							
RMV	144,165,227,424	3,753,084,991	300,272,150	2,441,568,896	150,660,153,461	+	7.8%				
M5	117,329,507,304	2,953,283,628	296,470,180	2,441,568,896	123,020,830,008	+	7.2%				
AV	68,909,665,370	2,913,912,615	115,790,020	2,432,546,300	74,371,914,305	+	4.3%				

Clack	Clackamas ESD										
	Real	Personal	Mfd Str	Utility	Total	% CI	hange				
RMV	385,920,140	13,731,287	14,680	7,156,200	406,822,307	+	0.2%				
M5	371,389,700	13,639,155	14,680	7,156,200	392,199,735	+	0.2%				
AV	190,196,370	13,469,115	0	7,156,200	210,821,685	+	2.3%				

Multi	Multnomah ESD											
Real Personal Mfd Str Utility		Utility	Total	% Change								
RMV	740,218,680	483,088	111,990	5,790,000	746,603,758	+ 8.2%						
M5	719,864,450	483,088	111,990	5,790,000	726,249,528	+ 8.2%						
AV	394,482,910	399,414	92,380	5,790,000	400,764,704	+ 4.2%						

NW F	NW Regional ESD										
	Real	Personal	Mfd Str	Utility	Total	%	Change				
RMV	142,768,099,634	3,737,808,673	299,073,010	2,422,324,893	149,227,306,210	+	7.9%				
M5	115,999,756,994	2,938,099,442	295,271,040	2,422,324,893	121,655,452,369	+	7.3%				
AV	68,168,340,050	2,899,059,877	115,056,330	2,413,430,200	73,595,886,457	+	4.4%				

Willa	Willamette ESD											
	Real	Personal	Mfd Str	Utility	Total	% C	Change					
RMV	270,988,970	1,061,943	1,072,470	6,297,803	279,421,186	+	10.2%					
M5	238,496,160	1,061,943	1,072,470	6,297,803	246,928,376	+	11.4%					
AV	156,646,040	984,209	641,310	6,169,900	164,441,459	+	3.5%					

Bank	Banks School District										
	Real	Personal	Mfd Str	Utility	Total	% Cha	nge				
RMV	1,579,194,800	13,569,291	3,660,100	35,215,827	1,631,640,018	+ 7.	.3%				
M5	1,135,116,770	9,144,676	3,570,130	35,215,827	1,183,047,403	+ 7.	.2%				
AV	671,338,240	8,709,565	2,009,320	34,989,900	717,047,025	+ 3.	.9%				

Beav	Beaverton School District										
	Real	Personal	Mfd Str	Utility	Total	%	Change				
RMV	61,241,234,050	1,091,118,801	65,879,350	809,183,333	63,207,415,534	+	6.5%				
M5	56,803,404,310	1,076,871,064	65,500,980	809,183,333	58,754,959,687	+	6.5%				
AV	32,541,176,670	1,060,372,187	19,540,830	807,943,300	34,429,032,987	+	3.6%				

Fores	Forest Grove School District										
	Real Personal Mfd Str U		Utility	Total	% Change						
RMV	6,483,184,556	82,616,268	72,915,290	80,340,232	6,719,056,346	+ 9.6%					
M5	5,129,239,096	74,019,308	71,822,640	80,340,232	5,355,421,276	+ 10.5%					
AV	2,929,538,800	71,961,569	29,015,400	79,901,200	3,110,416,969	+ 5.5%					

Gasto	Gaston School District										
	Real	Personal	Mfd Str	Utility	Total	% Change					
RMV	555,984,510	2,309,546	1,798,850	10,578,300	570,671,206	+ 9.4%					
M5	410,173,040	1,949,358	1,798,850	10,578,300	424,499,548	+ 11.4%					
AV	223,151,560	1,798,616	1,084,890	10,578,300	236,613,366	+ 3.9%					

Hillsb	Hillsboro School District										
	Real	Personal	Mfd Str	Utility	Total	%	Change				
RMV	45,385,124,578	1,854,524,255	74,606,630	959,453,588	48,273,709,051	+	10.3%				
M5	27,074,254,798	1,088,529,500	73,669,450	959,453,588	29,195,907,336	+	8.9%				
AV	16,491,347,960	1,079,710,621	29,249,170	953,714,800	18,554,022,551	+	6.0%				

Hillsb	Hillsboro School District - Bond										
	Real	Personal	Mfd Str	Utility	Total	%	Change				
RMV	45,441,606,268	1,854,524,255	74,634,000	959,680,588	48,330,445,111	+	10.2%				
M5	27,099,446,178	1,088,529,500	73,696,820	959,680,588	29,221,353,086	+	8.9%				
AV	16,508,362,520	1,079,710,621	29,249,170	953,941,800	18,571,264,111	+	6.0%				

Lake	Lake Oswego School District										
	Real	Personal	Mfd Str	Utility	Total	% (Change				
RMV	145,366,060	3,514,687	0	5,396,900	154,277,647	+	3.5%				
M5	135,579,760	3,422,555	0	5,396,900	144,399,215	+	3.7%				
AV	73,254,640	3,348,116	0	5,396,900	81,999,656	+	2.2%				

Newl	Newberg School District										
	Real	Personal	Mfd Str	Utility	Total	% Change					
RMV	270,988,970	1,061,943	1,072,470	6,297,803	279,421,186	+ 10.2%					
M5	238,496,160	1,061,943	1,072,470	6,297,803	246,928,376	+ 11.4%					
AV	156,646,040	984,209	641,310	6,169,900	164,441,459	+ 3.5%					

Portla	Portland School District										
	Real	Personal	Mfd Str	Utility	Total	% Change					
RMV	740,218,680	483,088	111,990	5,790,000	746,603,758	+ 8.2%					
М5	719,864,450	483,088	111,990	5,790,000	726,249,528	+ 8.2%					
AV	394,482,910	399,414	92,380	5,790,000	400,764,704	+ 4.2%					

Scapp	Scappoose School District										
	Real Personal Mfd Str Utility		Total	%	Change						
RMV	29,055,130	81,116	46,080	396,000	29,578,326	+	5.9%				
M5	12,746,830	81,116	46,080	396,000	13,270,026	+	8.4%				
AV	7,613,940	81,116	40,240	396,000	8,131,296	+	5.3%				

Sherv	Sherwood School District										
	Real	Personal	Mfd Str	Utility	Total	%	Change				
RMV	6,624,355,530	229,866,828	29,392,710	215,456,795	7,099,071,863	+	8.2%				
M5	5,911,786,430	229,352,859	29,041,560	215,456,795	6,385,637,644	+	8.6%				
AV	3,516,629,670	227,024,121	14,765,000	214,807,800	3,973,226,591	+	6.6%				

Tigard	Tigard/Tualatin School District										
	Real	Personal	Mfd Str	Utility	Total	%	Change				
RMV	20,868,687,390	465,239,292	50,765,220	311,703,718	21,696,395,620	+	6.1%				
M5	19,543,453,710	461,370,286	49,812,570	311,703,718	20,366,340,284	+	5.9%				
AV	11,804,664,660	452,622,924	19,349,010	311,101,800	12,587,738,394	+	3.2%				

Verno	Vernonia School District										
	Real	Personal	Mfd Str	Utility	Total	%	Change				
RMV	35,006,450	1,704,441	8,780	152,600	36,872,271	+	6.8%				
M5	13,309,370	2,440	8,780	152,600	13,473,190	+	2.6%				
AV	7,582,920	0	2,470	152,600	7,737,990	+	4.7%				

West	West Linn School District										
	Real	Personal	Mfd Str	Utility	Total	% Change					
RMV	206,826,720	6,995,435	14,680	1,603,800	215,440,635	1.6%					
M5	202,082,580	6,995,435	14,680	1,603,800	210,696,495	1.6%					
AV	92,237,360	6,900,157	0	1,603,800	100,741,317	+ 3.5%					

Bank	Banks RFPD										
	Real	Personal	Mfd Str	Utility	Total	% Change					
RMV	1,190,580,240	12,765,224	3,272,230	16,971,707	1,223,589,401	+ 8.1%					
M5	975,025,400	8,615,847	3,178,220	16,971,707	1,003,791,174	+ 7.4%					
AV	582,296,700	8,251,016	1,745,050	16,745,900	609,038,666	+ 3.7%					

Corne	Cornelius RFPD										
	Real	Personal	Mfd Str	Utility	Total	% Change					
RMV	439,105,410	4,505,223	1,768,200	11,485,200	456,864,033	+ 5.8%					
M5	315,737,770	4,327,723	1,751,240	11,485,200	333,301,933	+ 6.5%					
AV	190,387,230	4,186,176	587,740	11,485,200	206,646,346	+ 3.5%					

Fores	Forest Grove RFPD										
	Real	Personal	Mfd Str	Utility	Total	%	Change				
RMV	1,125,445,286	8,593,032	2,505,900	35,220,130	1,171,764,348	+	7.4%				
M5	827,504,496	7,832,232	2,374,720	35,220,130	872,931,578	+	8.6%				
AV	480,004,320	7,442,990	1,648,340	35,018,900	524,114,550	+	4.2%				

Gasto	Gaston RFPD										
	Real	Personal	Mfd Str	Utility	Total	% (Change				
RMV	661,292,408	5,934,282	2,440,620	11,764,000	681,431,310	+	10.1%				
M5	516,683,408	4,794,557	2,440,620	11,764,000	535,682,585	+	11.2%				
AV	297,541,460	4,631,507	1,462,390	11,764,000	315,399,357	+	3.8%				

Tuala	Tualatin Valley Fire & Rescue										
	Real	Personal	Mfd Str	Utility	Total	%	Change				
RMV	95,734,173,690	1,742,431,932	202,128,080	1,480,000,628	99,158,734,330	+	6.8%				
M5	87,914,210,460	1,690,227,294	199,981,020	1,480,000,628	91,284,419,402	+	6.8%				
AV	51,250,977,520	1,661,248,964	80,810,900	1,479,103,800	54,472,141,184	+	3.7%				

City o	City of Banks										
	Real	Personal	Mfd Str	Utility	Total	%	Change				
RMV	315,628,610	3,662,430	333,970	2,835,300	322,460,310	+	11.5%				
M5	256,763,630	3,637,100	333,970	2,835,300	263,570,000	+	11.3%				
AV	148,591,670	3,484,155	138,870	2,835,300	155,049,995	+	4.9%				

City o	City of Beaverton										
	Real	Personal	Mfd Str	Utility	Total	%	Change				
RMV	20,785,018,790	474,346,785	9,380,400	389,632,437	21,658,378,412	+	5.8%				
M5	18,814,449,980	467,216,421	9,325,090	389,632,437	19,680,623,928	+	5.5%				
AV	10,604,175,180	458,200,696	1,269,030	388,891,000	11,452,535,906	+	3.5%				

City o	City of Cornelius										
	Real	Personal	Mfd Str	Utility	Total	% Change					
RMV	1,604,319,590	23,541,400	19,431,230	22,677,559	1,669,969,779	+ 13.5%					
M5	1,476,089,430	21,490,096	19,108,700	22,677,559	1,539,365,785	+ 14.0%					
AV	812,183,370	20,988,957	5,289,370	22,666,900	861,128,597	+ 10.2%					

City o	City of Durham										
	Real	Personal	Mfd Str	Utility	Total	% C	hange				
RMV	392,848,360	6,497,514	0	3,265,611	402,611,485	+	3.5%				
M5	385,643,410	6,497,514	0	3,265,611	395,406,535	+	3.5%				
AV	223,439,360	6,346,287	0	3,236,300	233,021,947	+	3.0%				

City o	City of Forest Grove										
	Real	Personal	Mfd Str	Utility	Total	% Change					
RMV	3,992,439,230	46,368,441	51,954,650	28,653,450	4,119,415,771	+ 10.0%					
M5	3,241,357,300	43,214,996	51,245,600	28,653,450	3,364,471,346	+ 10.6%					
AV	1,861,124,880	41,911,254	21,767,650	28,514,000	1,953,317,784	+ 5.3%					

City o	City of Gaston											
	Real	Personal	Mfd Str	Utility	Total	% Change						
RMV	95,212,390	644,404	290,570	1,340,700	97,488,064	+ 10.8%						
M5	75,373,680	644,404	290,570	1,340,700	77,649,354	+ 12.9%						
AV	37,151,860	604,857	137,230	1,340,700	39,234,647	+ 3.6%						

City o	City of Hillsboro										
	Real	Personal	Mfd Str	Utility	Total	%	Change				
RMV	38,378,735,440	1,887,546,283	16,103,390	785,394,879	41,067,779,992	+	10.1%				
M5	21,578,574,620	1,156,903,675	15,725,730	785,394,879	23,536,598,904	+	8.2%				
AV	13,147,561,040	1,149,598,157	2,140,470	779,766,600	15,079,066,267	+	6.4%				

City o	City of King City											
	Real	Personal	Mfd Str	Utility	Total	% C	hange					
RMV	854,234,680	5,687,459	11,477,900	15,627,600	887,027,639	+	7.0%					
M5	833,071,170	5,687,459	11,384,420	15,627,600	865,770,649	+	7.2%					
AV	486,208,700	5,462,557	6,243,390	15,627,600	513,542,247	+	2.8%					

City o	City of King City (Phase-In 2017)										
	Real	Personal	Mfd Str	Utility	Total	% Change					
RMV	116,867,150	0	0	758,000	117,625,150	+ 6.5%					
M5	116,164,330	0	0	758,000	116,922,330	+ 6.5%					
AV	76,521,890	0	0	758,000	77,279,890	+ 3.2%					

City o	City of Lake Oswego										
	Real	Personal	Mfd Str	Utility	Total	% Change					
RMV	17,951,110	1,361,382	0	181,600	19,494,092	+ 1.1%					
M5	17,949,670	1,361,382	0	181,600	19,492,652	+ 1.1%					
AV	10,545,970	1,331,849	0	181,600	12,059,419	4.7%					

City o	City of North Plains											
Real Personal Mfd Str		Utility Total		% Change								
RMV	721,838,680	12,532,441	187,570	11,345,600	745,904,291	+	15.1%					
M5	670,861,460	12,307,750	187,570	11,345,600	694,702,380	+	14.4%					
AV	374,600,640	12,074,622	141,560	11,345,600	398,162,422	+	7.9%					

City o	City of Portland											
	Real	Personal	Mfd Str	Utility	Total	% C	ìhange					
RMV	291,851,730	14,071,180	0	6,155,000	312,077,910	+	8.9%					
M5	286,604,300	13,904,213	0	6,155,000	306,663,513	+	9.0%					
AV	165,086,100	13,781,092	0	6,155,000	185,022,192	+	7.4%					

City o	City of Sherwood										
	Real	Personal	Mfd Str	Utility	Total	%	Change				
RMV	4,107,919,650	68,815,591	18,069,720	63,049,178	4,257,854,139	+	8.3%				
M5	3,801,802,210	68,475,338	17,990,250	63,049,178	3,951,316,976	+	8.7%				
AV	2,190,758,270	67,073,315	8,426,660	62,795,300	2,329,053,545	+	5.1%				

City c	City of Tigard											
	Real	Personal	Mfd Str	Utility	Total	%	Change					
RMV	13,115,791,630	304,183,619	747,590	192,441,398	13,613,164,237	+	6.4%					
M5	12,129,944,280	301,088,375	747,590	192,441,398	12,624,221,643	+	6.2%					
AV	7,159,599,600	294,394,734	50,890	192,137,300	7,646,182,524	+	3.6%					

City c	City of Tualatin											
	Real	Personal	Mfd Str	Utility	Total	%	Change					
RMV	6,900,079,840	279,402,963	9,472,190	215,583,588	7,404,538,581	+	5.8%					
M5	6,566,757,340	278,287,010	9,294,560	215,583,588	7,069,922,498	+	5.5%					
AV	4,114,675,470	276,120,425	5,243,470	215,210,200	4,611,249,565	+	5.0%					

City o	City of Wilsonville										
	Real	Personal	Mfd Str	Utility	Total	% Change					
RMV	662,414,000	54,233,652	89,270	6,027,200	722,764,122	2.9%					
M5	516,000,720	54,167,540	0	6,027,200	576,195,460	4.0%					
AV	306,243,830	53,708,478	0	6,027,200	365,979,508	+ 1.2%					

Tuala	Tualatin Valley Water											
	Real	Personal	Mfd Str	Utility	Total	%	Change					
RMV	47,697,167,690	1,513,866,111	95,346,880	903,914,523	50,210,295,204	+	7.7%					
M5	43,480,622,440	1,171,063,632	94,603,130	903,914,523	45,650,203,725	+	7.0%					
AV	25,265,621,440	1,160,484,319	37,758,560	901,479,300	27,365,343,619	+	4.2%					

Ralei	Raleigh Water								
	Real	Personal	Mfd Str	Utility	Total	% (Change		
RMV	1,195,570,200	11,513,190	0	9,383,500	1,216,466,890	+	6.3%		
M5	1,150,162,580	11,434,680	0	9,383,500	1,170,980,760	+	6.4%		
AV	614,612,150	11,058,085	0	9,383,500	635,053,735	+	3.6%		

Rivergrove Water							
	Real	Personal	Mfd Str	Utility	Total	% (Change
RMV	14,080,210	0	0	134,000	14,214,210	+	13.4%
M5	14,080,210	0	0	134,000	14,214,210	+	13.4%
AV	7,147,390	0	0	134,000	7,281,390	+	5.4%

West Slope Water								
	Real	Personal	Mfd Str	Utility	Total	% Change		
RMV	2,917,687,890	25,625,818	138,450	22,492,100	2,965,944,258	+ 7.1%		
M5	2,767,498,180	24,635,101	138,450	22,492,100	2,814,763,831	+ 7.3%		
AV	1,501,311,150	23,332,089	92,380	22,492,100	1,547,227,719	+ 3.7%		

Wols	Wolsborn Water							
	Real	Personal	Mfd Str	Utility	Total	% Change		
RMV	23,461,670	1,112	0	140,400	23,603,182	+ 13.6%		
M5	23,241,540	1,112	0	140,400	23,383,052	+ 12.9%		
AV	13,117,520	0	0	140,400	13,257,920	+ 2.3%		

Note: For all taxes on this report, "Taxes Imposed" are not the same as "Taxes to be Received" because they do not include "Additional Taxes" and "Penalties". Imposed Taxes are found on Line 28 of the Table 4a.

Washington County					
District	Levy Туре	Rate	Assd Values (for Rates)	Taxes Imposed	
Washington County	Permanent	2.2484	72,849,502,733	163,791,859.90	
Washington County - After 10/06/01	Bond	0.0675	74,162,791,862	5,006,133.20	
Washington County - After 01/01/13	Local Option	0.6900	74,371,914,305	50,686,782.35	
	Permanent Rate 163,791,859.5				
"Washington County" Total	Bond			5,006,133.20	
	Local Option	50,686,782.35			

Regional Services					
District	Levy Туре	Rate	Assd Values (for Rates)	Taxes Imposed	
Metro Service District	Permanent	0.0966	68,147,569,131	6,580,856.91	
Metro Service District - After 10/06/01	Bond	0.3774	69,385,941,991	26,182,704.63	
Metro Service District - After 01/01/13	Local Option	0.0960	69,595,064,434	6,593,889.27	
Port of Portland	Permanent	0.0701	72,849,502,733	5,106,152.73	
	Permanent Rate			11,687,009.64	
"Regional Services" Total	Bond	26,182,704.63			
	Local Option I	Levy		6,593,889.27	

Special Districts					
District	Levy Туре	Rate	Assd Values (for Rates)	Taxes Imposed	
Enhanced Sheriff Patrol	Permanent	0.6365	23,869,625,800	15,193,014.89	
	Local Option	0.6800	23,869,625,800	16,231,293.87	
Urban Road Maintenance	Permanent	0.2456	23,870,169,500	5,862,511.42	
North Bethany Service District	Permanent	1.2500	783,020,875	978,775.57	
Rainbow Lanes Special Road District	Permanent	0.4888	15,637,170	7,643.46	
Tualatin Soil & Water District *	Permanent	0.0900	72,702,198,305	0.00	
	Billing Rate	0.0825	72,702,198,305	6,001,173.49	
West Multnomah Soil & Water District	Permanent	0.0750	147,304,428	11,047.88	
Tualatin Hills Park & Recreation	Permanent	1.3073	29,046,412,499	37,970,772.20	
Tualatin Hills Park & Rec - After 10/06/01	Bond	0.2905	29,423,501,223	8,547,527.68	
Tigard/Tualatin Aquatic District	Permanent	0.0900	12,437,439,833	1,120,175.22	

* Tualatin Soil & Water District did not Levy the full, maximum Permanent Rate allowed.

Special Districts (Continued)					
District	Levy Type	Rate	Assd Values (for Rates)	Taxes Imposed	
Banks RFPD	Permanent	1.0831	602,257,580	652,308.39	
Banks RFPD - After 10/06/01	Local Option	0.9700	609,038,666	590,766.86	
	Bond	0.4493	609,038,666	273,640.85	
Cornelius RFPD	Permanent	0.6164	206,644,346	127,375.59	
	Local Option	0.4718	206,644,346	97,495.80	
Forest Grove RFPD	Permanent	1.2766	524,114,550	669,084.72	
Gaston RFPD	Permanent	1.0921	315,399,357	344,424.16	
	Local Option	0.6700	315,399,357	209,815.67	
Tualatin Valley Fire & Rescue	Permanent	1.5252	53,642,486,926	81,765,199.13	
Tualatin Valley Fire & Rescue - After 10/06/01	Bond	0.1411	54,263,108,441	7,656,676.96	
Tualatin Valley Fire & Rescue - After 01/01/13	Local Option	0.4500	54,472,141,184	24,114,843.89	
	Permanent Ra	ate		150,703,506.12	
"Special Districts" Total	Bond	Bond			
	Local Option	Levy		41,244,216.09	

Cities				
District	Levy Туре	Rate	Assd Values (for Rates)	Taxes Imposed
City of Banks	Permanent	1.9700	148,268,909	292,098.76
City of Banks - After 10/06/01	Local Option	2.3500	155,049,995	364,367.58
City of Beaverton **	Permanent	4.6180	11,075,447,182	0.00
	Billing Rate	4.2260	11,075,447,182	46,805,369.45
City of Beaverton - After 01/01/13	Bond	0.1906	11,452,535,906	2,182,854.66
City of Cornelius	Permanent	3.9836	850,348,396	3,387,507.26
City of Cornelius - After 01/01/13	Local Option	0.4870	861,128,597	419,369.61
City of Durham	Permanent	0.4927	233,021,947	114,809.85
City of Forest Grove	Permanent	3.9554	1,906,628,069	7,541,565.27
City of Forest Grove - After 10/06/01	Local Option	1.6000	1,953,317,784	3,125,308.89
City of Gaston	Permanent	6.6146	39,234,647	259,379.58

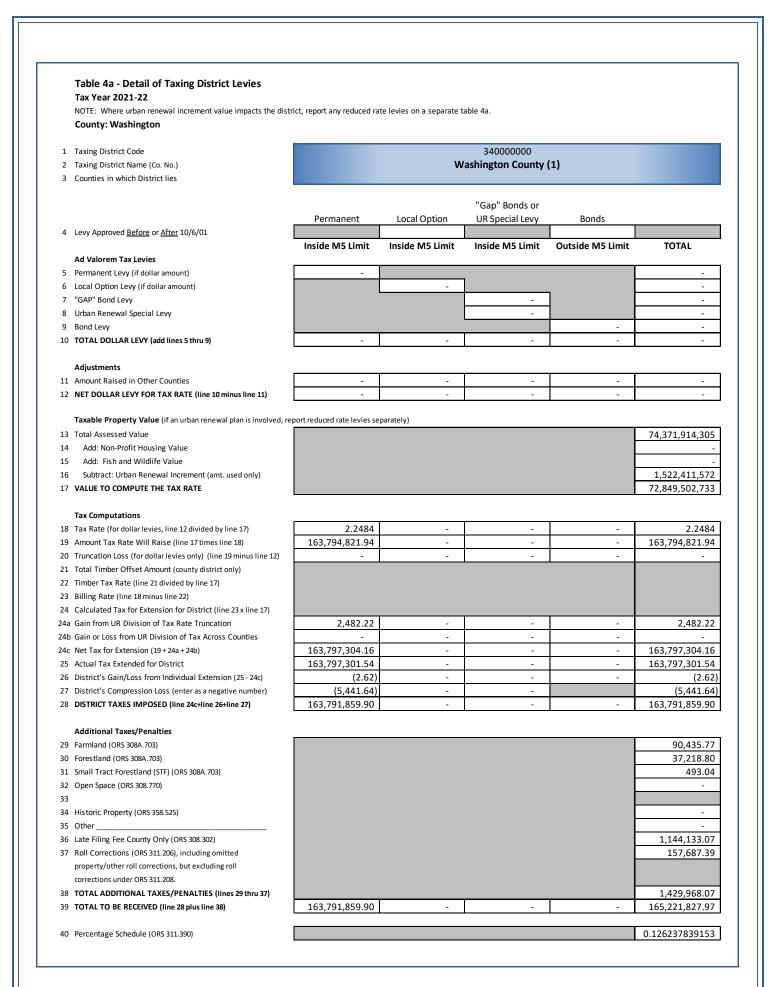
** The City of Beaverton did not Levy the full, maximum Permanent Rate allowed.

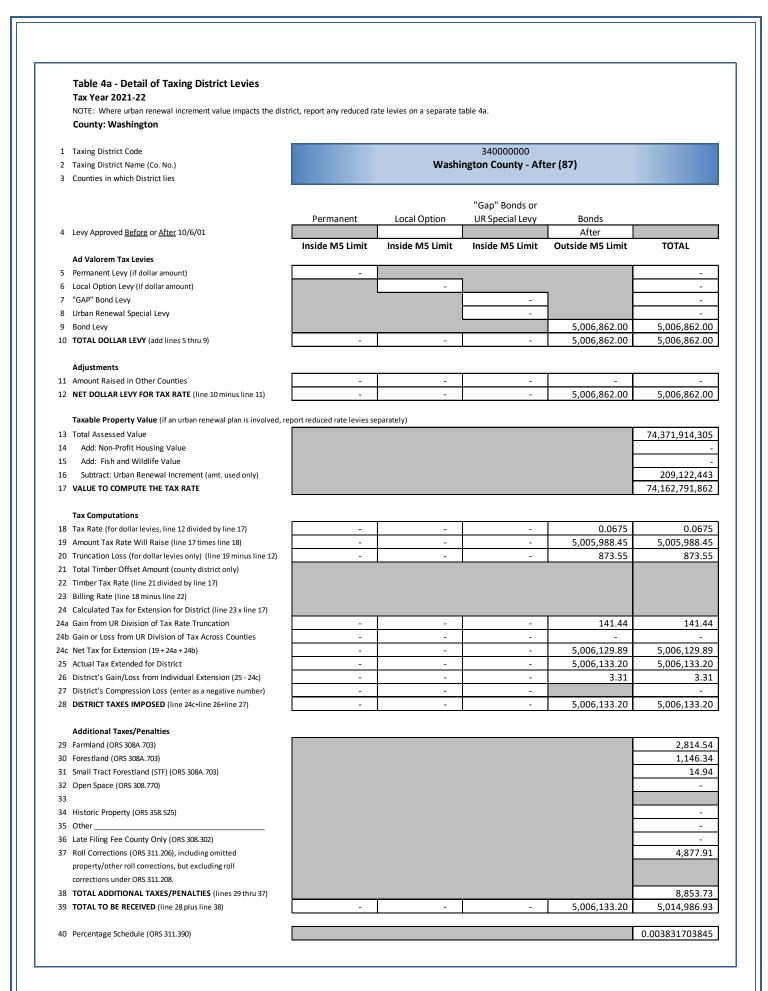
Cities (Continued)				
District	Levy Type	Rate	Assd Values (for Rates)	Taxes Imposed
City of Hillsboro	Permanent	3.6665	14,450,788,655	52,984,822.21
City of Hillsboro - After 10/06/01	Local Option	1.7200	15,079,066,267	25,935,434.41
City of King City	Permanent	1.5261	513,542,247	783,716.71
	Local Option	0.6300	513,542,247	323,531.65
City of King City - Phase In 2017	Permanent	1.5261	73,415,895	112,032.64
	Local Option	0.6300	73,415,895	46,251.99
City of Lake Oswego	Permanent	4.9703	12,059,419	56,155.90
City of Lake Oswego - After 10/06/01	Bond	0.2272	12,059,419	2,622.95
City of North Plains	Permanent	2.1712	334,152,909	725,530.82
City of Portland	Permanent	4.5770	185,022,192	762,682.30
	Gap Bond	3.0089	185,022,192	501,386.59
City of Portland - Before Bond	Bond	0.0286	185,022,192	5,004.69
City of Portland - After 10/06/01	Bond	0.3534	185,022,192	62,222.91
City of Portland - After 01/01/13	Local Option	1.2026	185,022,192	190,480.95
City of Sherwood	Permanent	3.2975	2,119,931,102	6,990,654.24
City of Tigard	Permanent	2.5131	7,495,883,963	18,838,664.13
City of Tigard - After 10/06/01	Local Option	0.2900	7,646,182,524	2,217,393.55
	Bond	0.3429	7,646,182,524	2,621,876.27
City of Tualatin	Permanent	2.2665	4,611,249,565	10,451,396.94
	Bond	0.5980	4,611,249,565	2,757,527.80
City of Wilsonville	Permanent	2.5206	340,940,136	765,592.61
	Permanent Ra	ite		150,871,978.67
"Cities" Total	Bond			8,133,495.87
	Local Option I	Levy		32,622,138.63

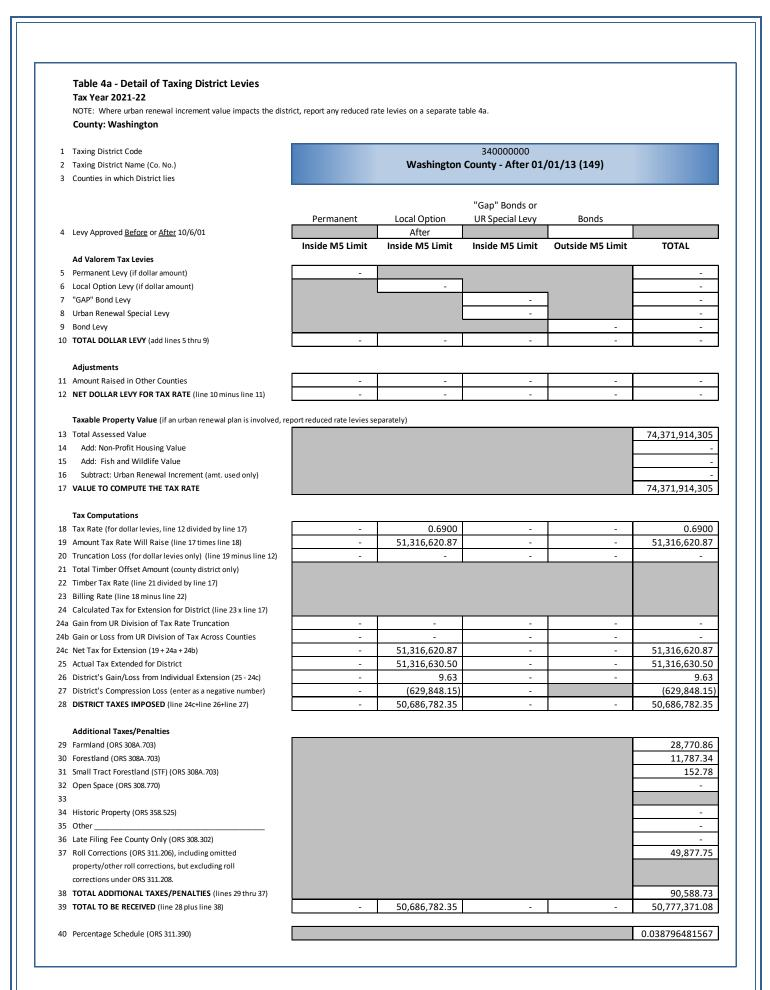
Education				
District	Levy Type	Rate	Assd Values (for Rates)	Taxes Imposed
Portland Community College	Permanent	0.2828	72,849,502,733	20,495,689.34
Portland Community College - After 10/06/01	Bond	0.3803	74,162,791,862	28,200,669.07
Clackamas ESD	Permanent	0.3687	210,821,685	70,680.27
Multnomah ESD	Permanent	0.4576	400,764,704	179,654.02
Northwest Regional ESD	Permanent	0.1538	72,073,474,885	11,032,239.11
Willamette ESD	Permanent	0.2967	164,441,459	48,680.44
Banks School District	Permanent	5.0152	710,265,939	3,542,126.14
Banks School District - After 10/06/01	Bond	1.8386	717,047,025	1,318,363.25
Beaverton School District	Permanent	4.6930	34,051,944,263	159,588,680.26
	Bond	0.1262	34,051,944,263	4,297,597.49
Beaverton School District - After 10/06/01	Local Option	1.2500	34,429,032,987	38,238,961.85
	Bond	1.9607	34,429,032,987	67,505,003.90
Forest Grove School District	Permanent	4.9142	3,053,325,380	14,936,022.89
Forest Grove School District - After 10/06/01	Bond	2.1725	3,110,416,969	6,757,381.79
Gaston School District	Permanent	5.0494	236,613,366	1,187,852.99
	Bond	1.9439	236,613,366	459,952.74
Hillsboro School District	Permanent	4.9749	17,861,265,099	87,985,889.61
Hillsboro School District (Bond)	Bond	0.7893	18,554,022,551	14,644,688.92
Hillsboro School District (Bond) - After 10/06/01	Bond	1.3428	18,571,264,111	24,937,496.21
Lake Oswego School District	Permanent	4.4707	81,999,656	362,250.77
	Bond	0.9129	81,999,656	74,164.10
Lake Oswego School District - After 10/06/01	Bond	1.0878	81,999,656	88,610.65
Lake Oswego School District - After 01/01/13	Local Option	1.6400	81,999,656	98,884.09
Newberg School District	Permanent	4.6616	164,441,459	764,841.36
Newberg School District - After 10/06/01	Bond	1.5337	164,441,459	252,203.86
Portland School District	Permanent	4.7743	400,764,704	1,871,411.03
Portland School District - Perm Excluded	Permanent	0.5038	400,764,704	197,858.38
Portland School District - After 10/06/01	Bond	2.3335	400,764,704	926,038.52
Portland School District - After 01/01/13	Local Option	1.9900	400,764,704	713,162.58
Scappoose School District	Permanent	4.9725	8,131,296	40,198.76
Scappoose School District - After	Bond	1.4278	8,131,296	11,609.86

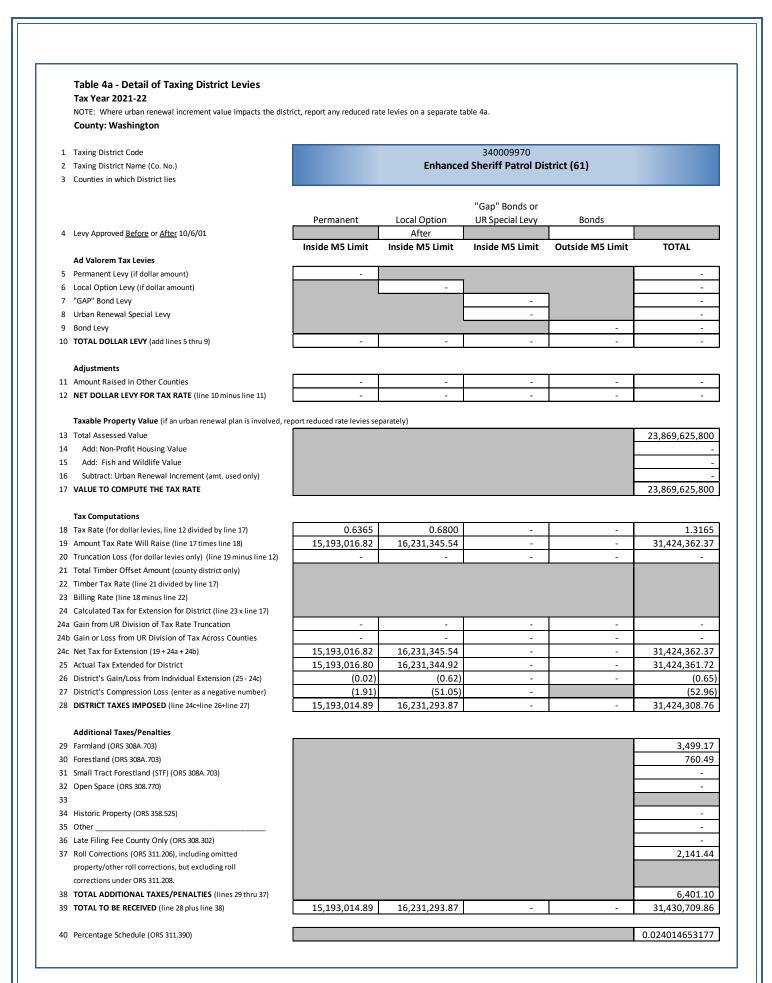
Education (Continued)					
District	Levy Type	Rate	Assd Values (for Rates)	Taxes Imposed	
Sherwood School District	Permanent	4.8123	3,734,832,431	17,871,300.06	
Sherwood School District - After 10/06/01	Bond	3.7189	3,764,104,148	13,998,361.26	
Tigard-Tualatin School District	Permanent	4.9892	12,437,439,833	61,553,450.15	
Tigard-Tualatin School District - After 10/06/01	Local Option	1.0000	12,587,738,394	10,560,888.70	
	Bond	1.7949	12,587,738,394	22,593,731.77	
Vernonia School District	Permanent	5.0121	7,737,990	38,577.26	
	Bond	1.5601	7,737,990	12,072.05	
West Linn-Wilsonville School District	Permanent	4.8684	100,741,317	415,440.36	
West Linn-Wilsonville SD - After 10/06/01	Local Option	1.5000	100,741,317	120,966.51	
	Bond	2.6782	100,741,317	269,805.43	
	Permanent Ra	ite		382,182,843.20	
"Education" Total	Bond			186,347,750.87	
	Local Option	Levy		49,732,863.73	

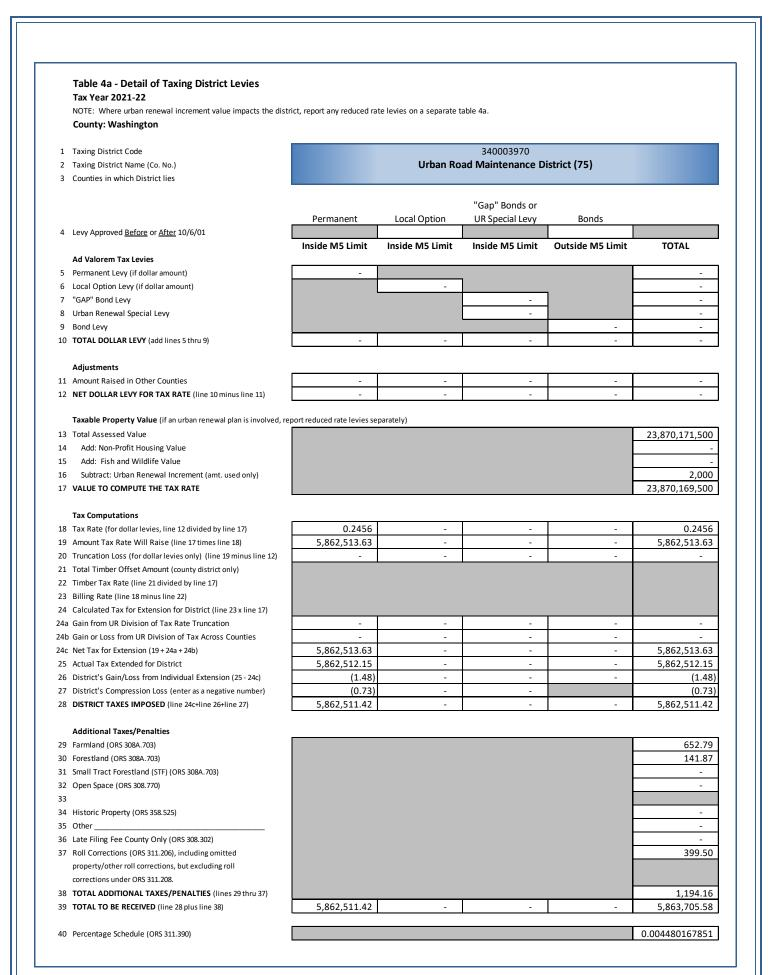
Grand Totals	Permanent Rate	859,237,197.53
	Bond	242,147,930.06
	Local Option Levy	180,879,890.07



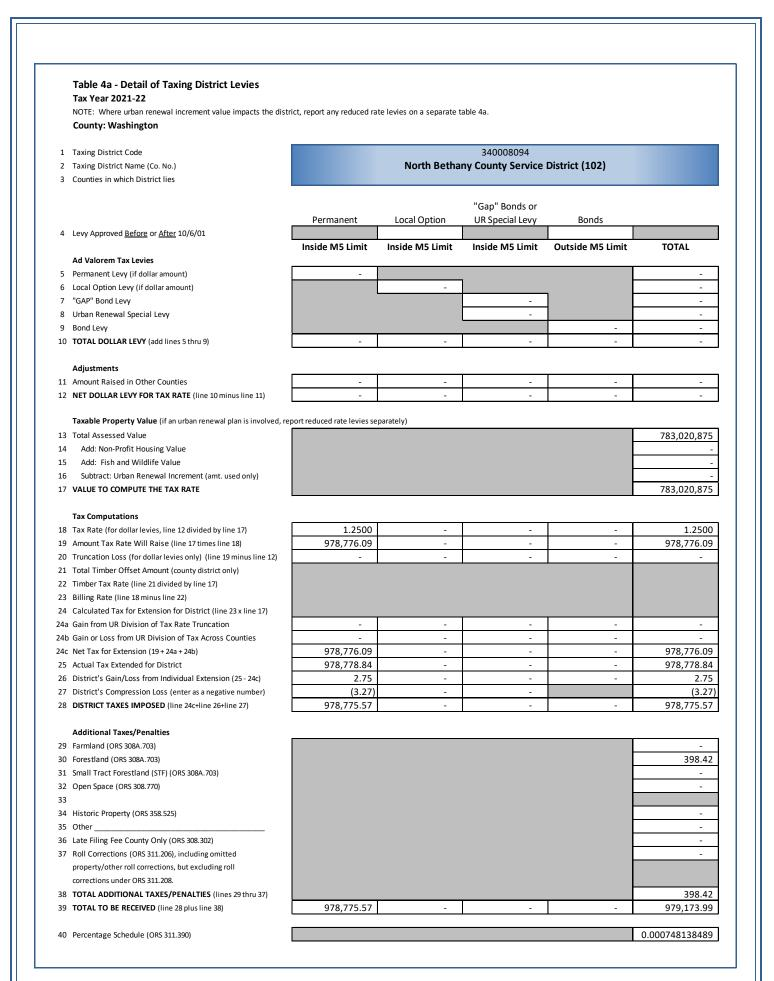


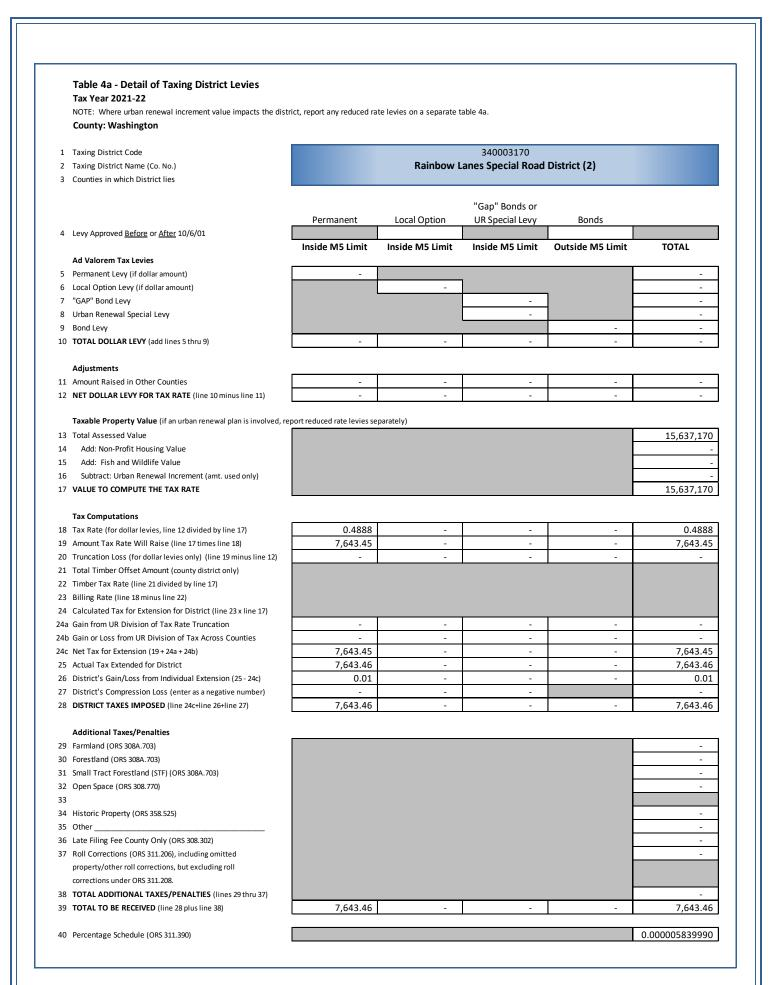




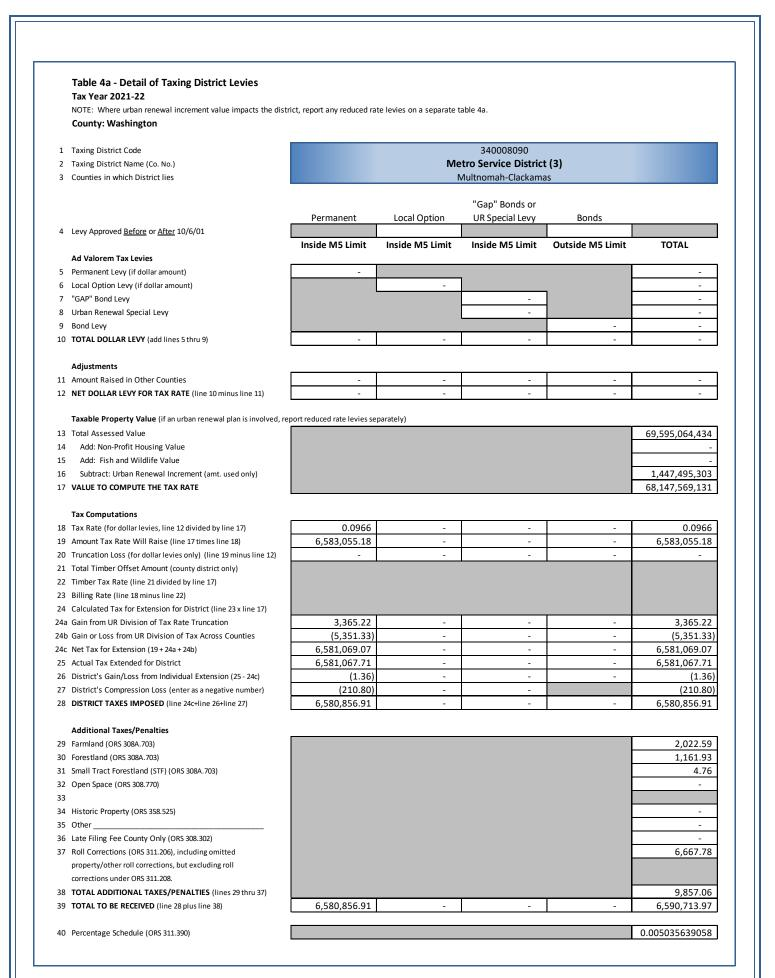


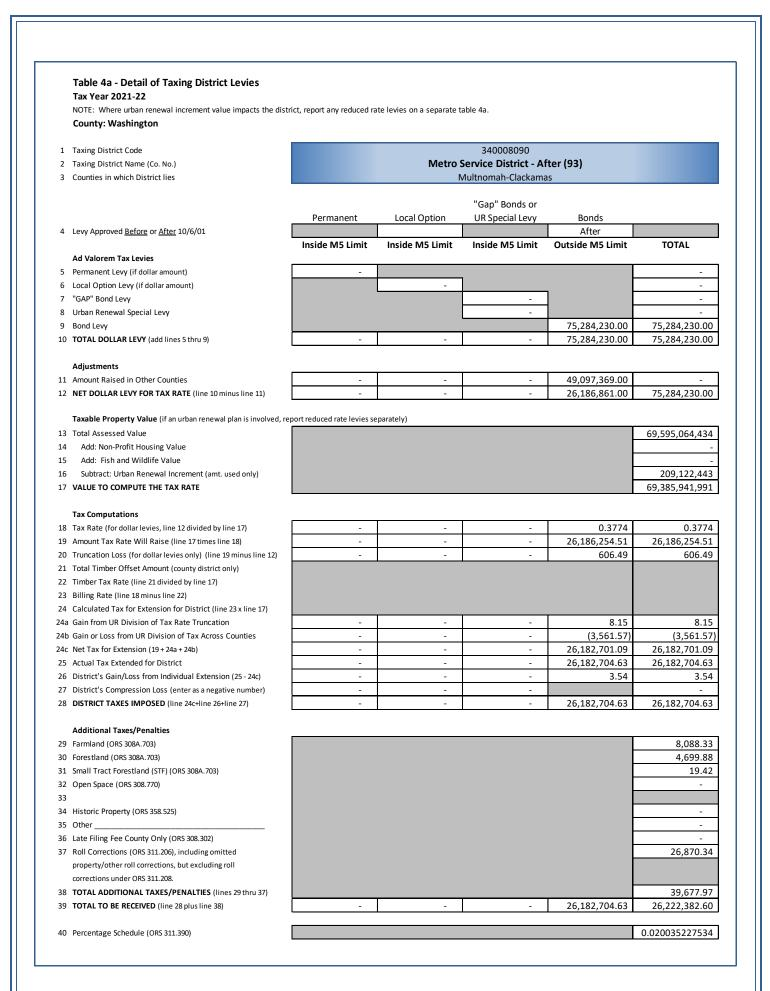
Page 34

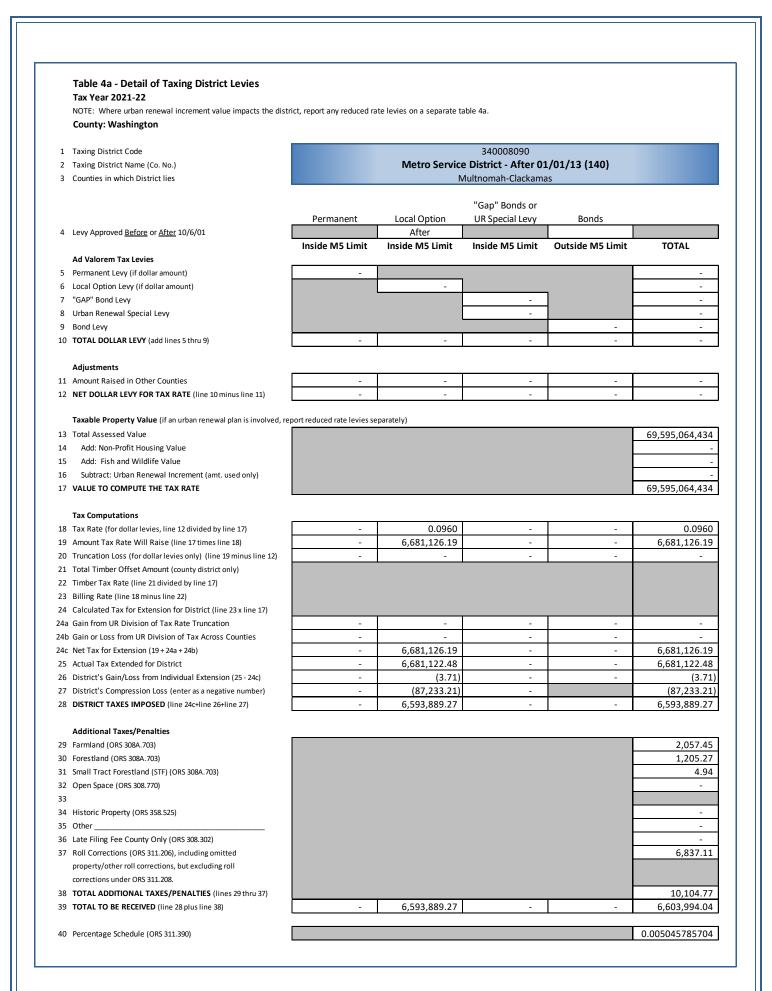


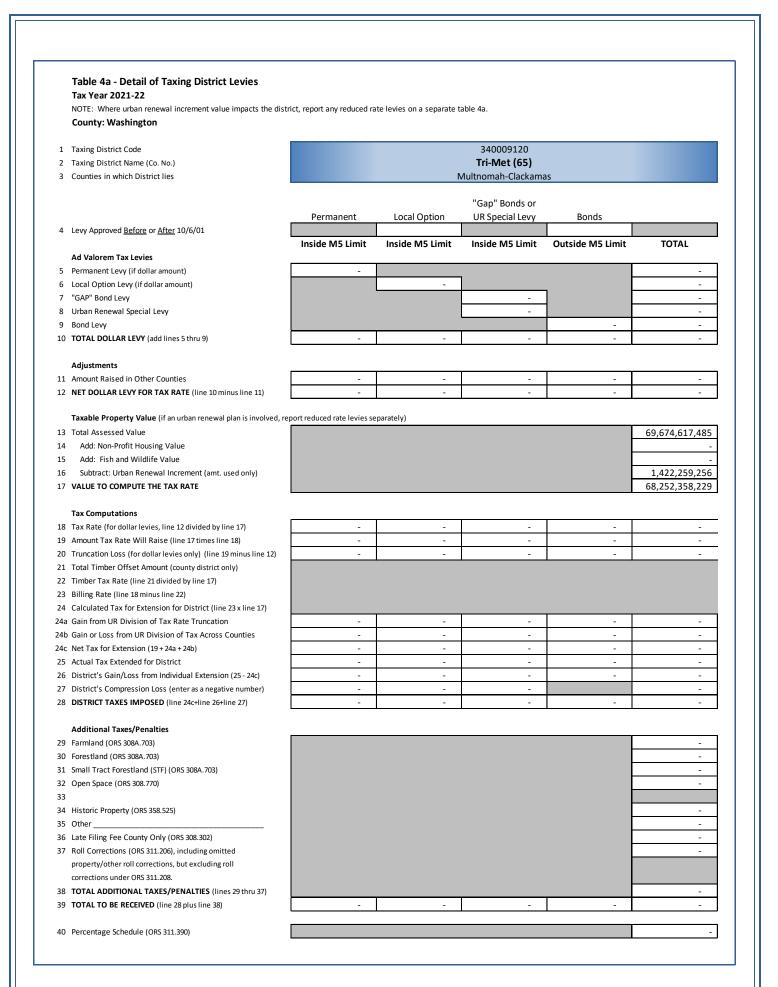


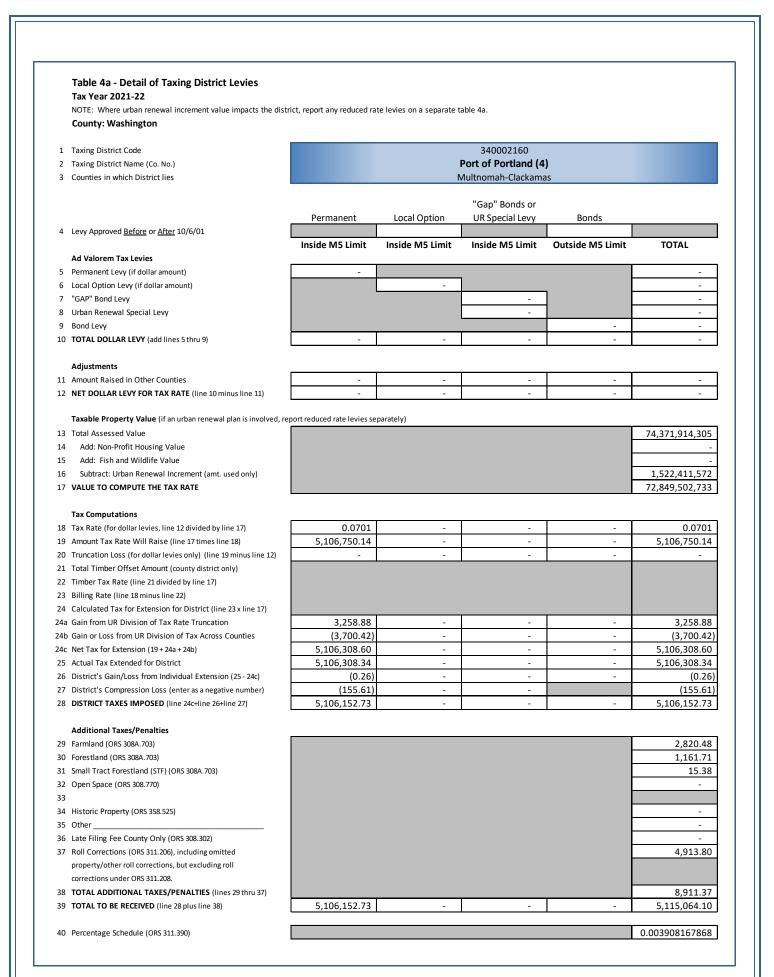
Page 36

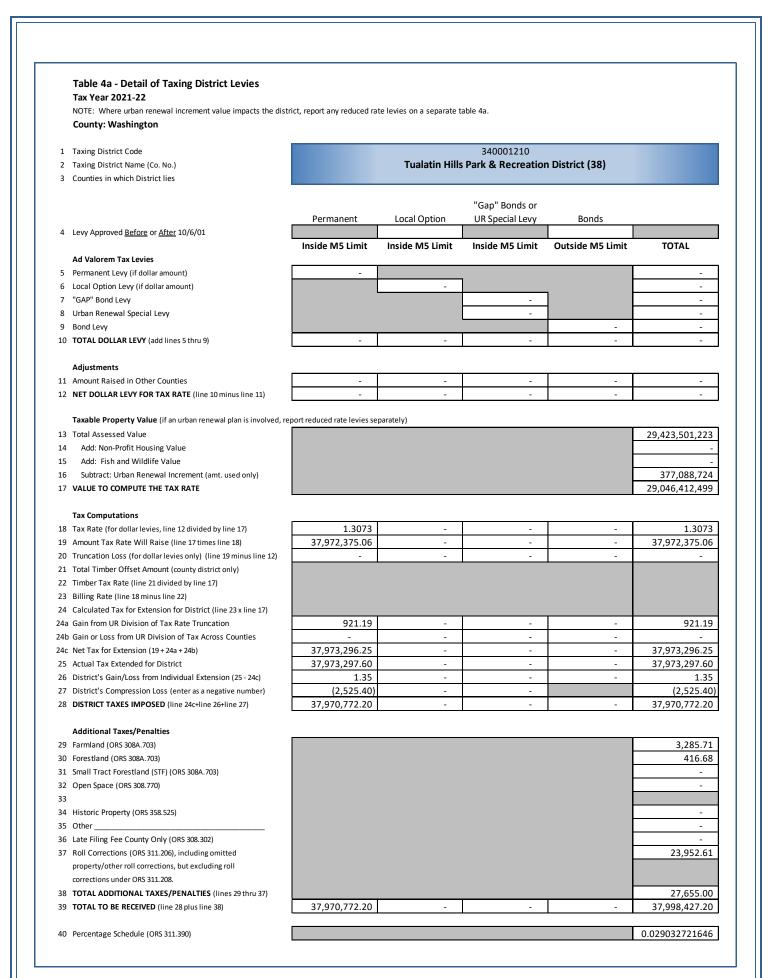


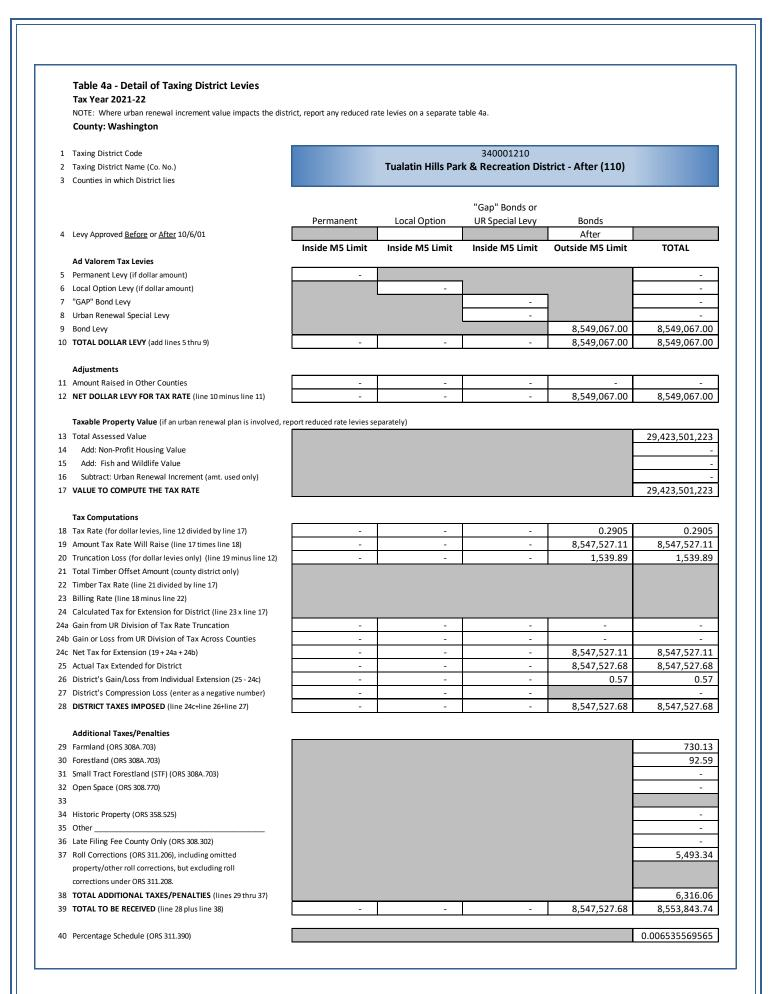


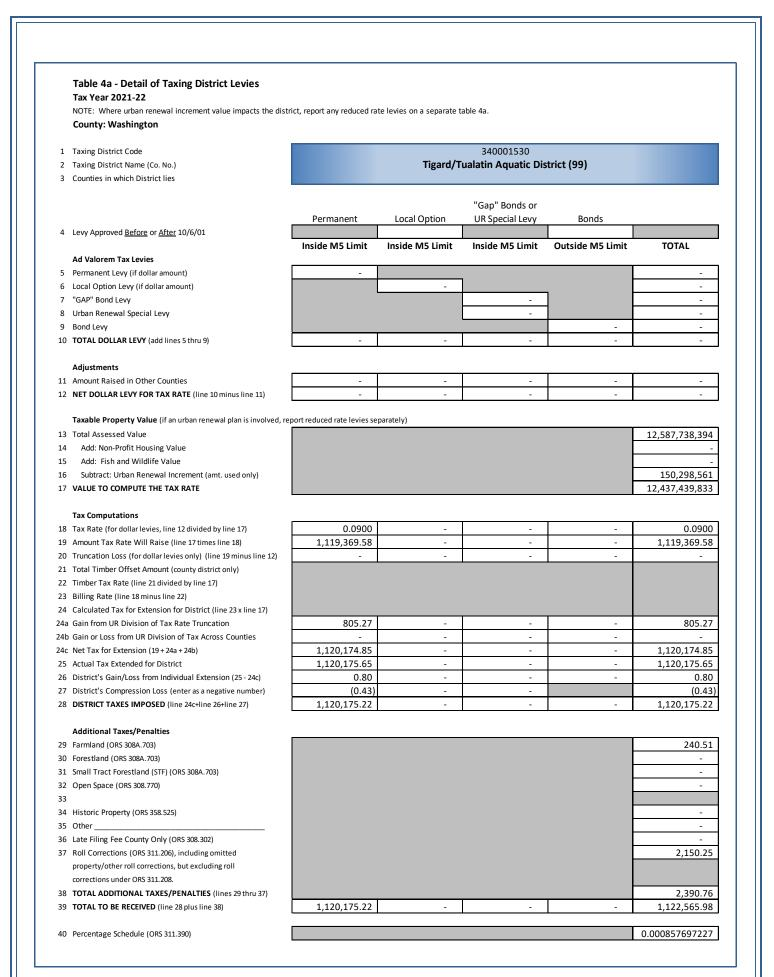


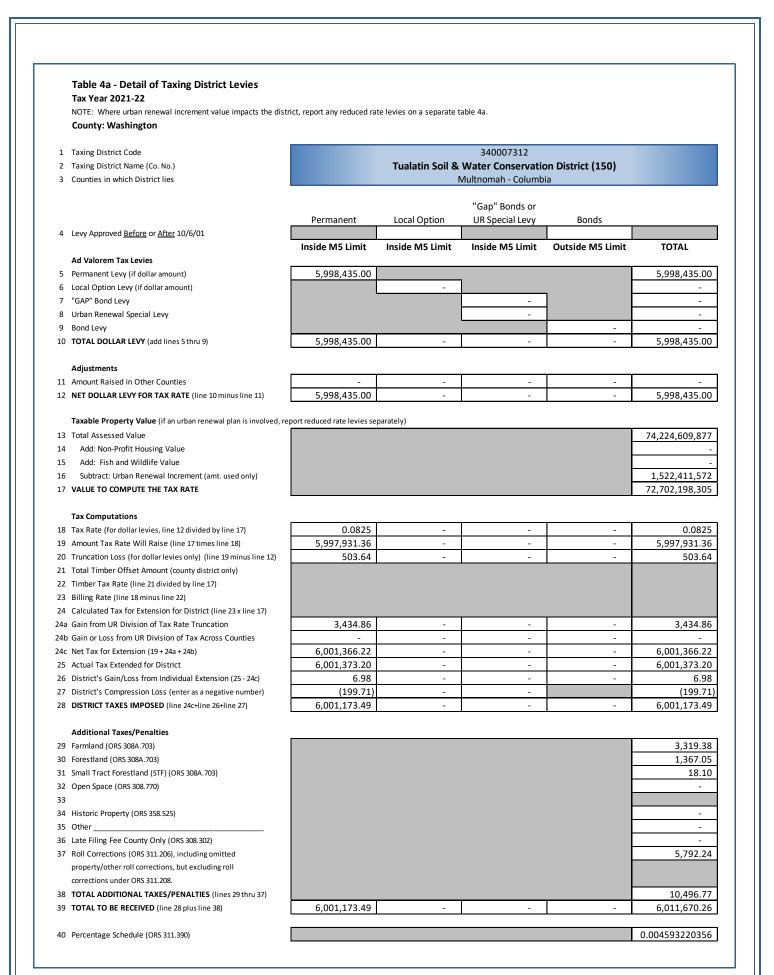


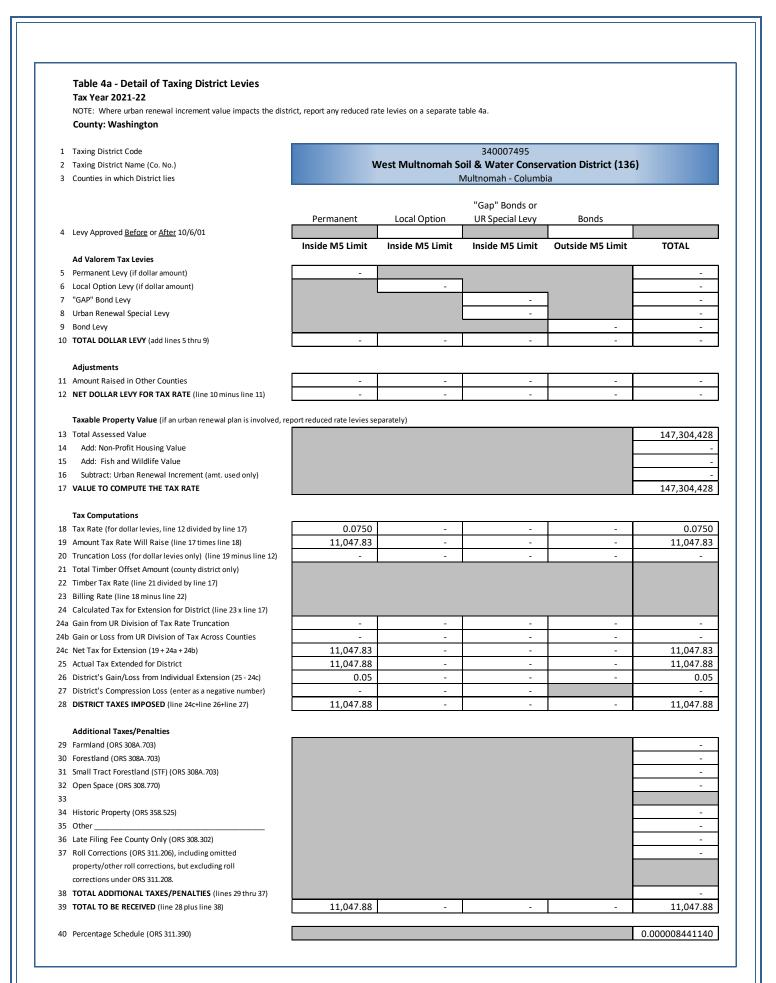


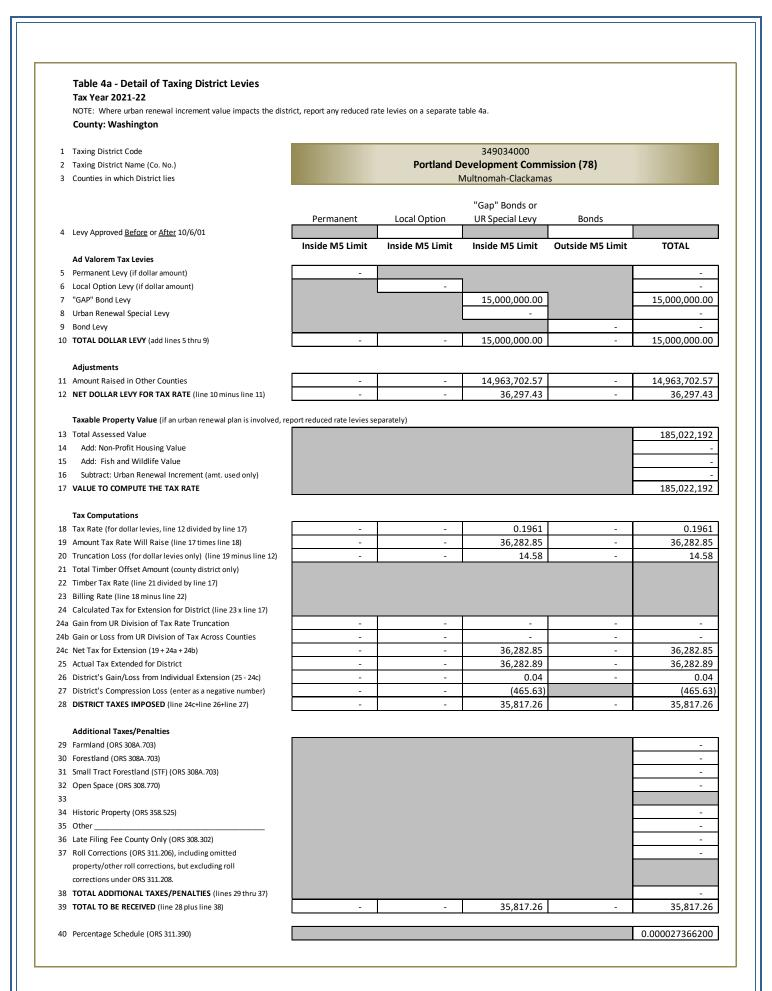


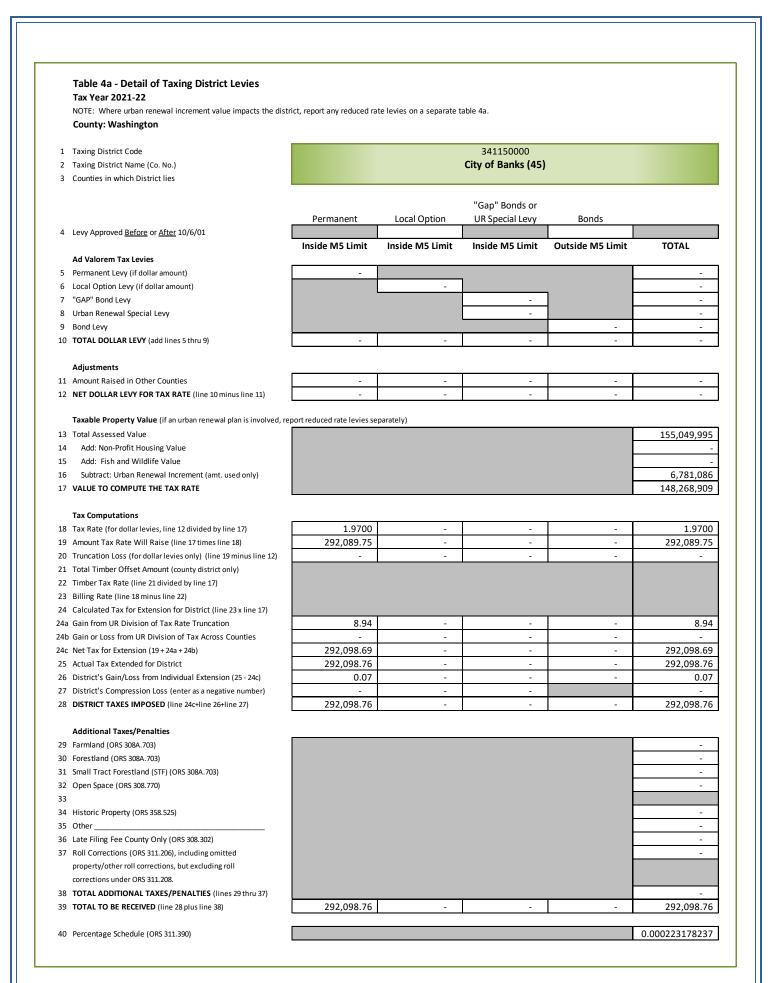


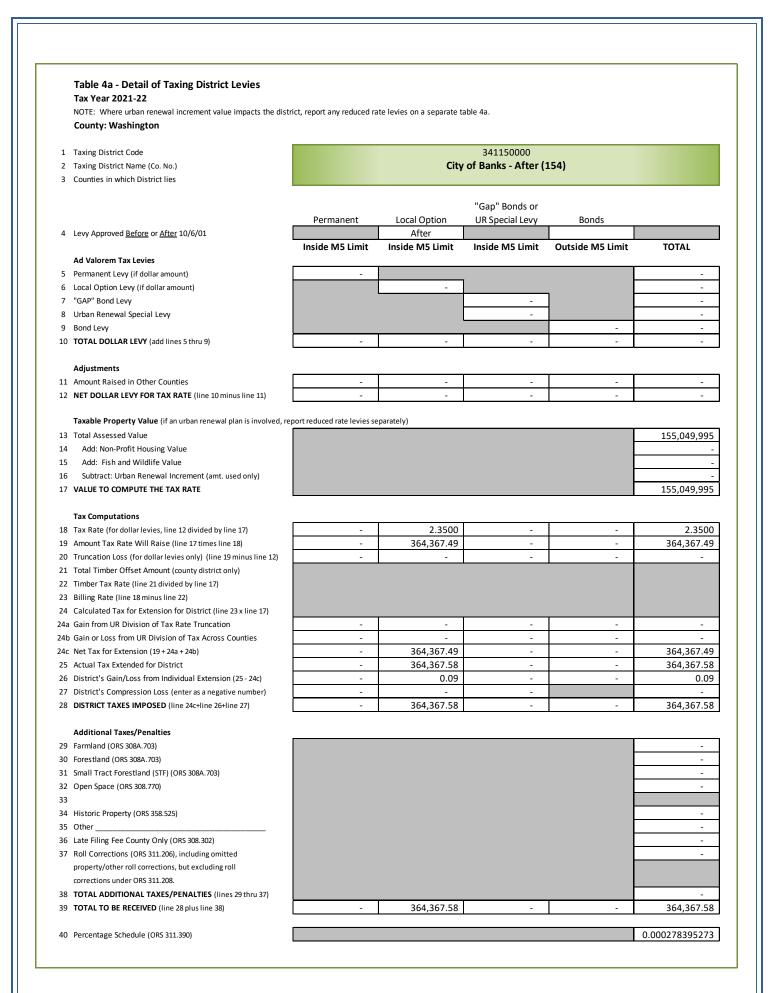


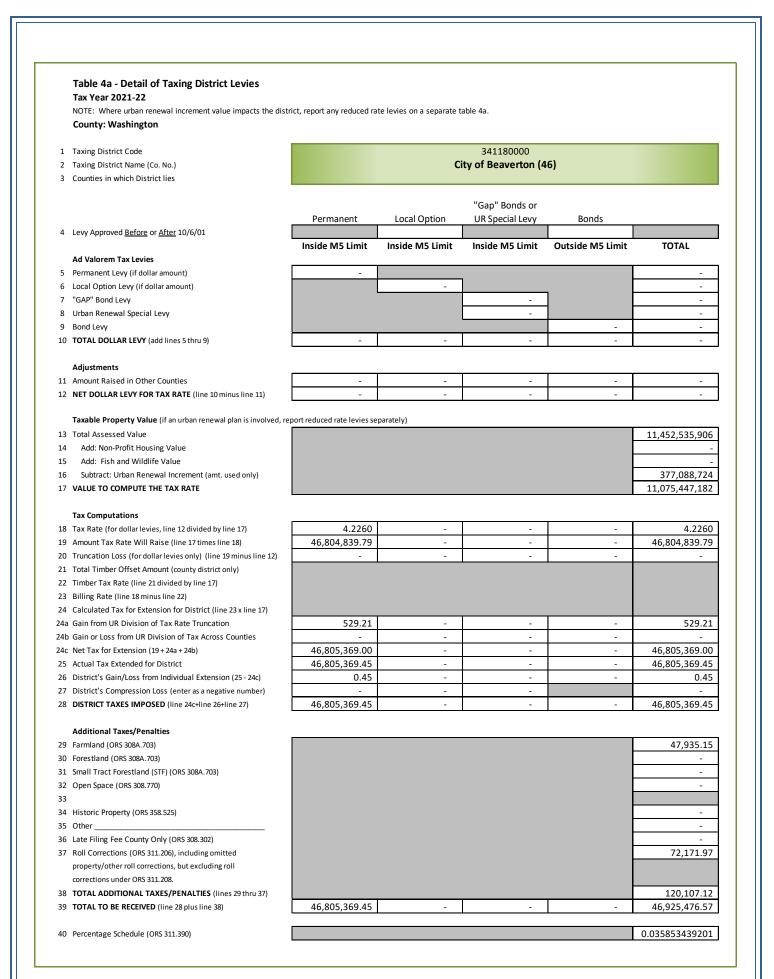


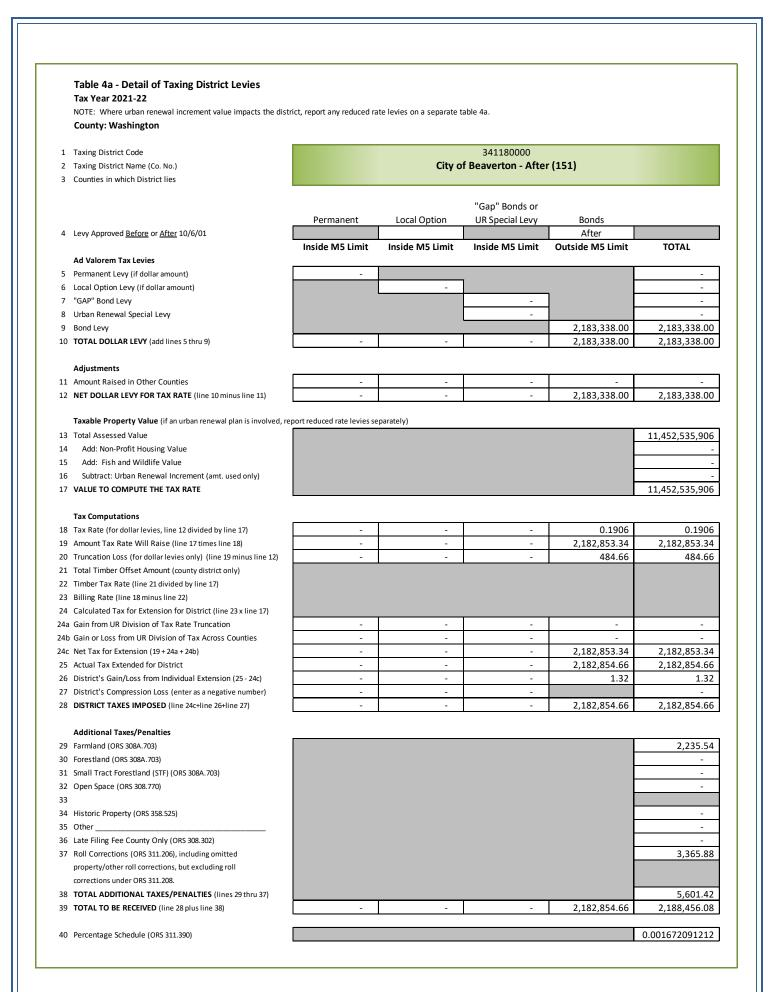


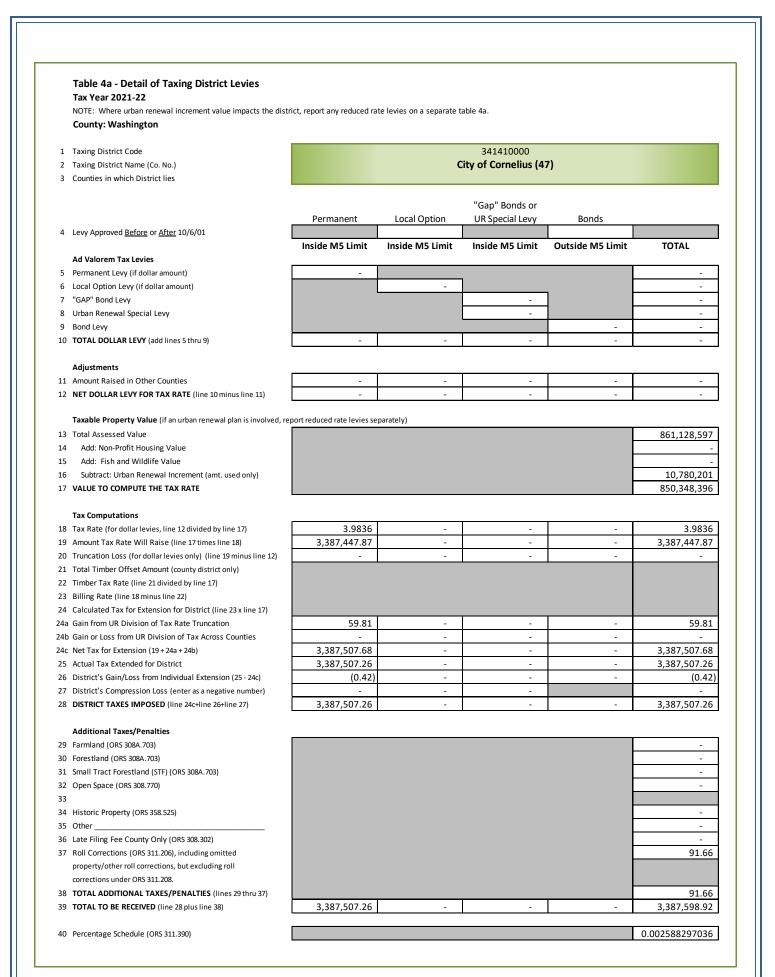


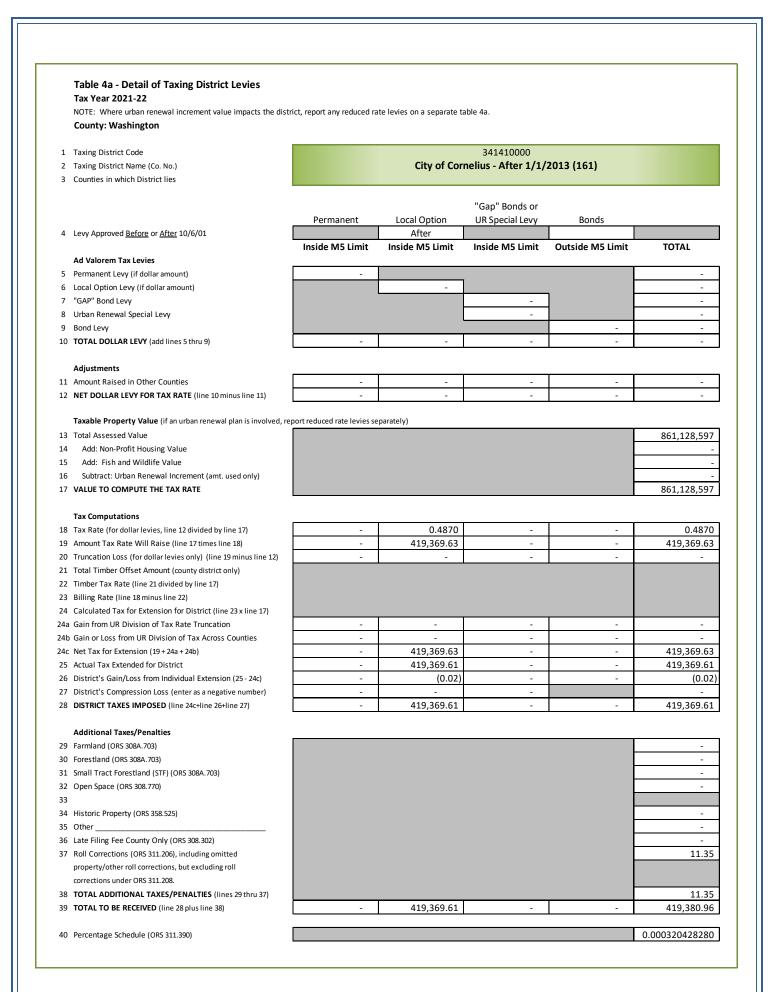


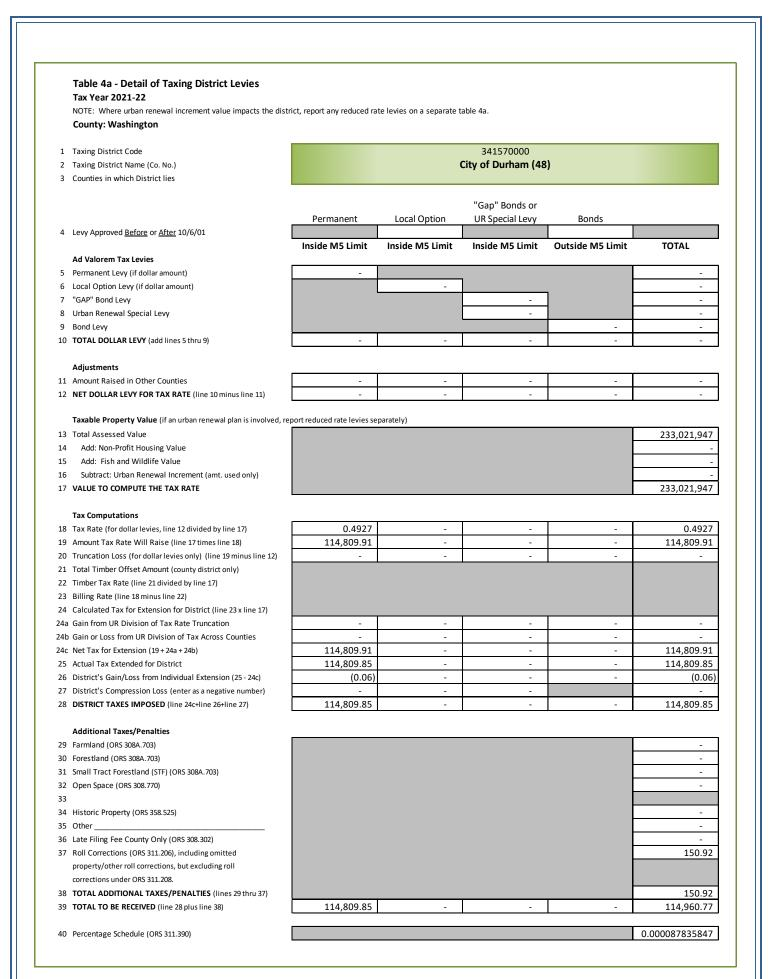


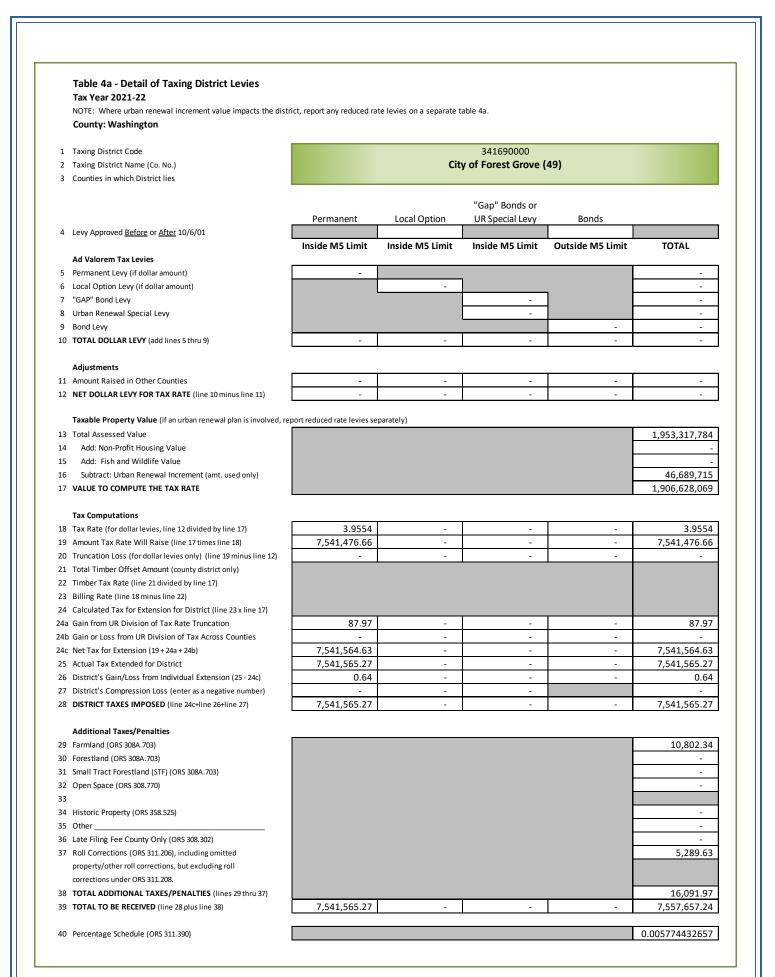


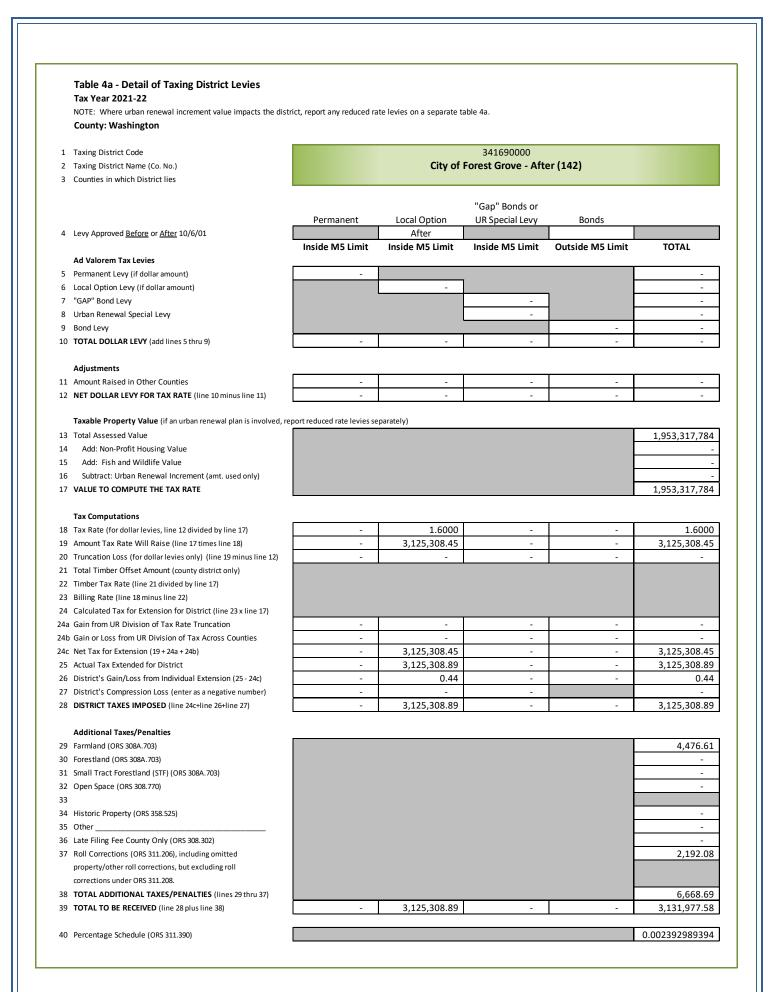


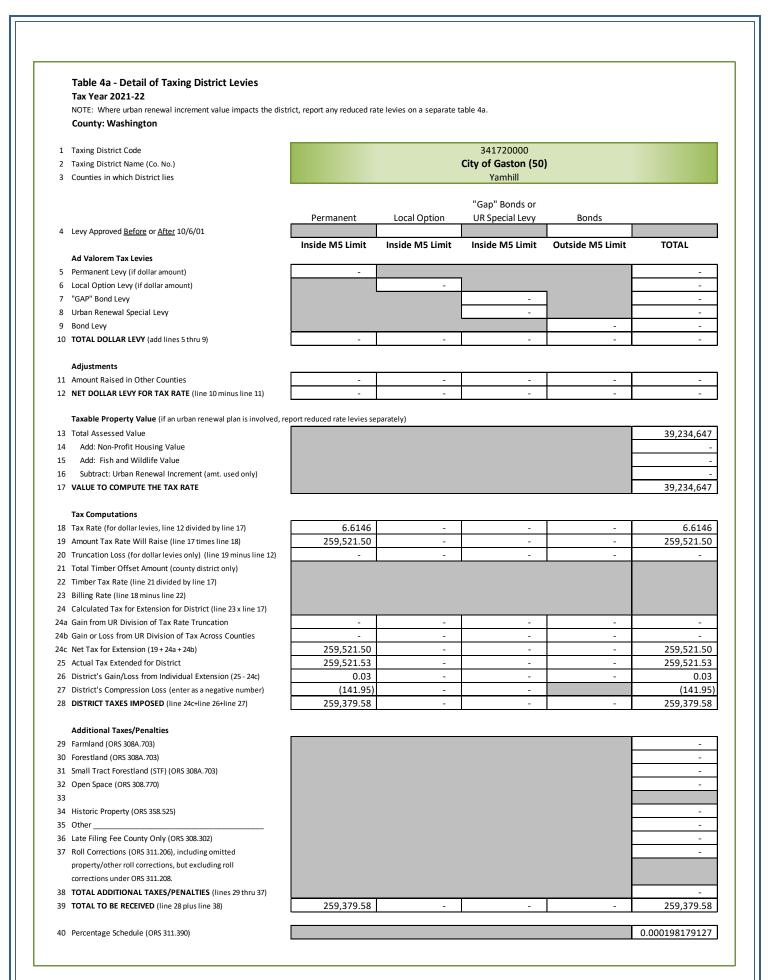


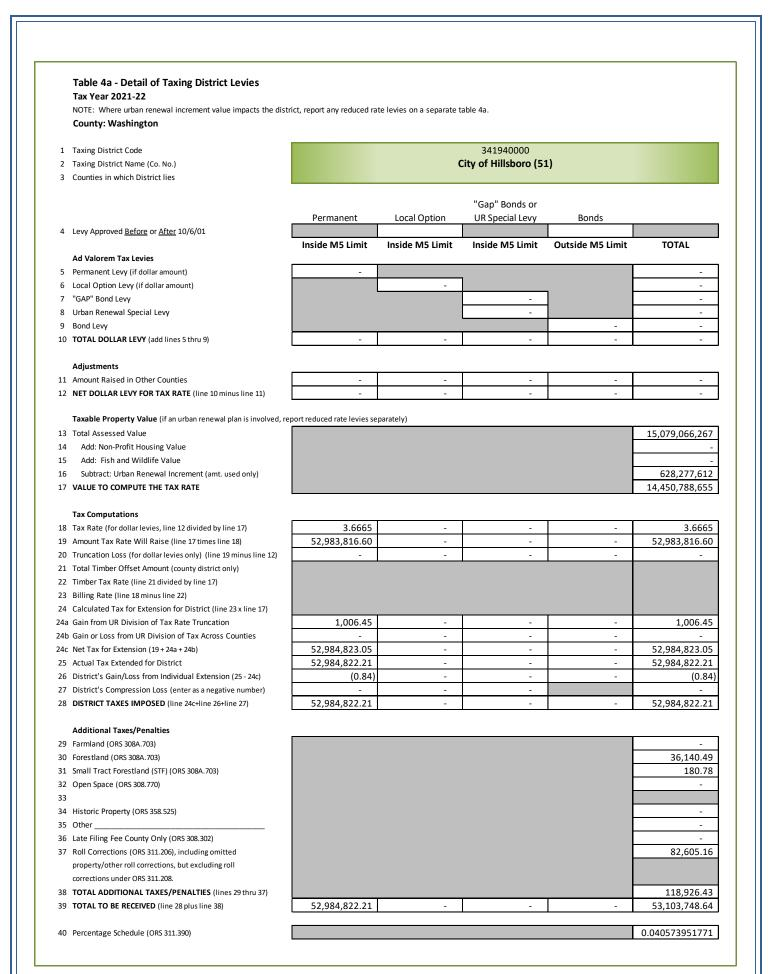


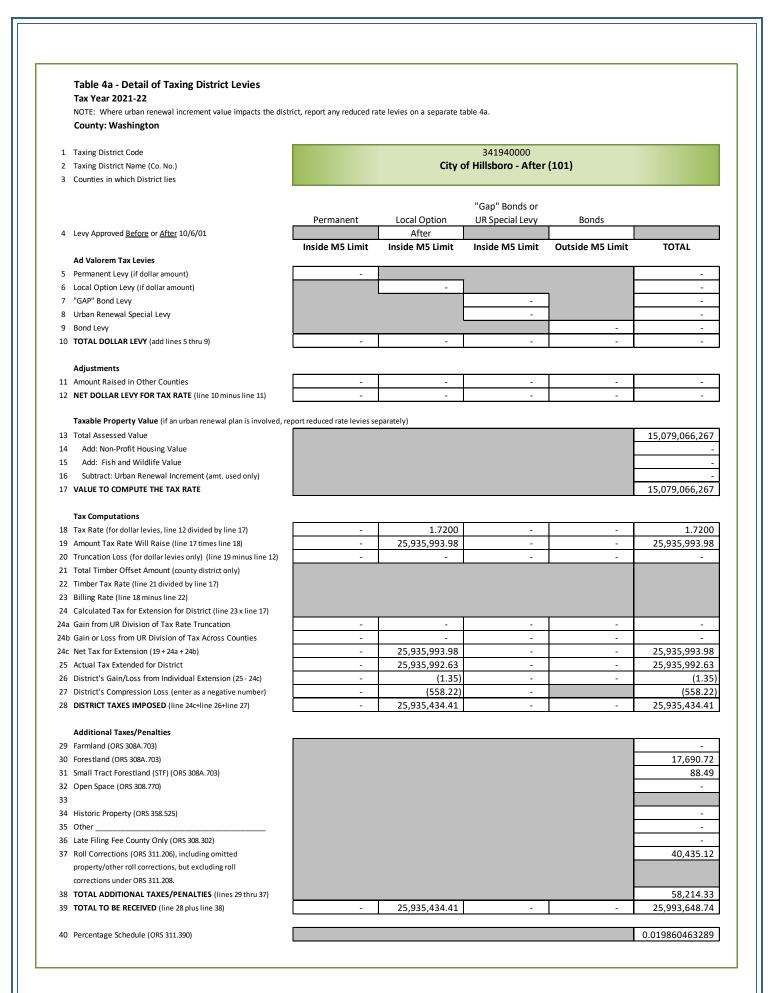


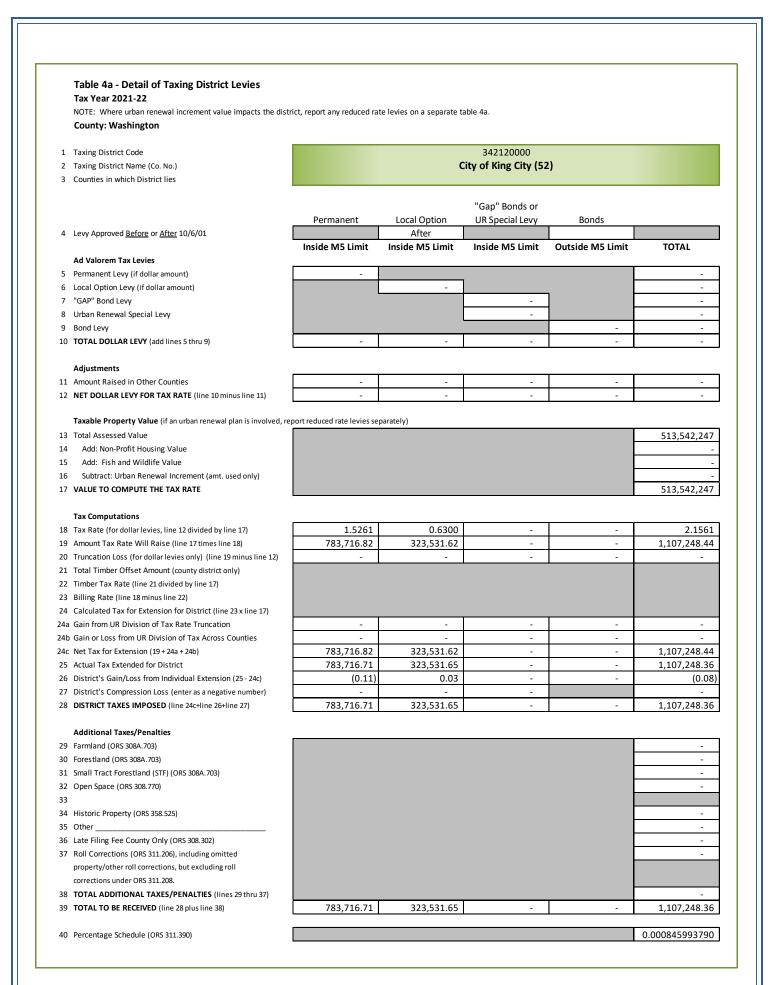


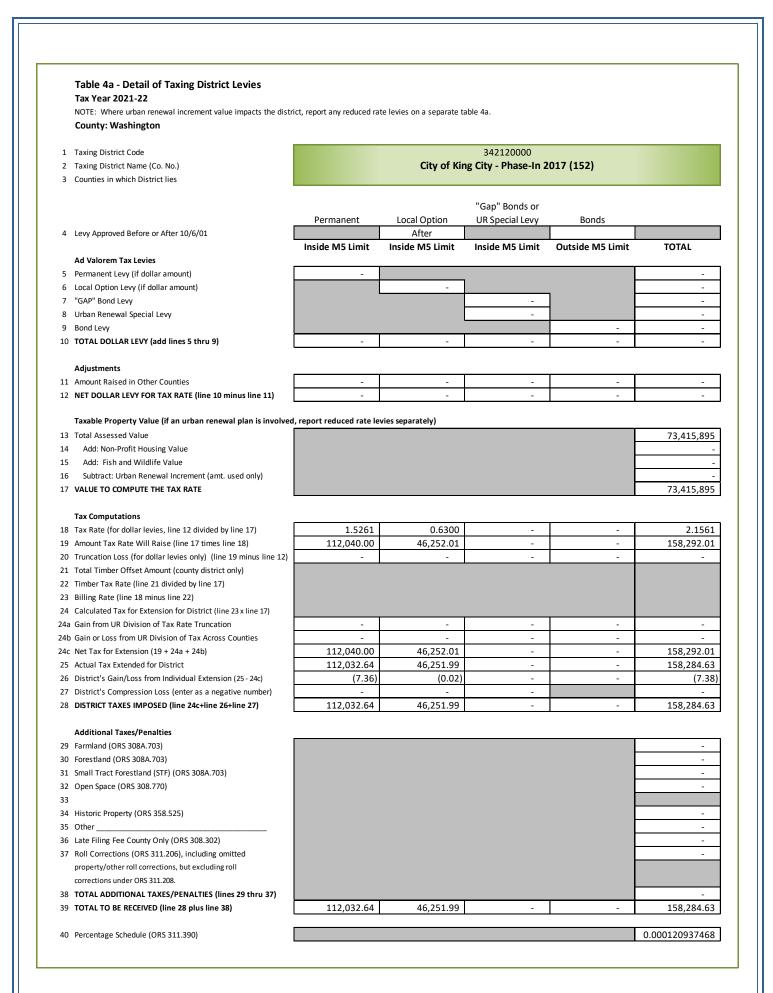


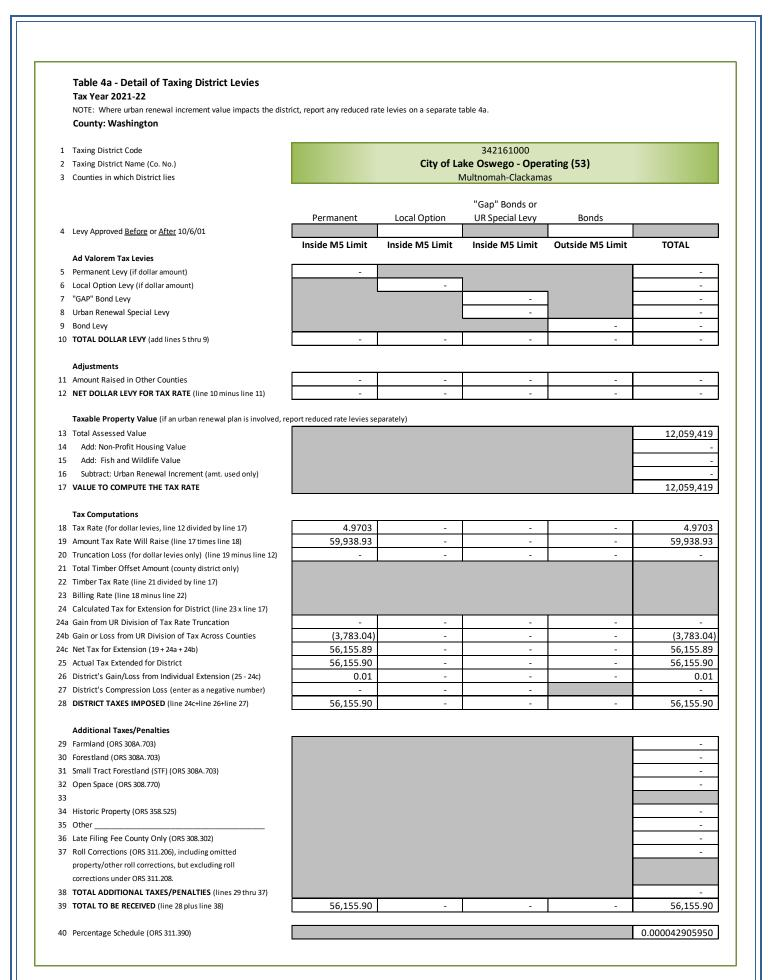


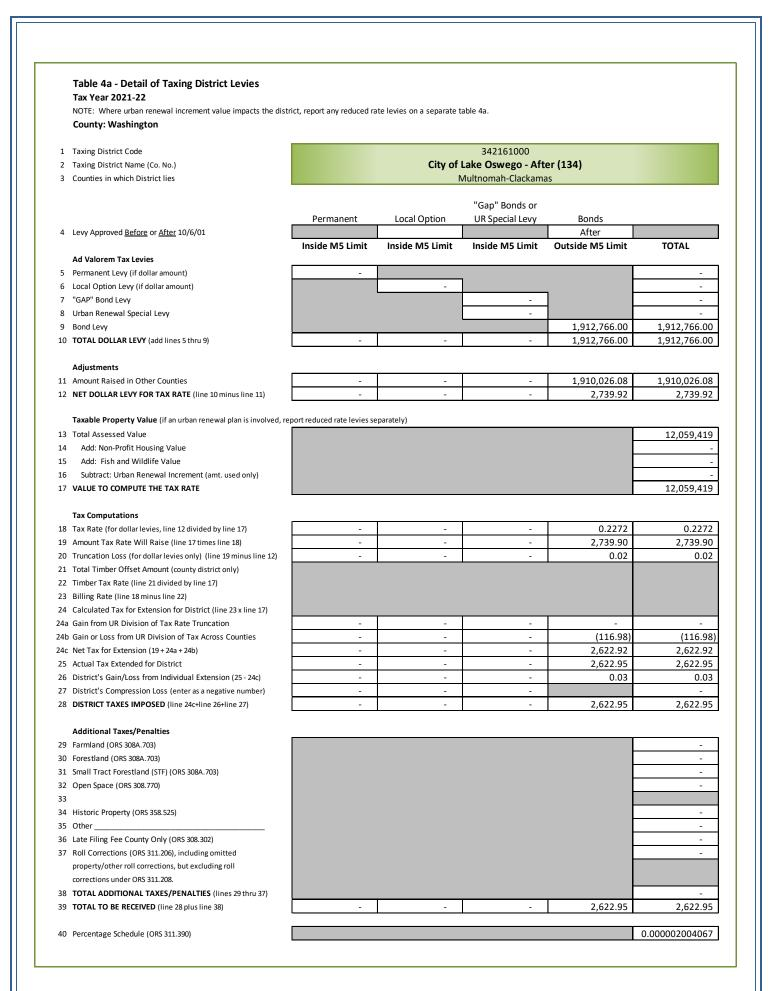


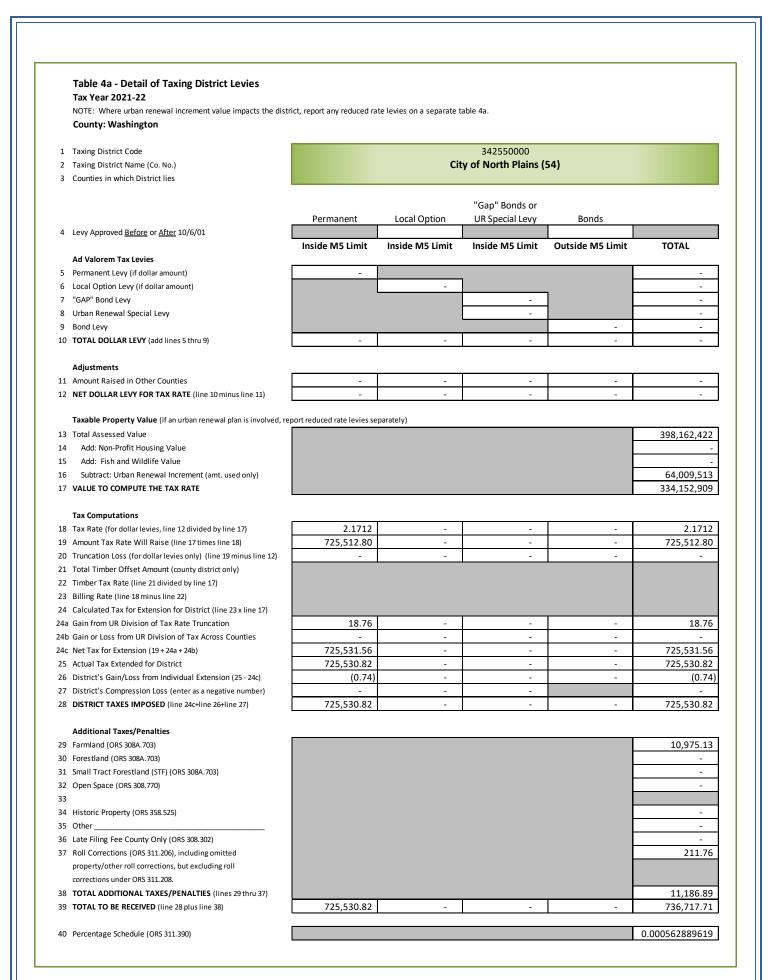


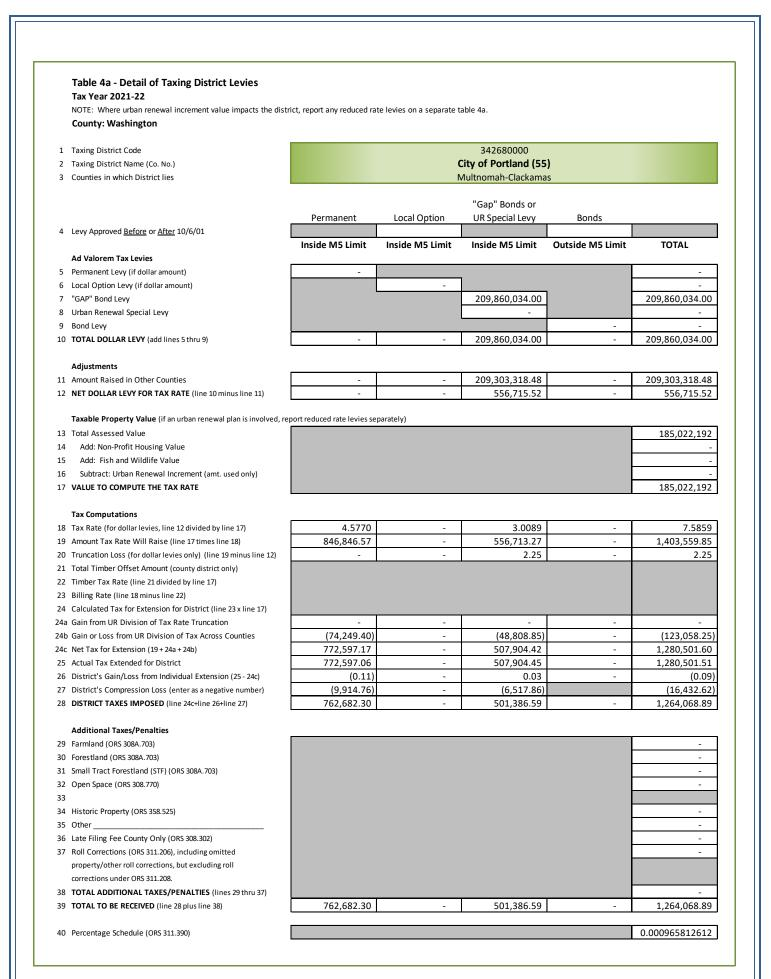


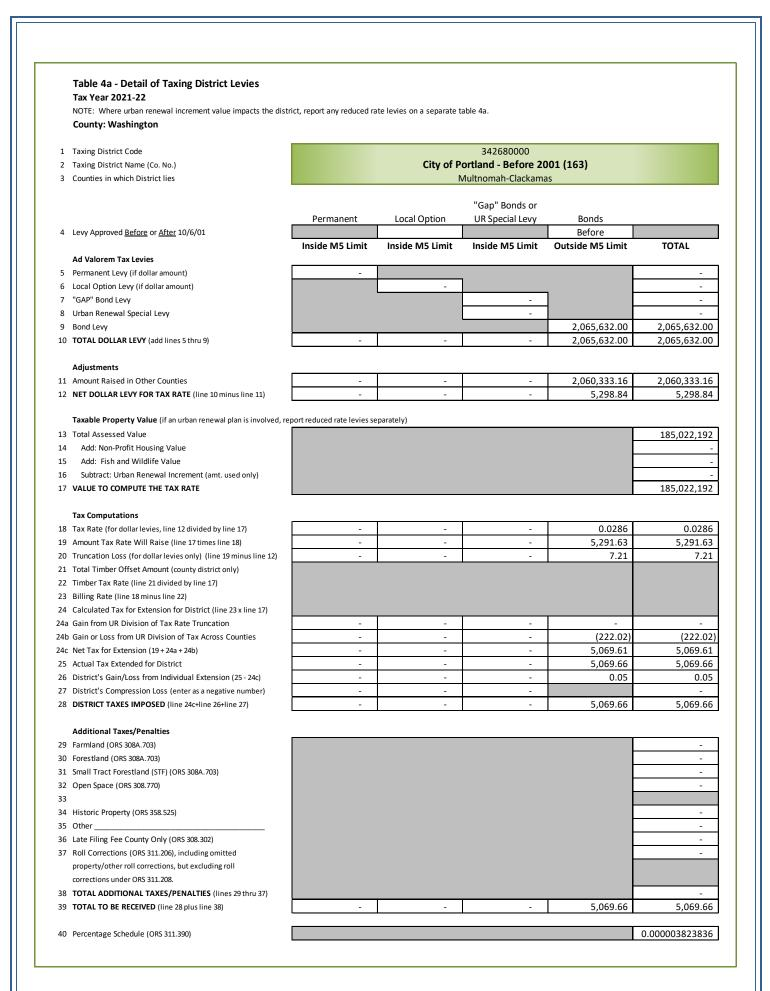


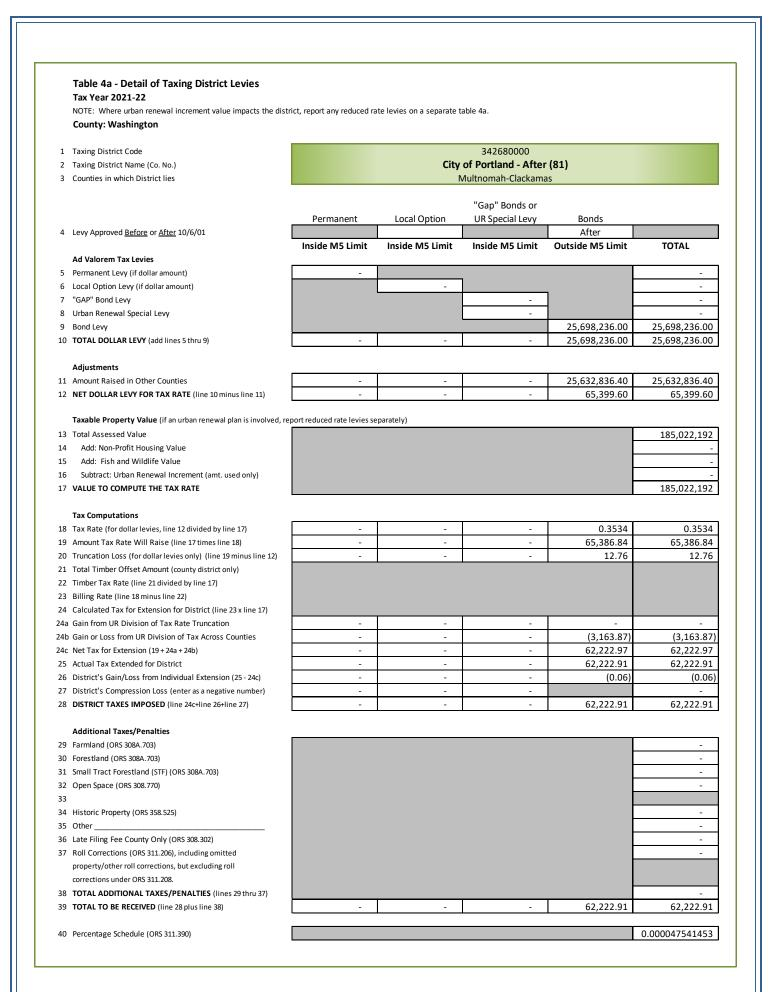


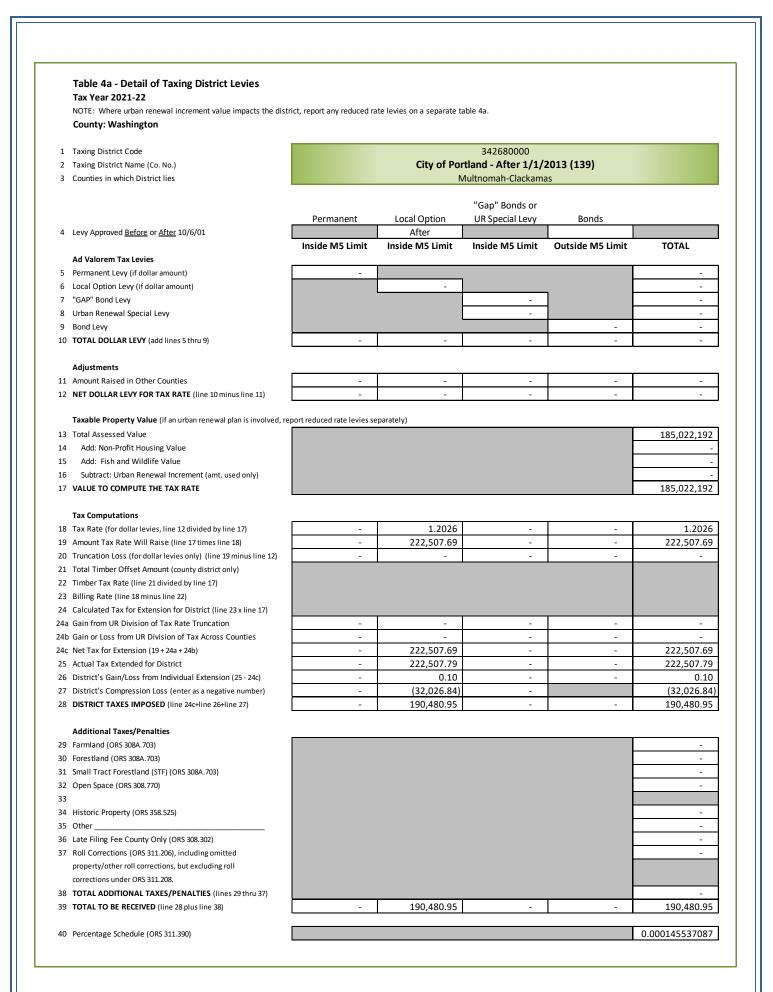


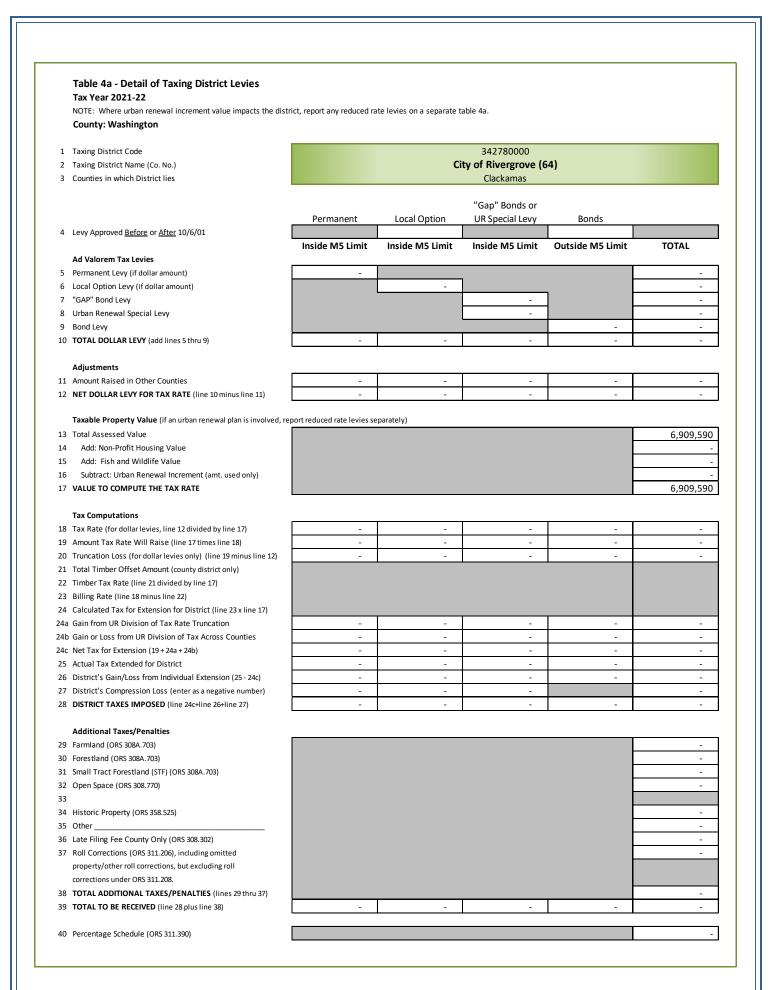


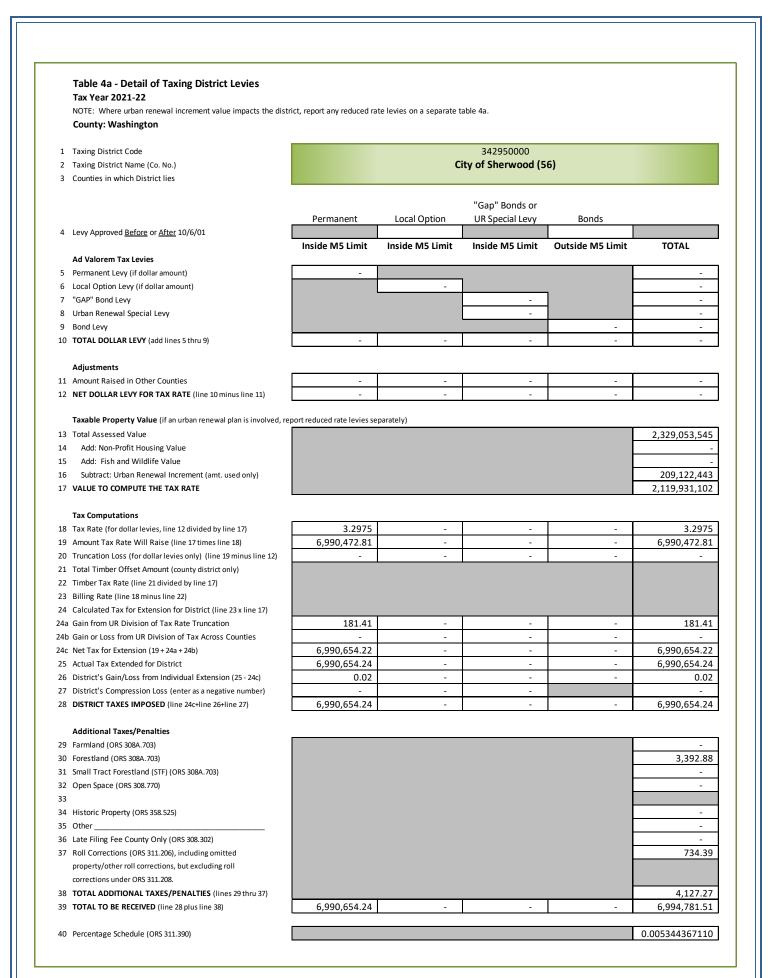


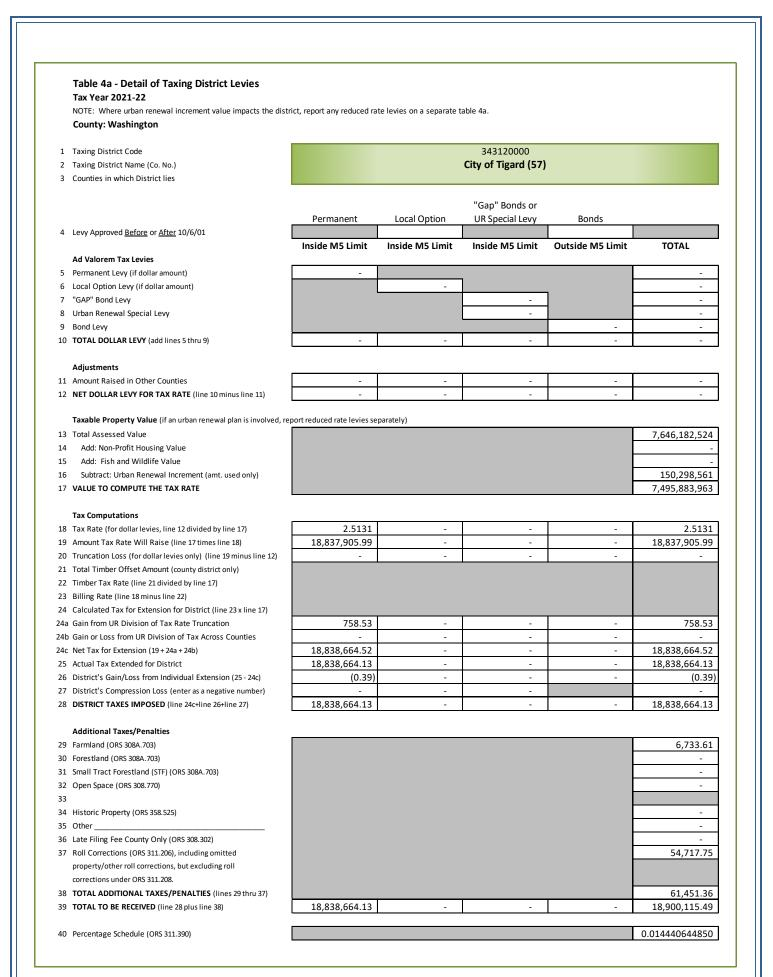


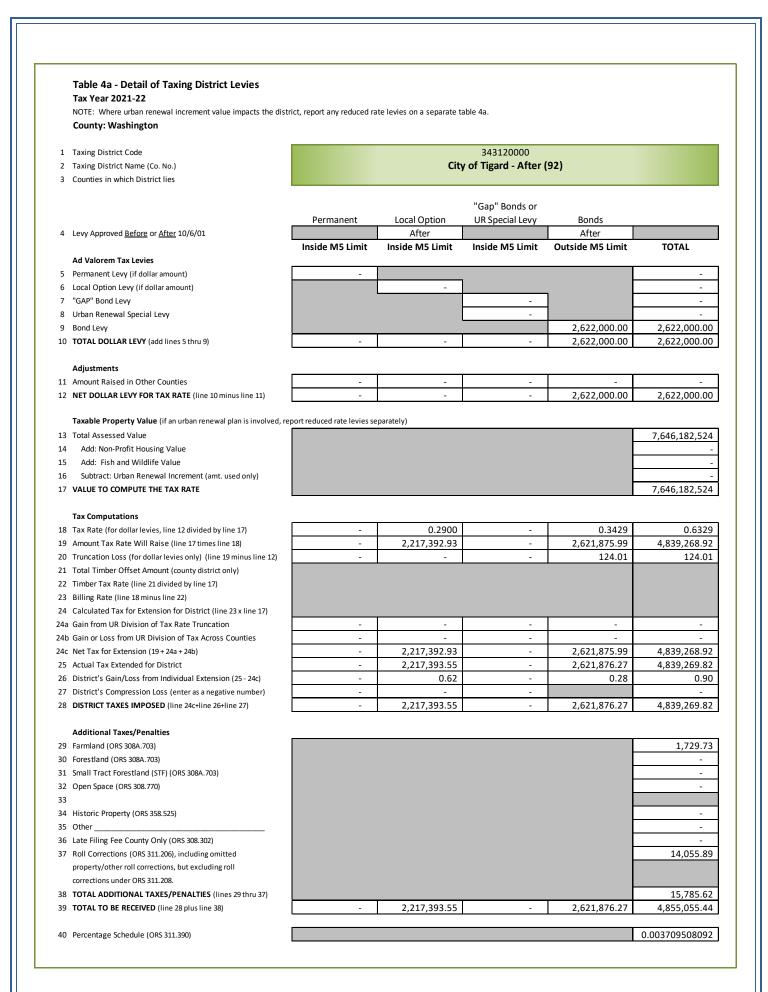


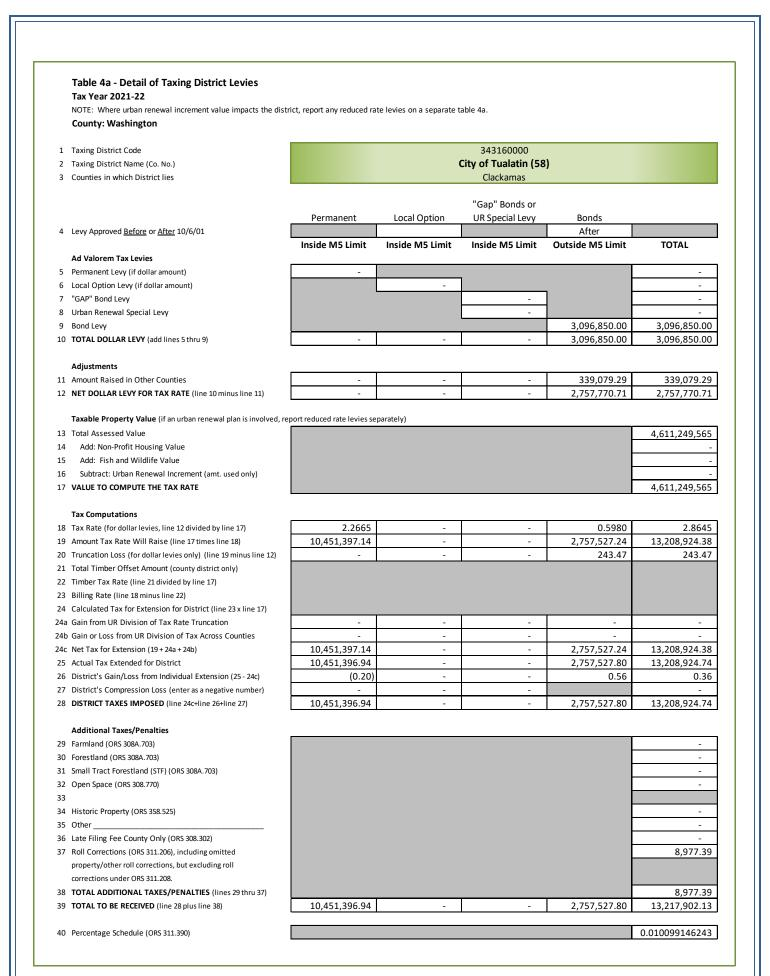


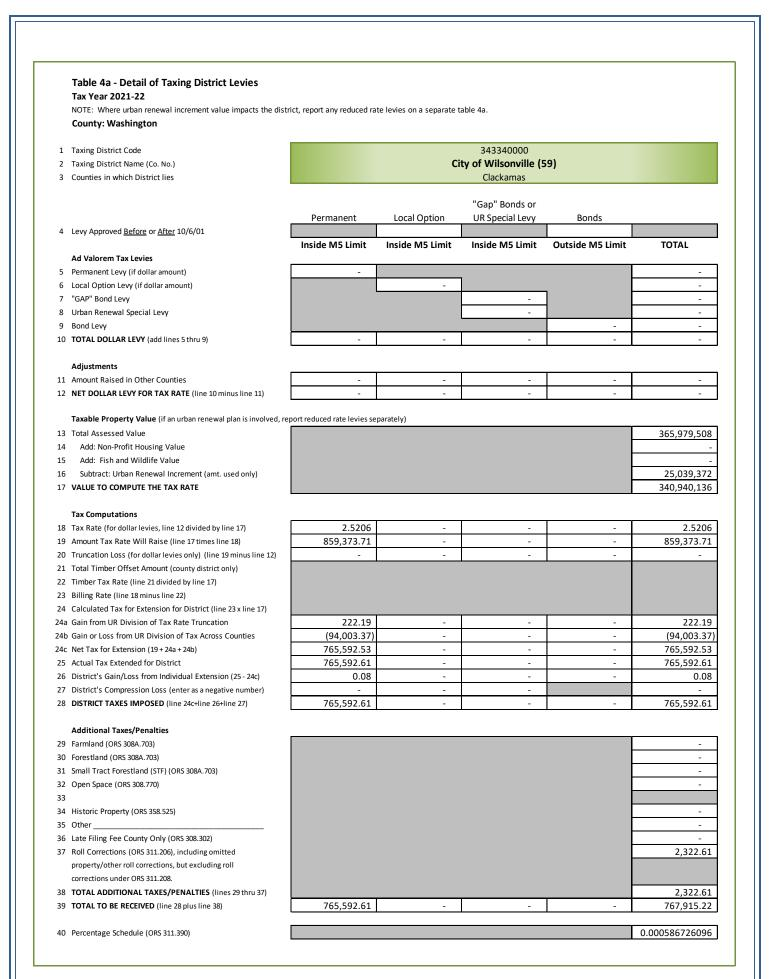


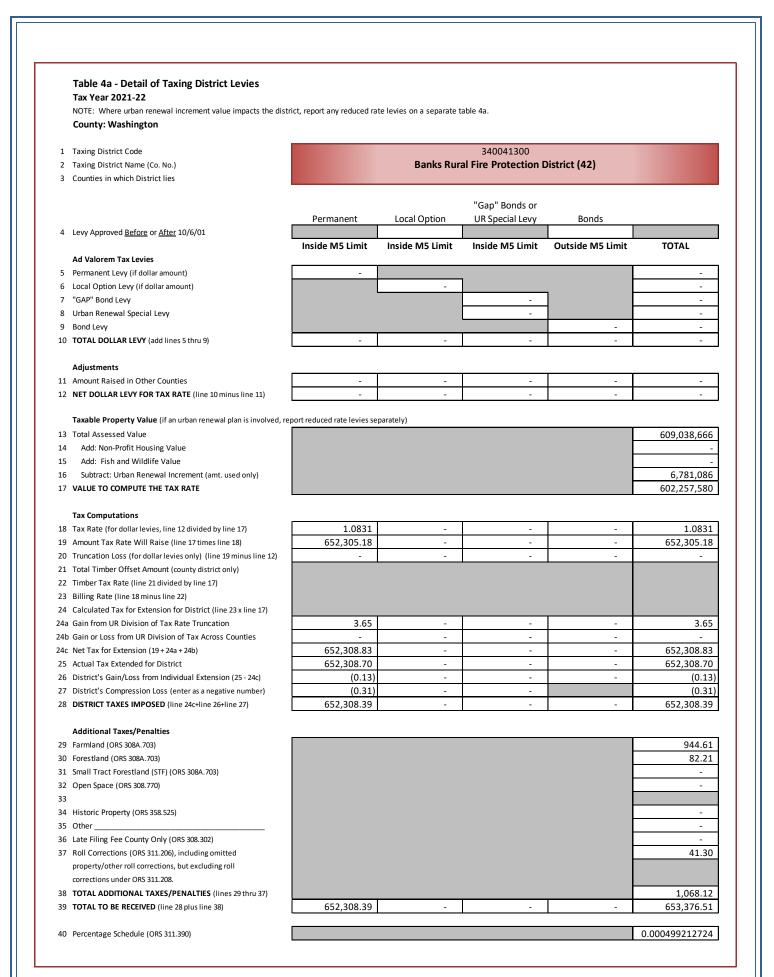




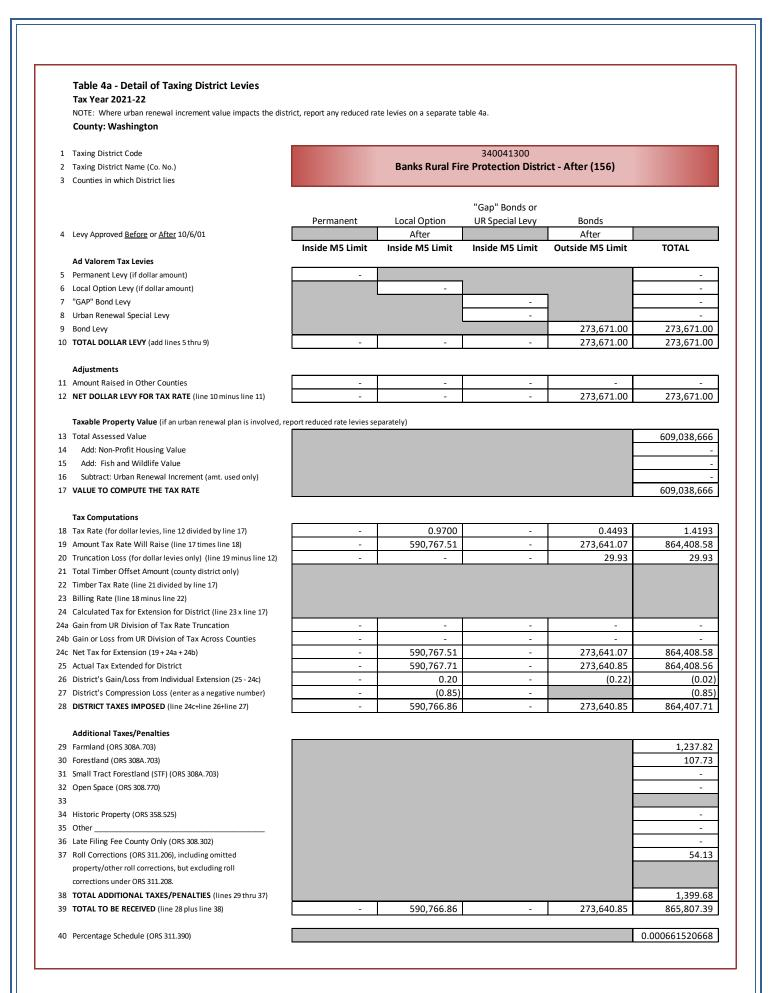


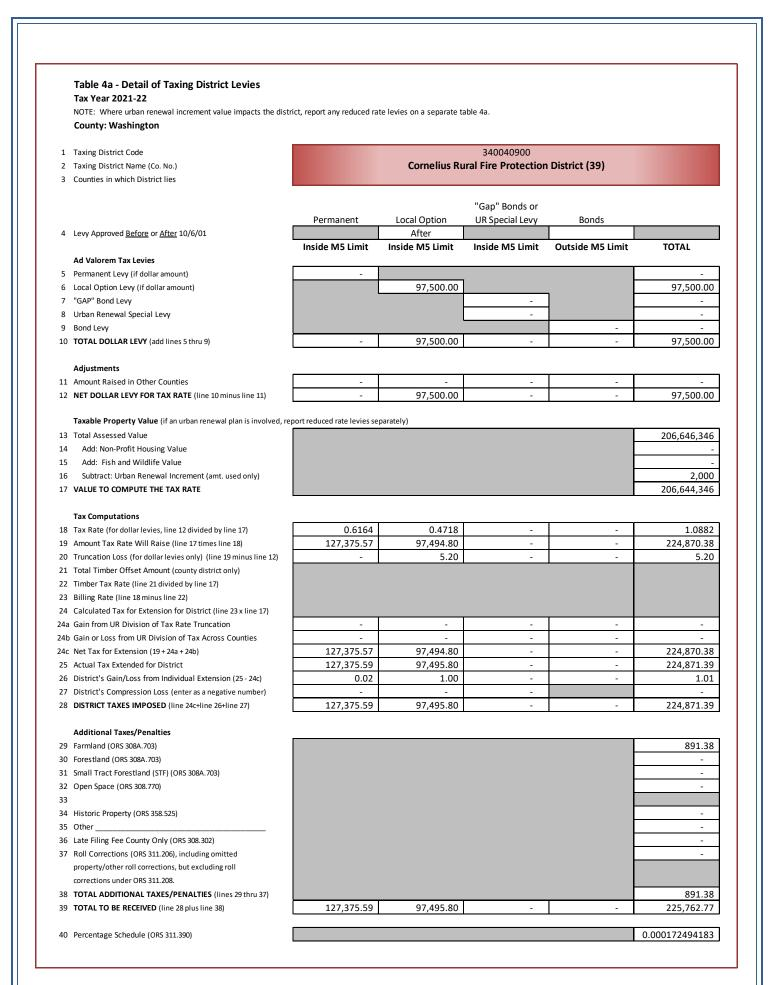




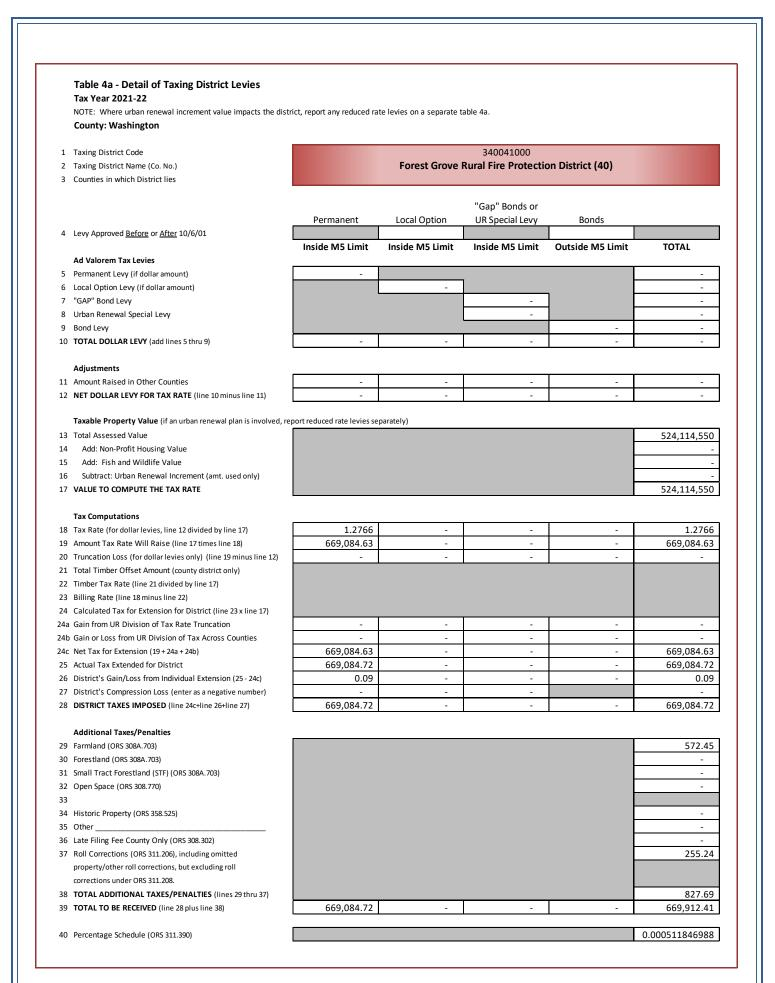


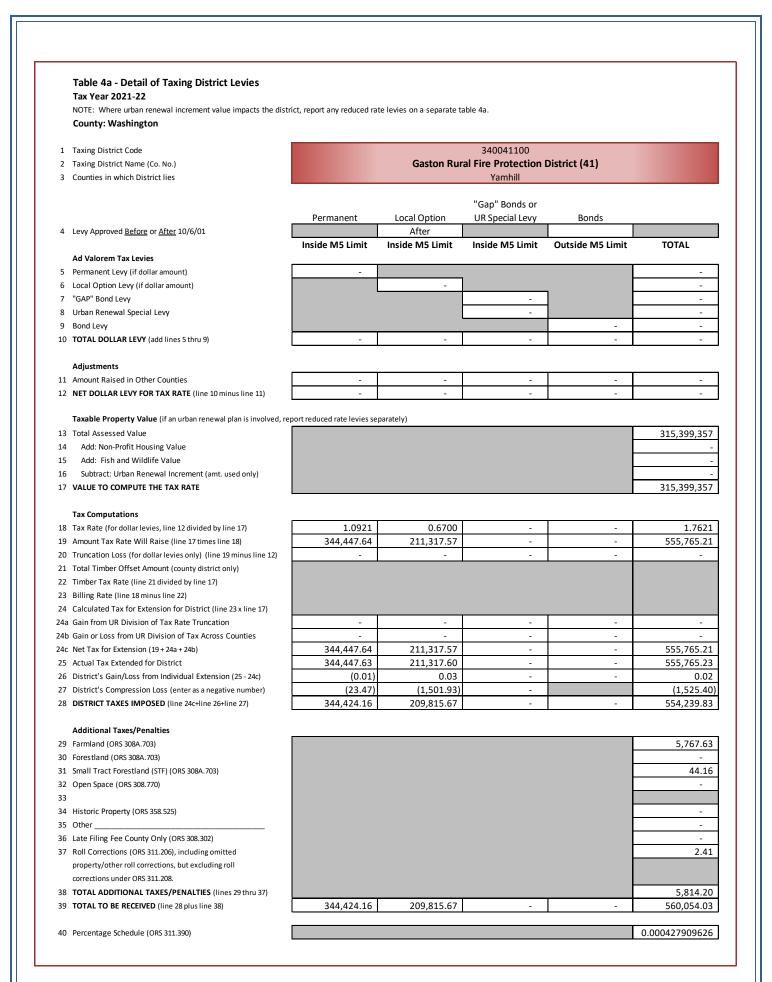
Page 75

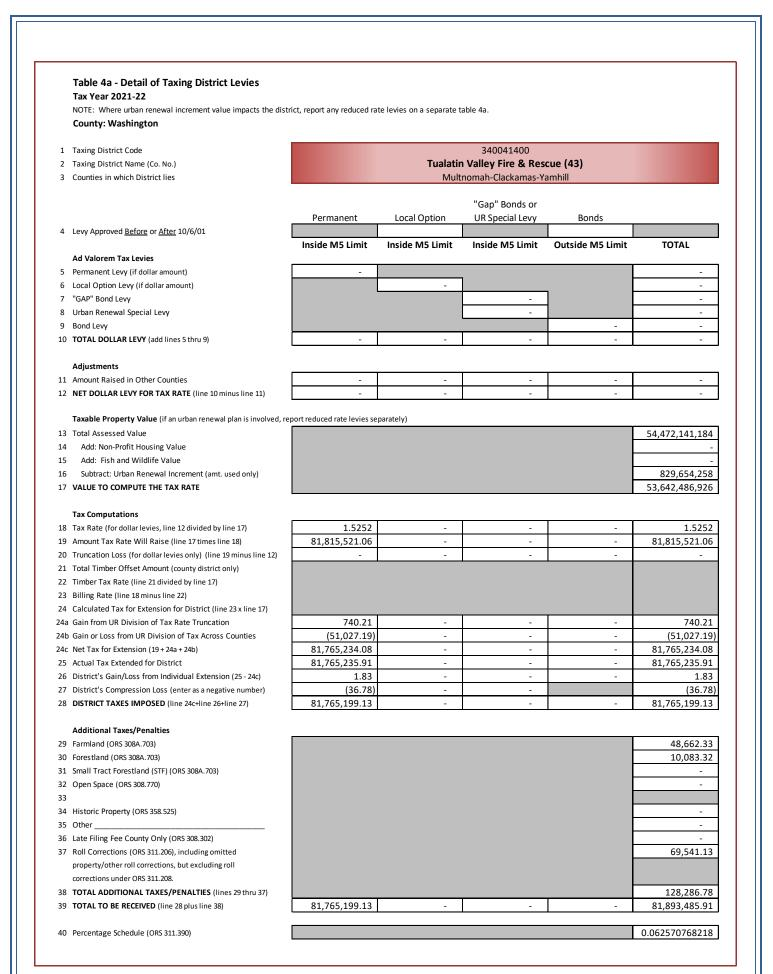


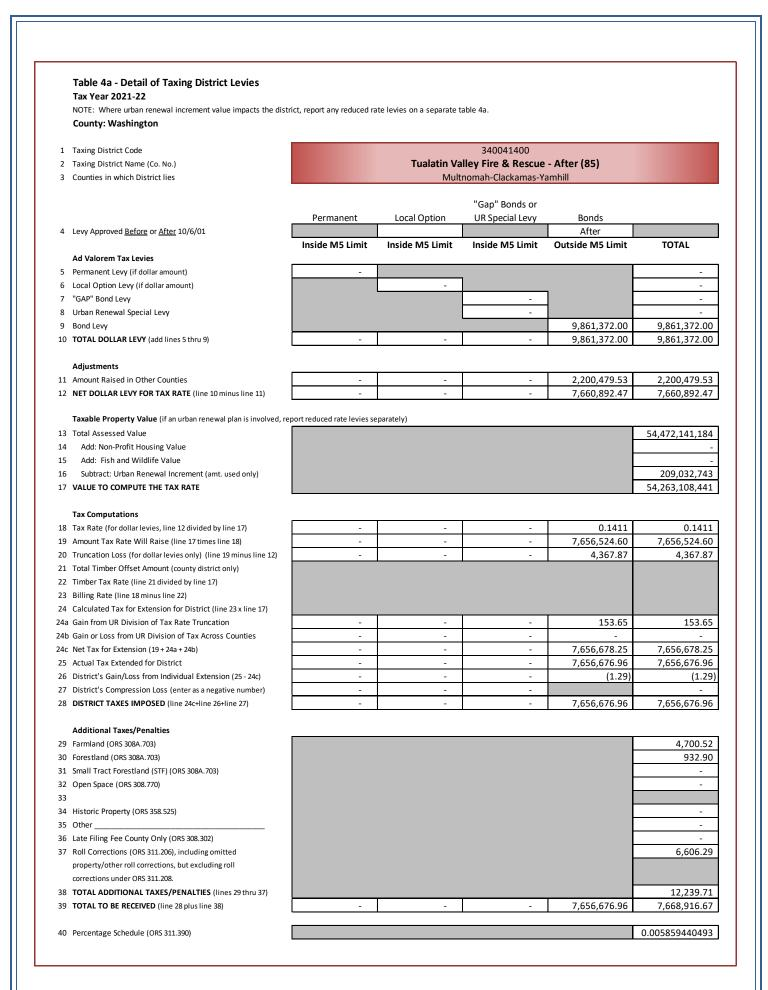


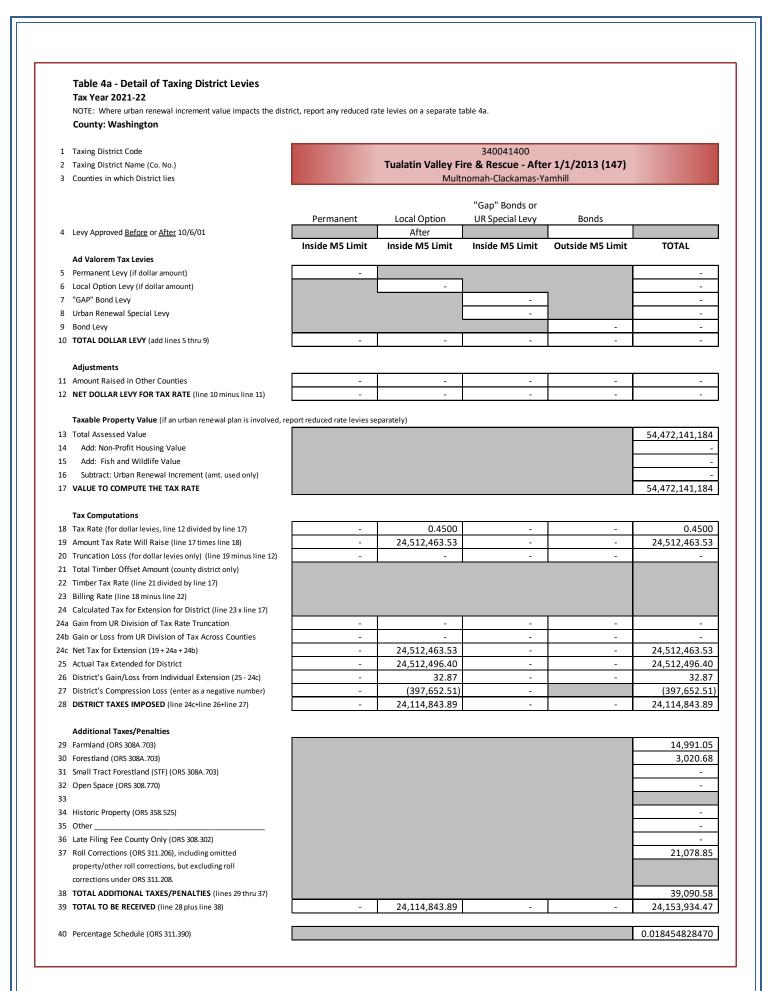
Page 77

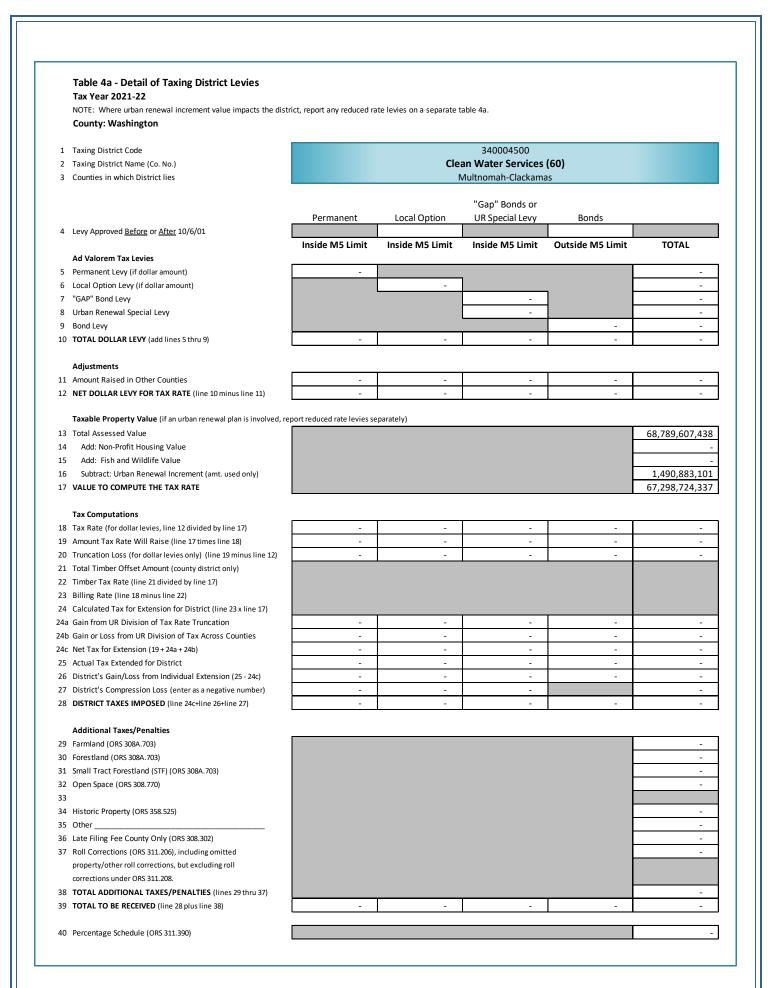


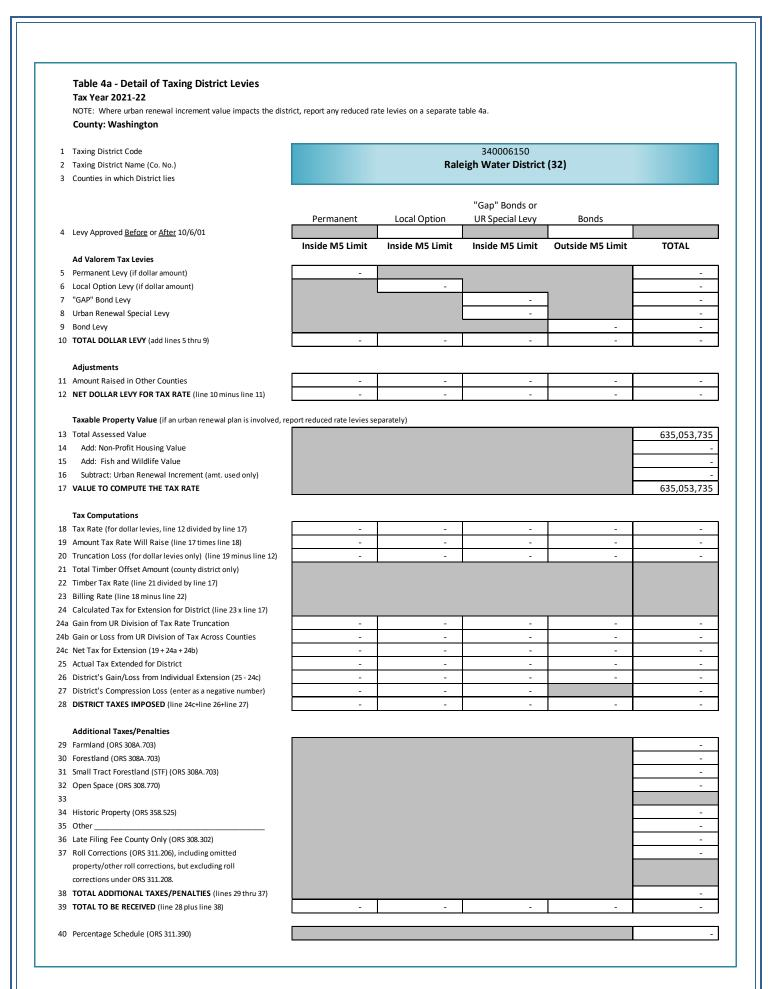


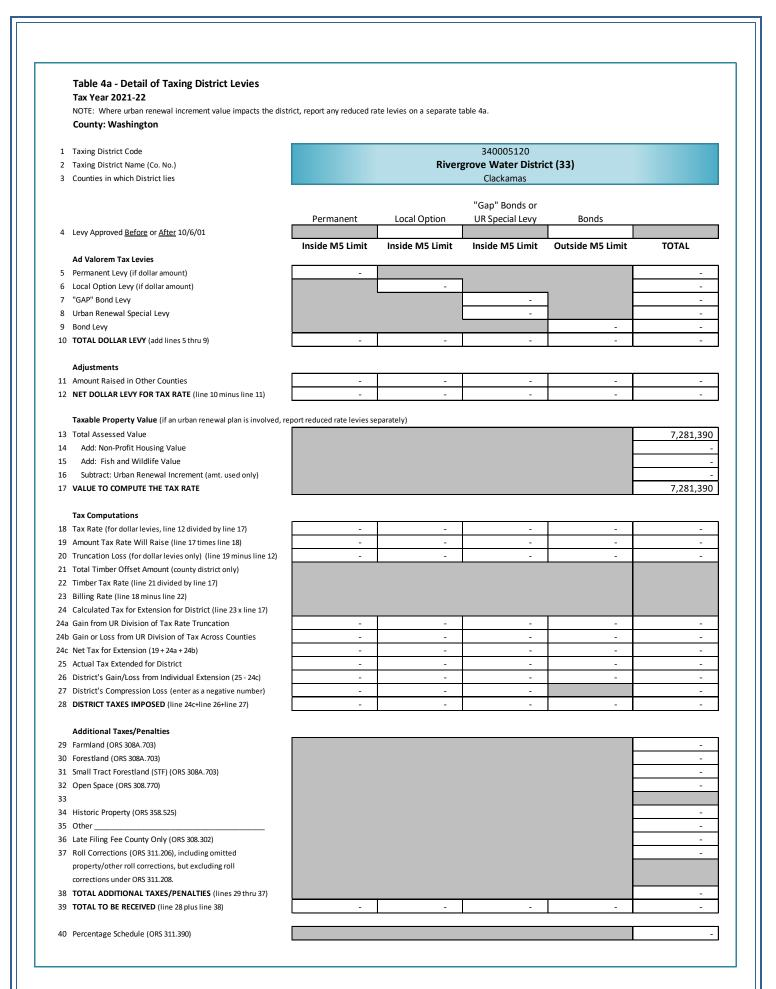


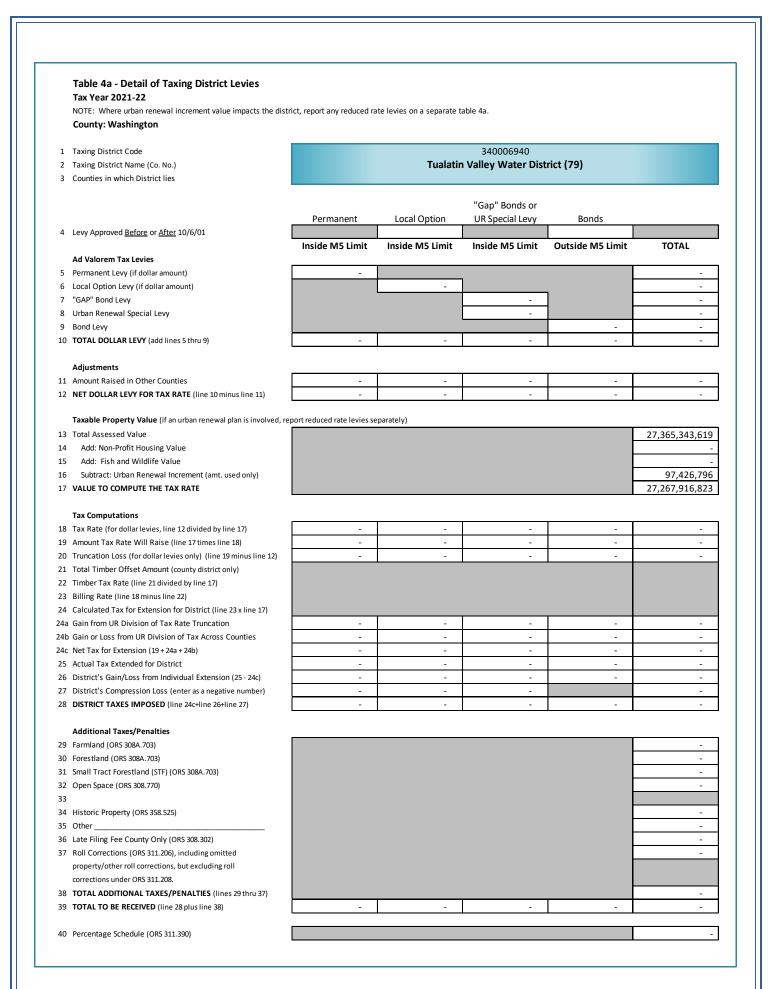


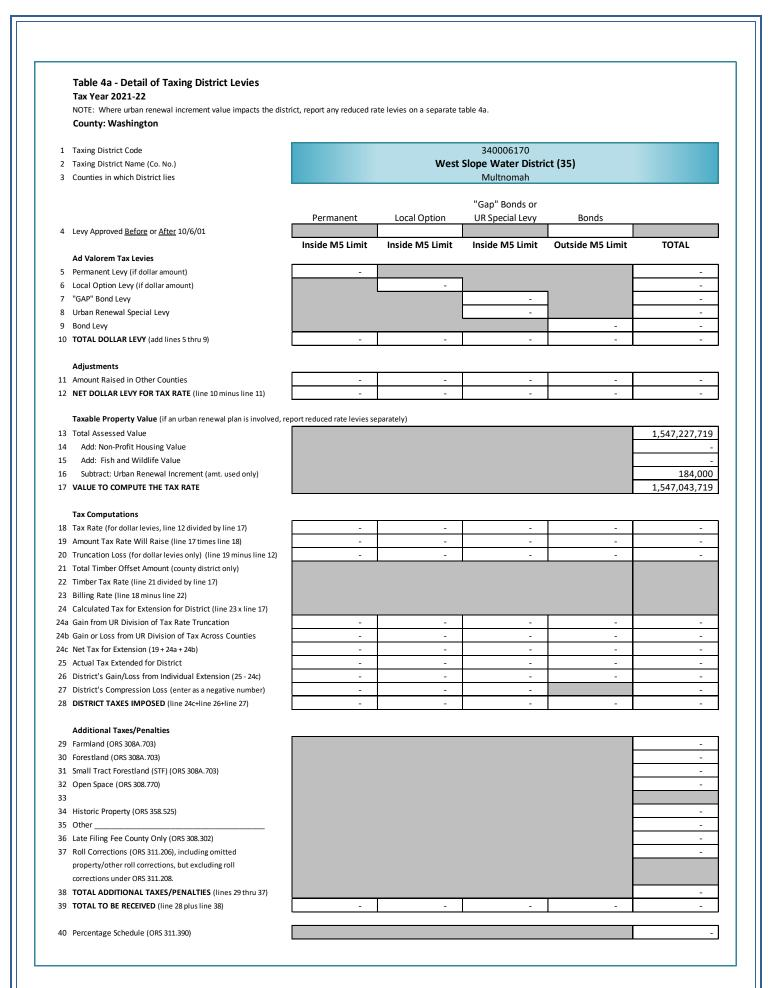


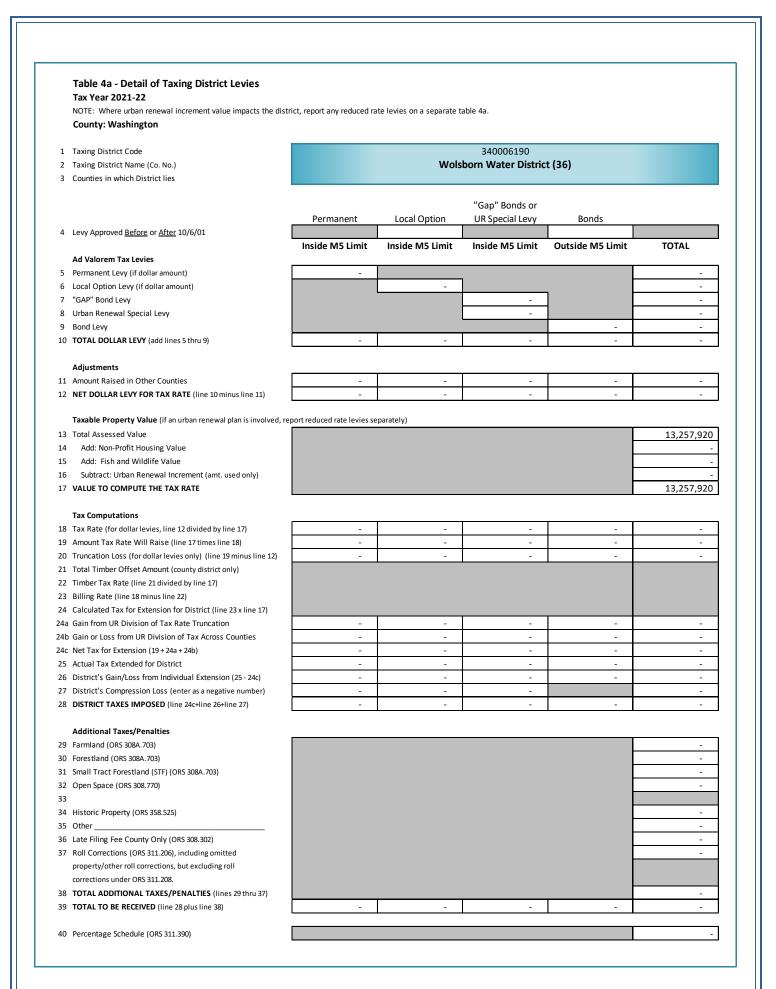


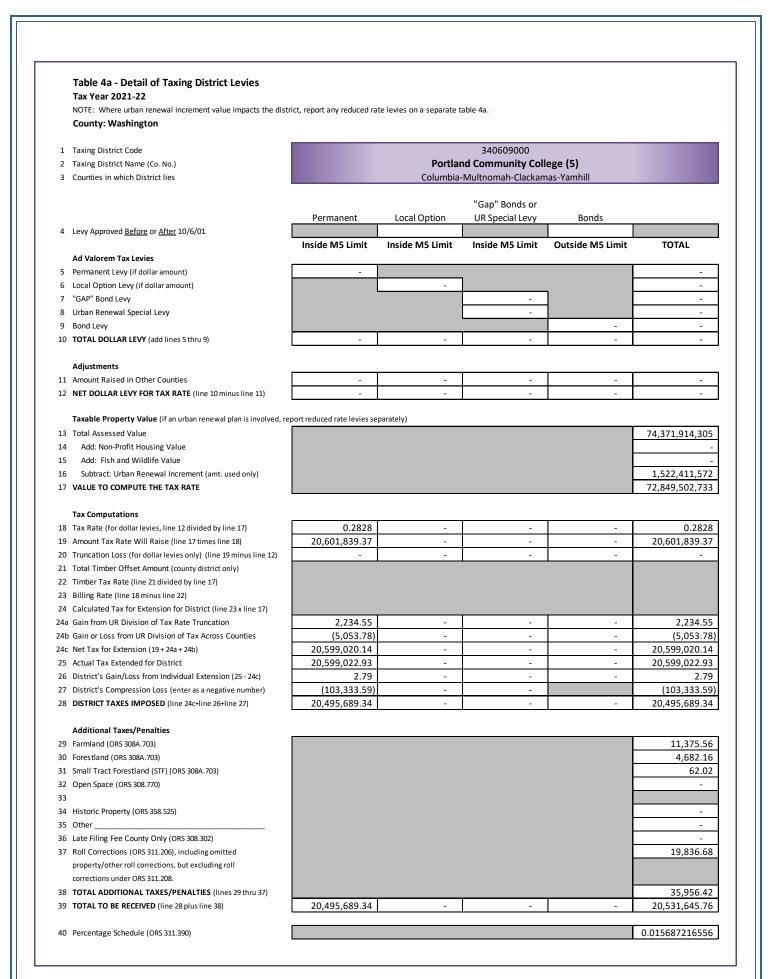


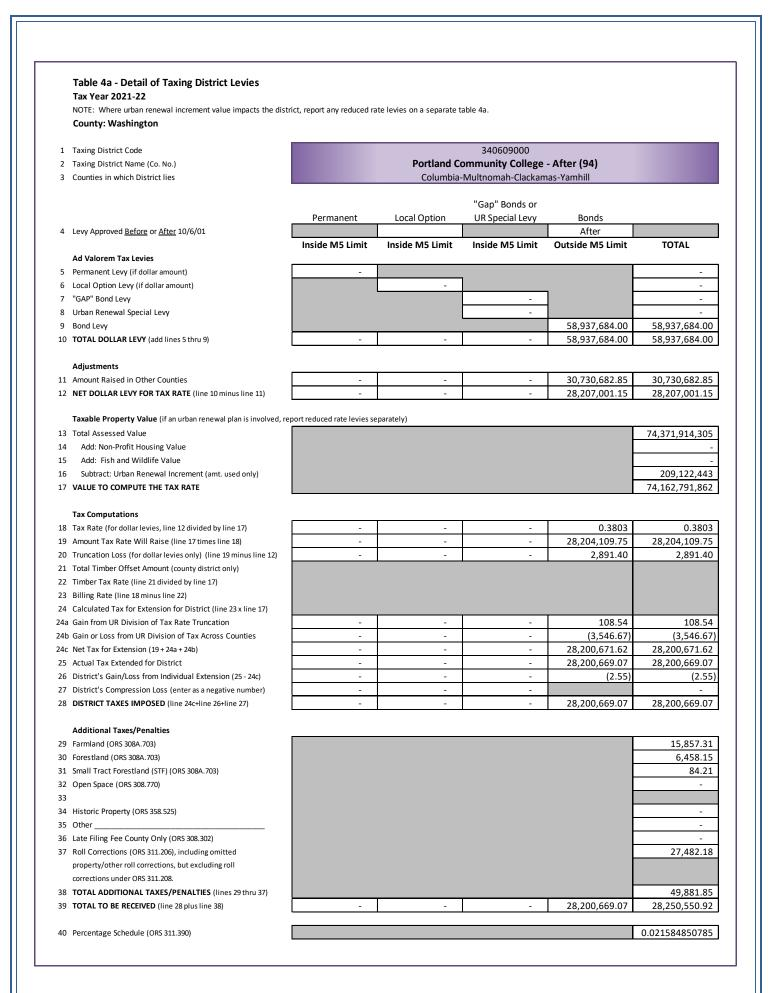


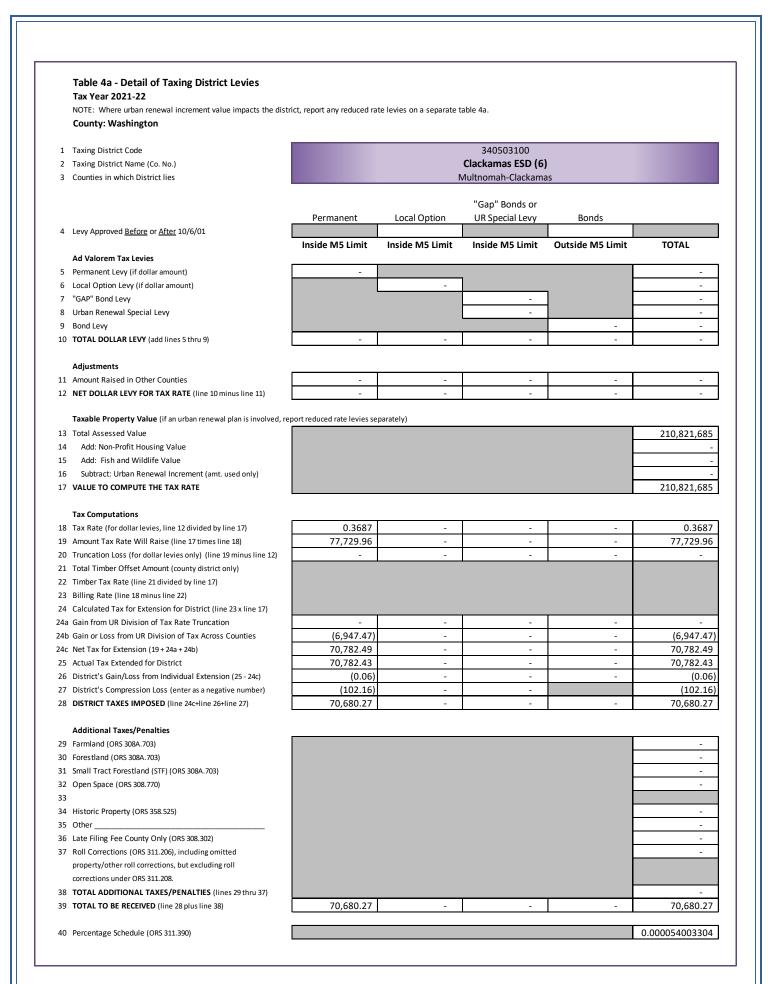


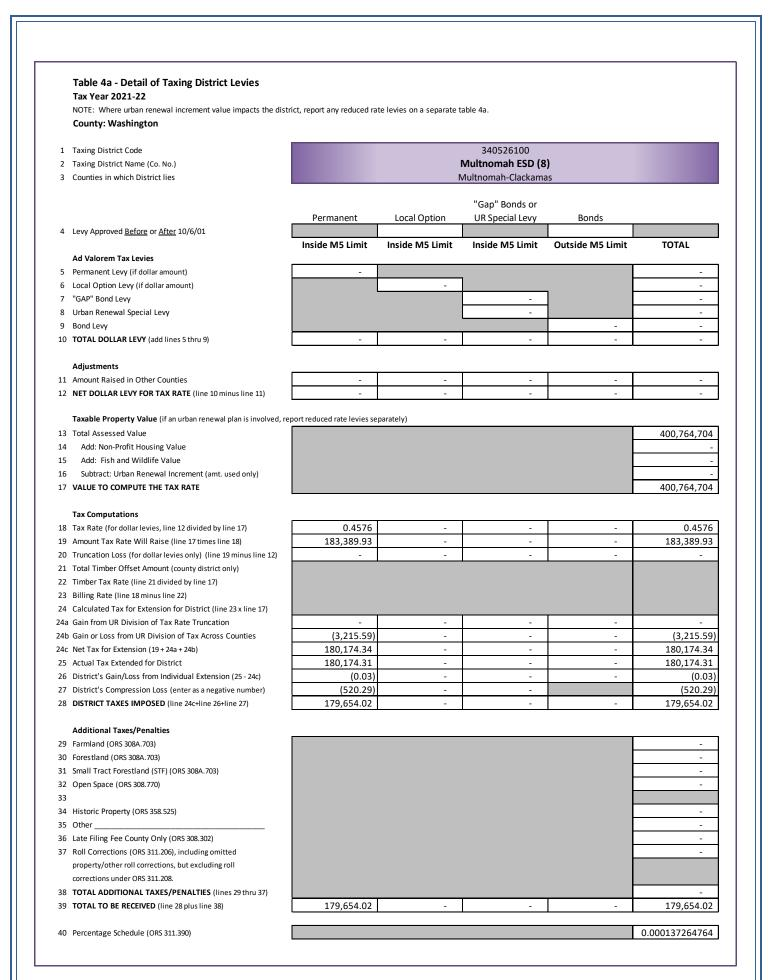


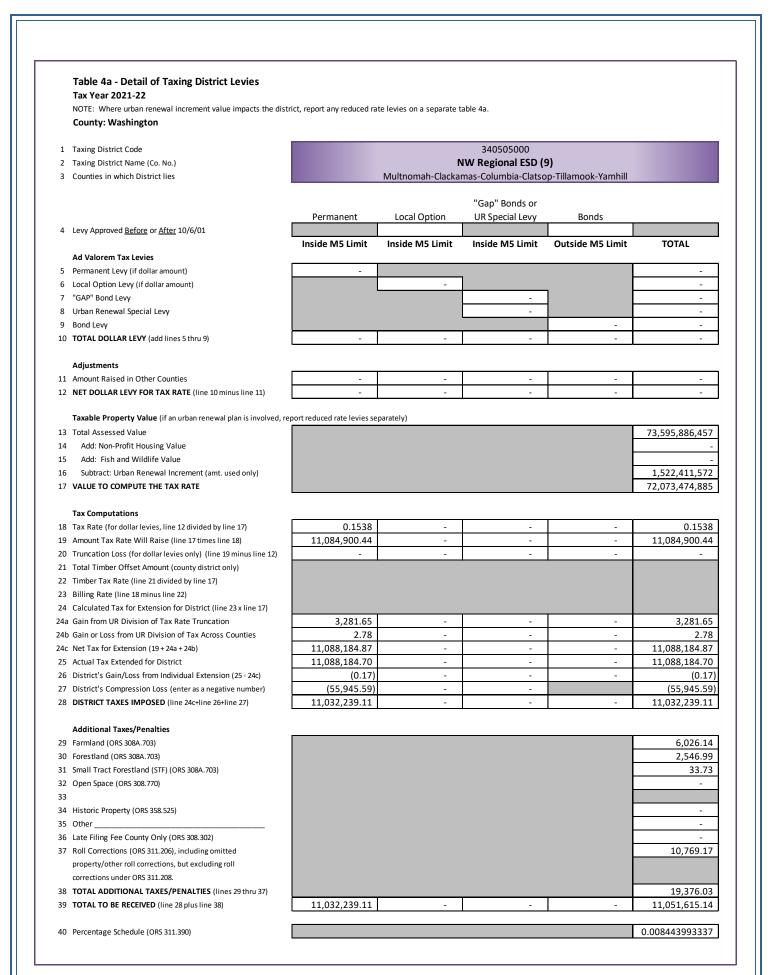




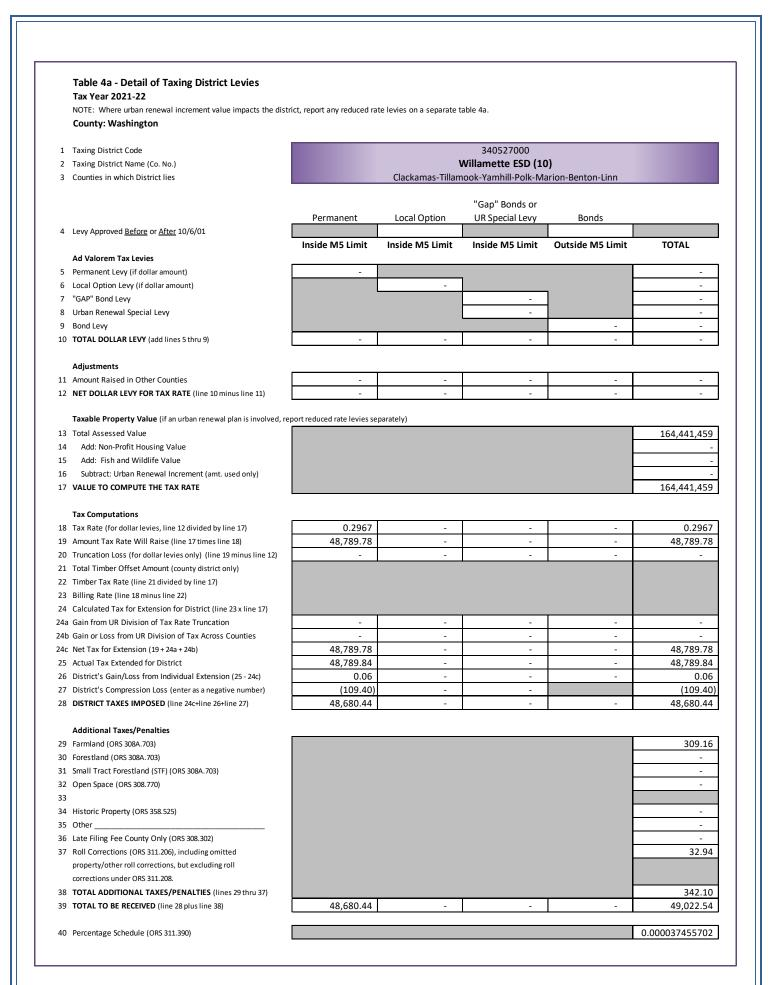


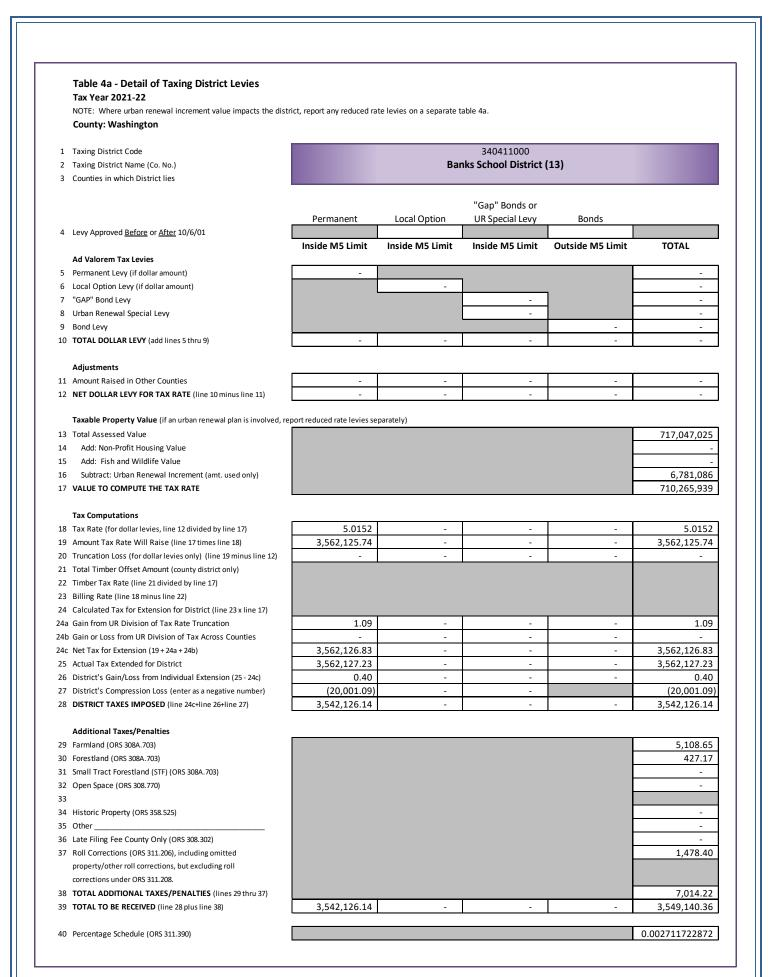


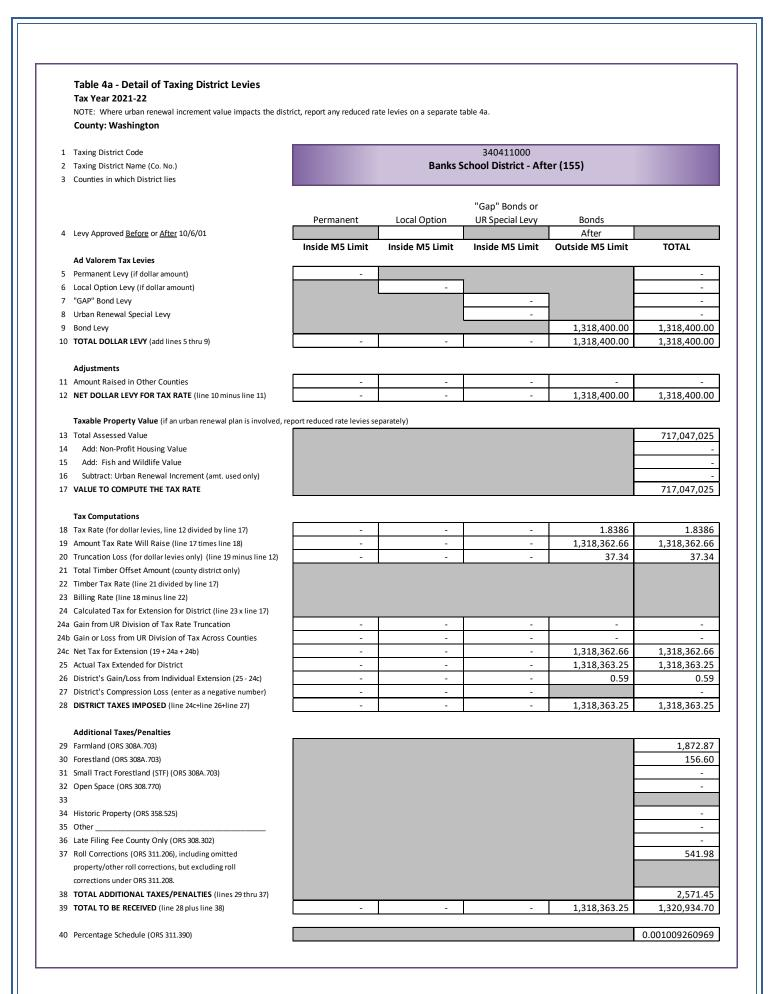


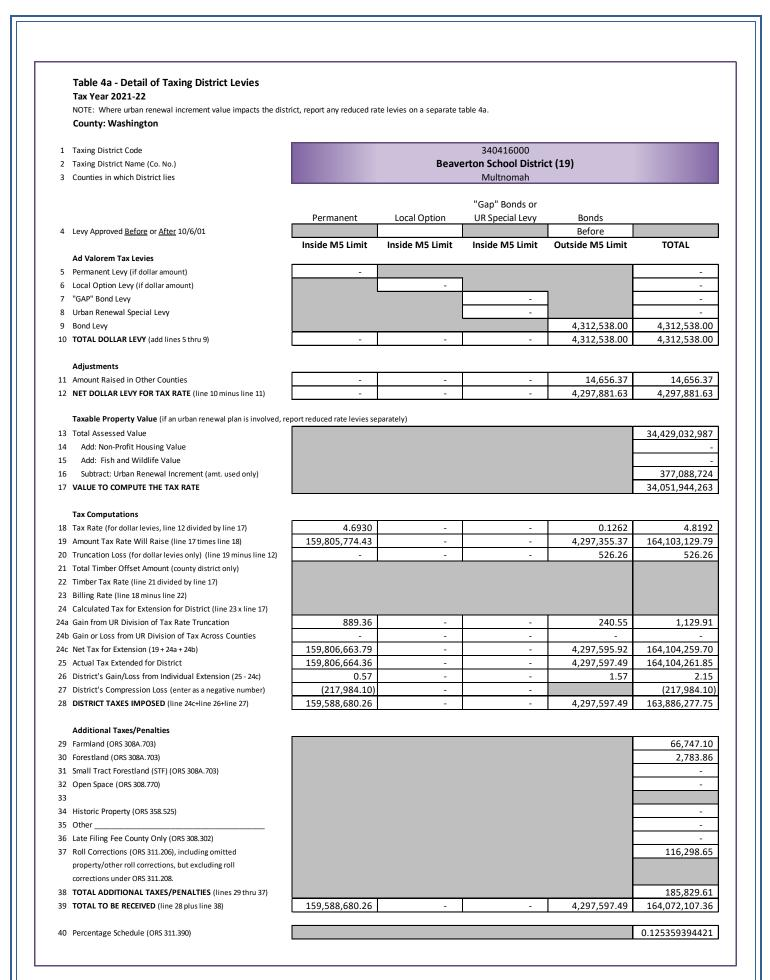


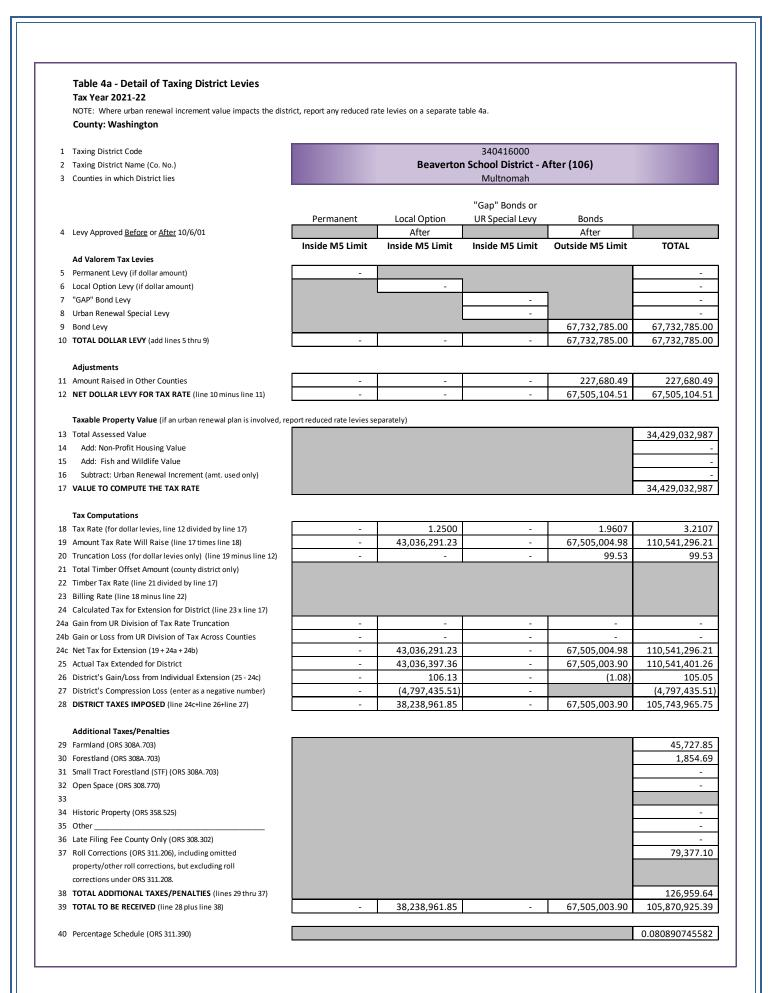
Page 93

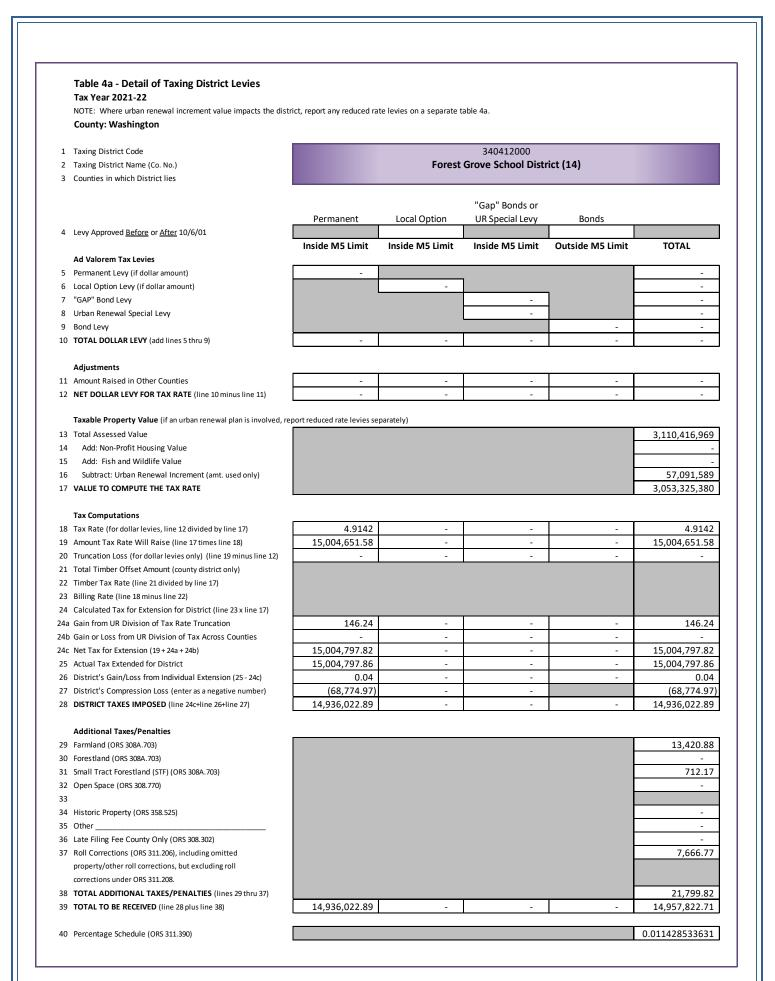


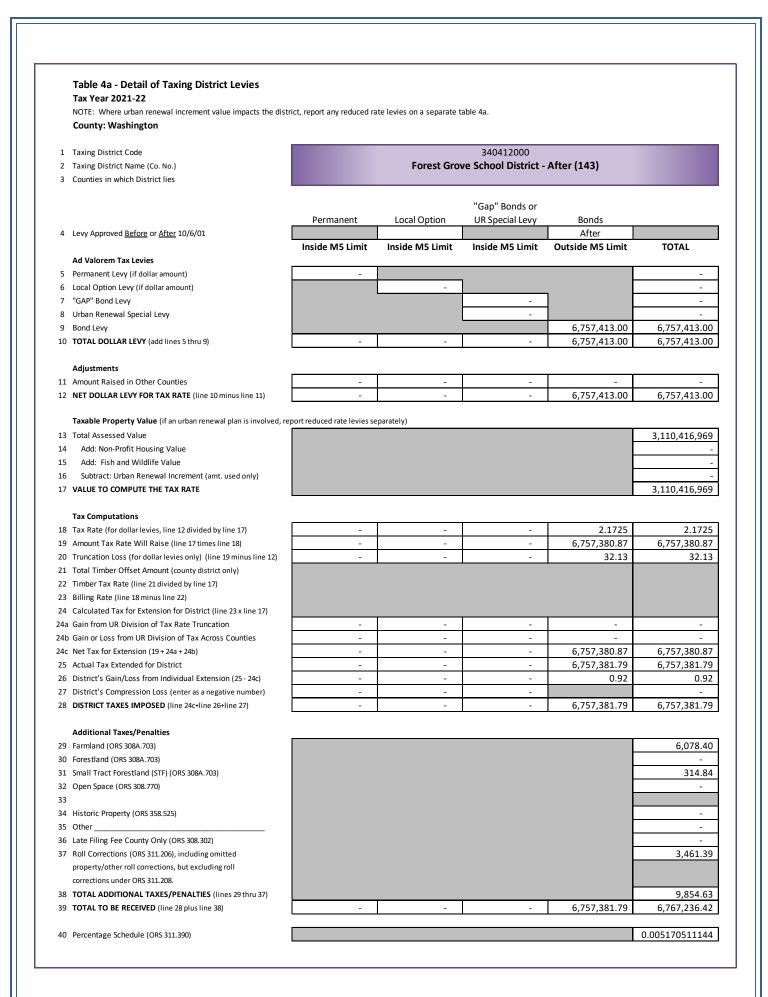


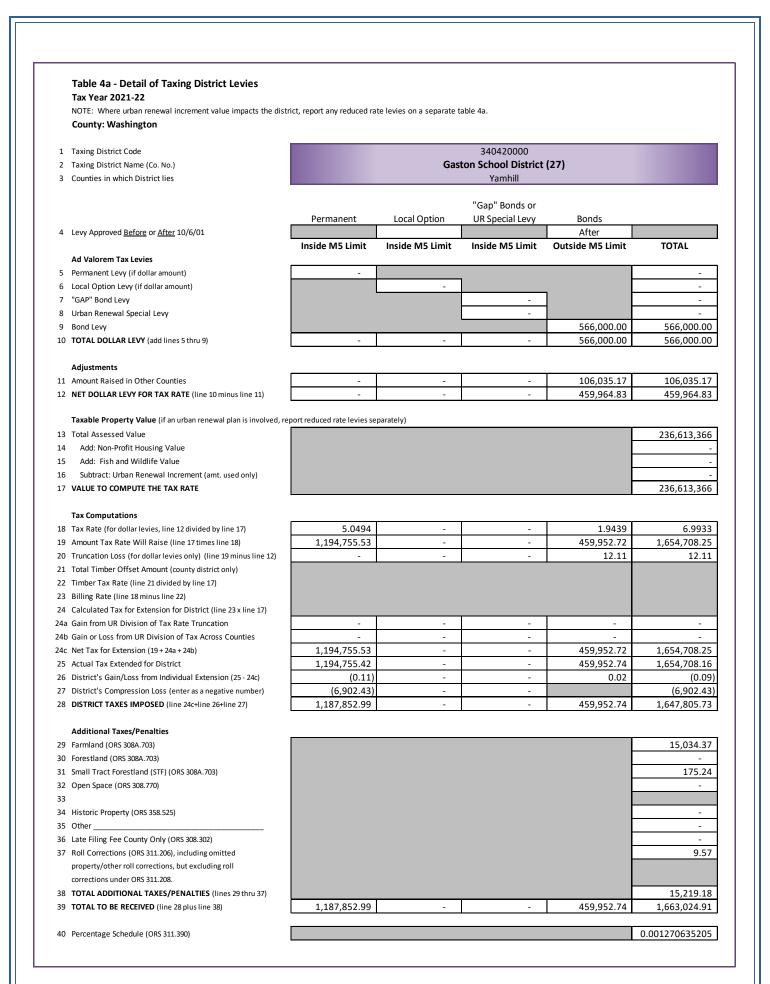


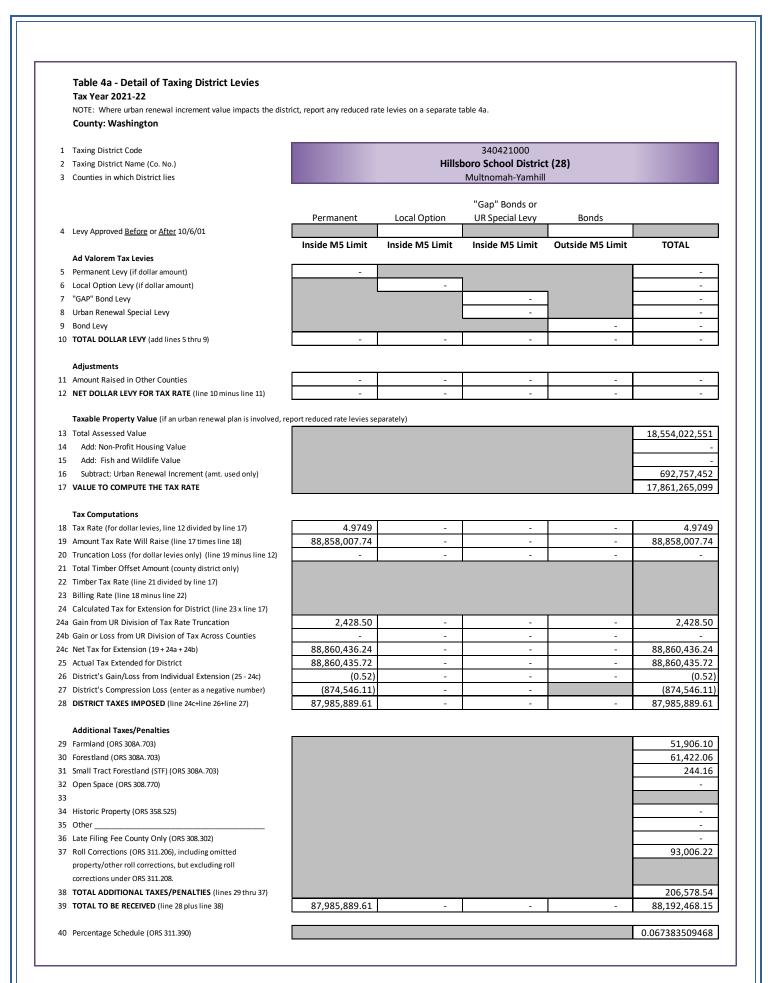


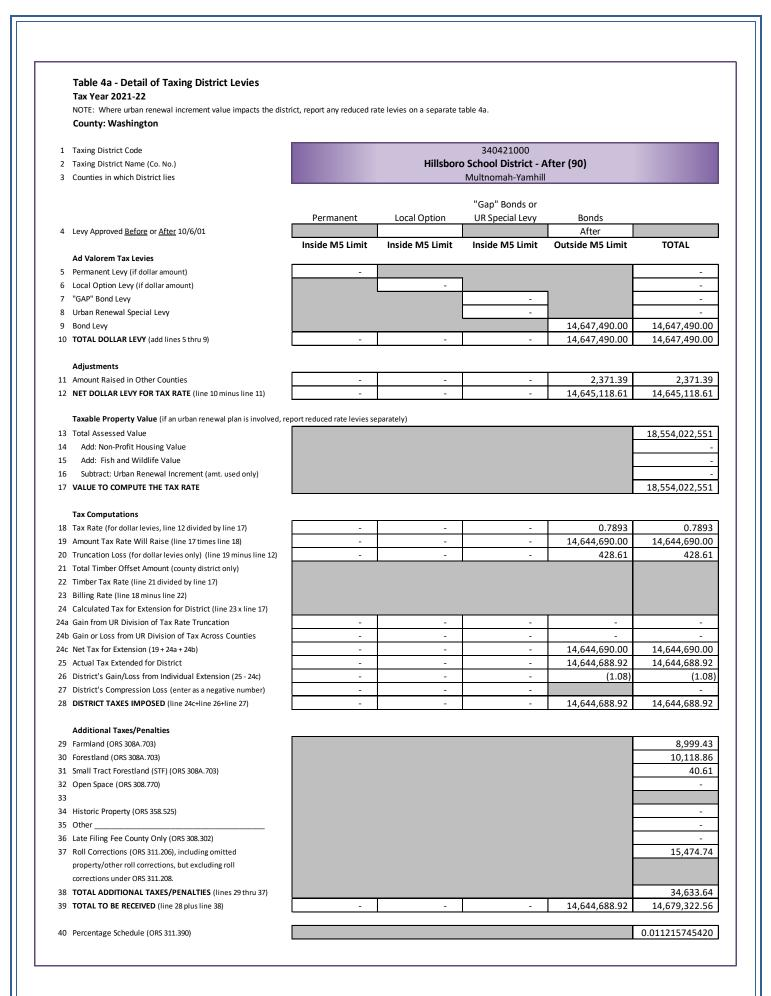


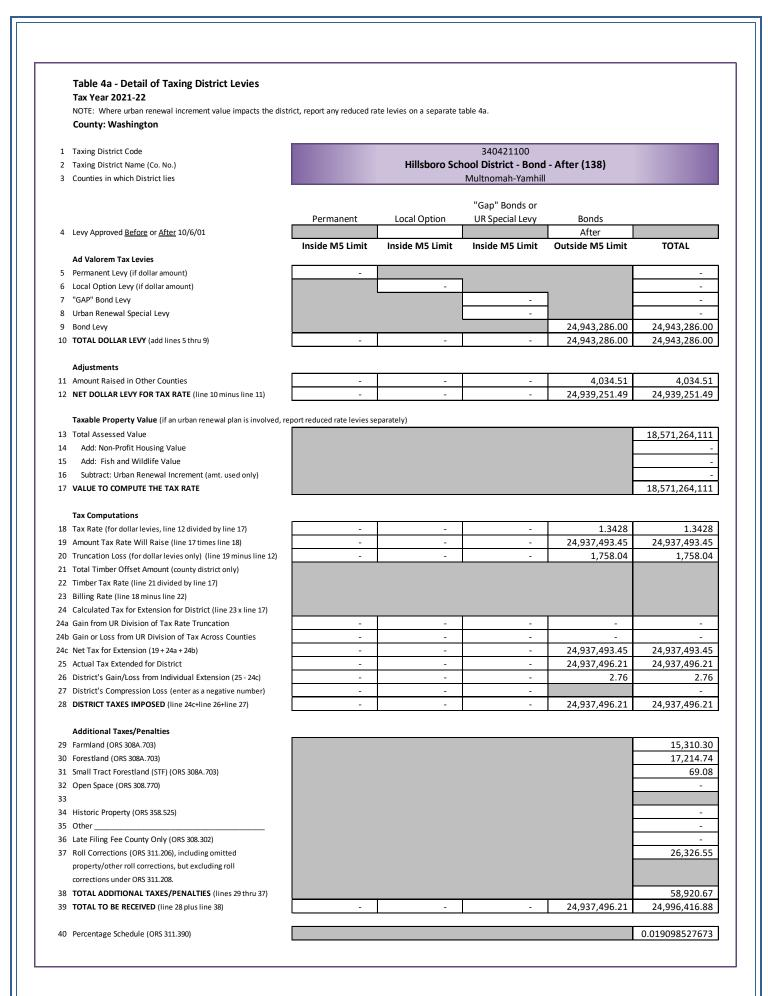


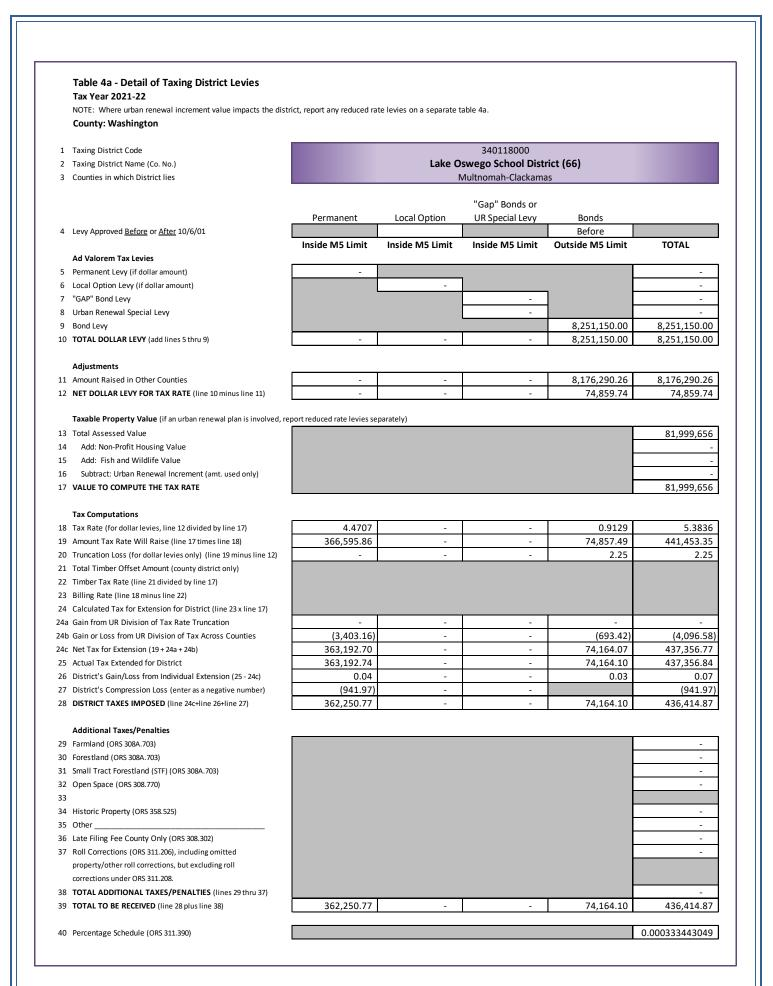


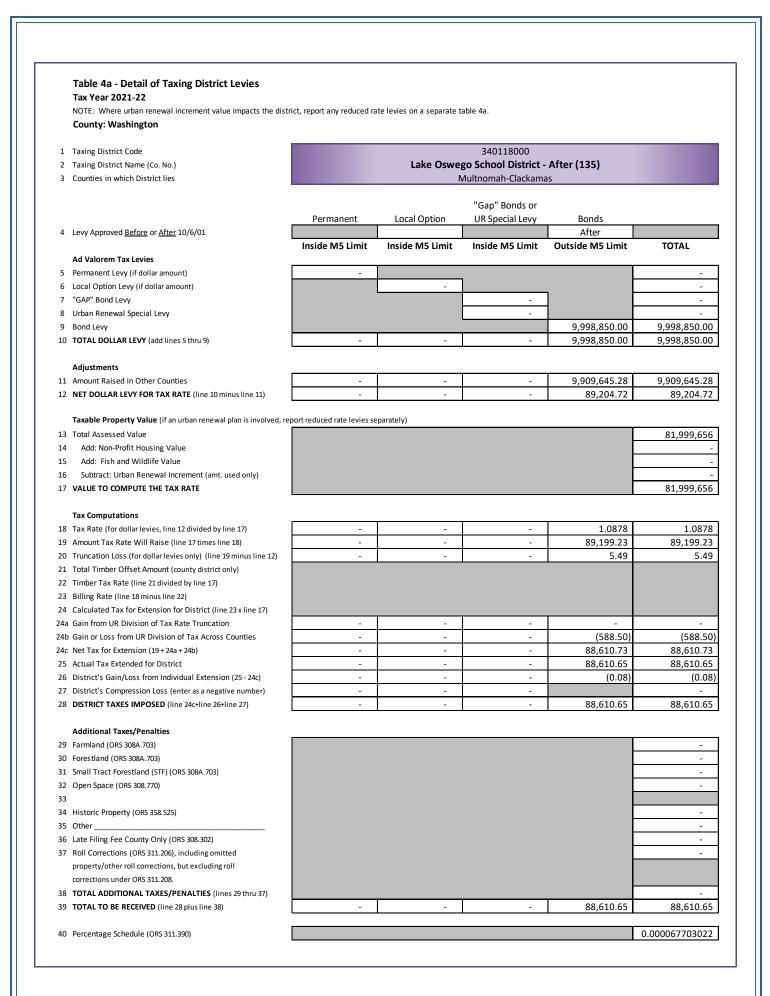


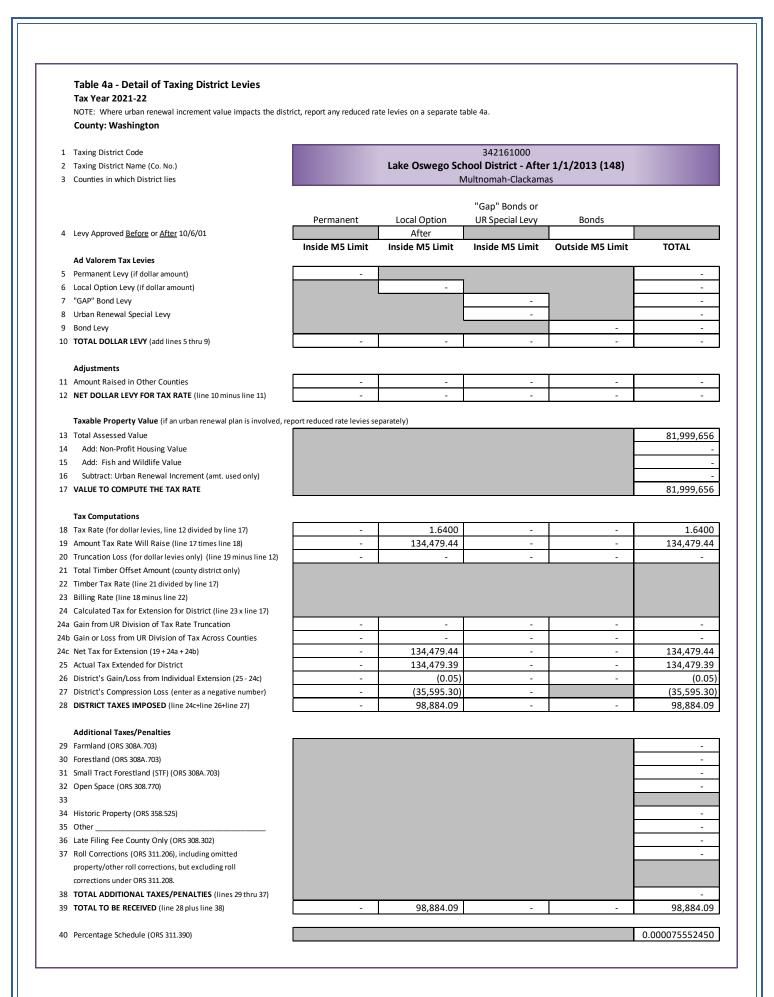


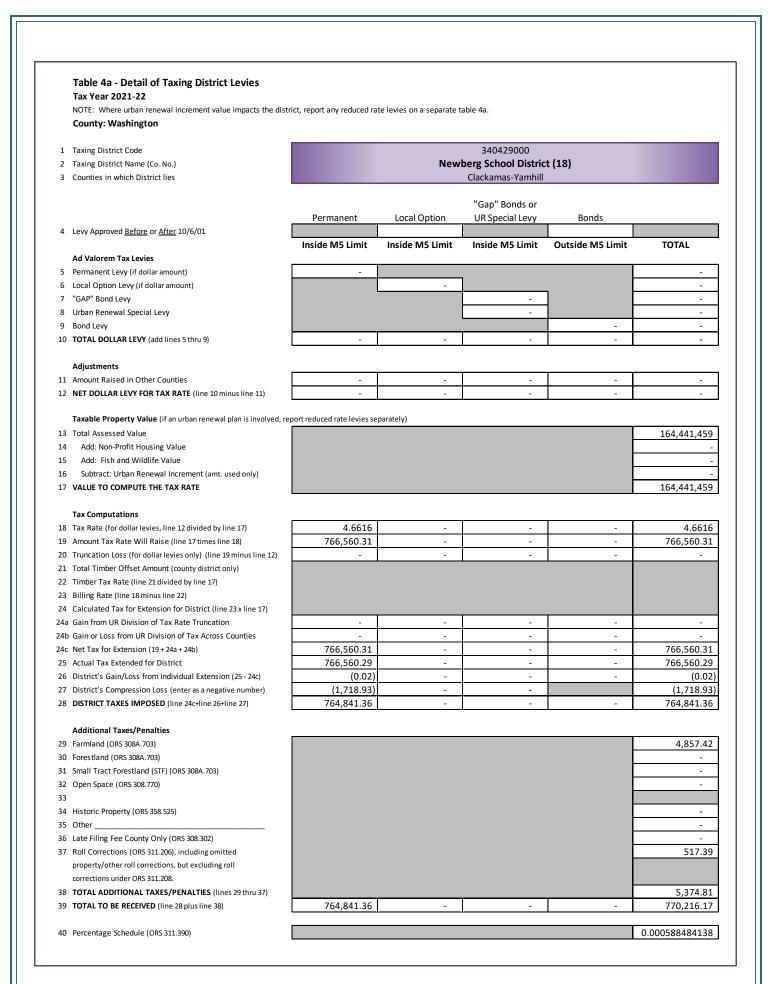


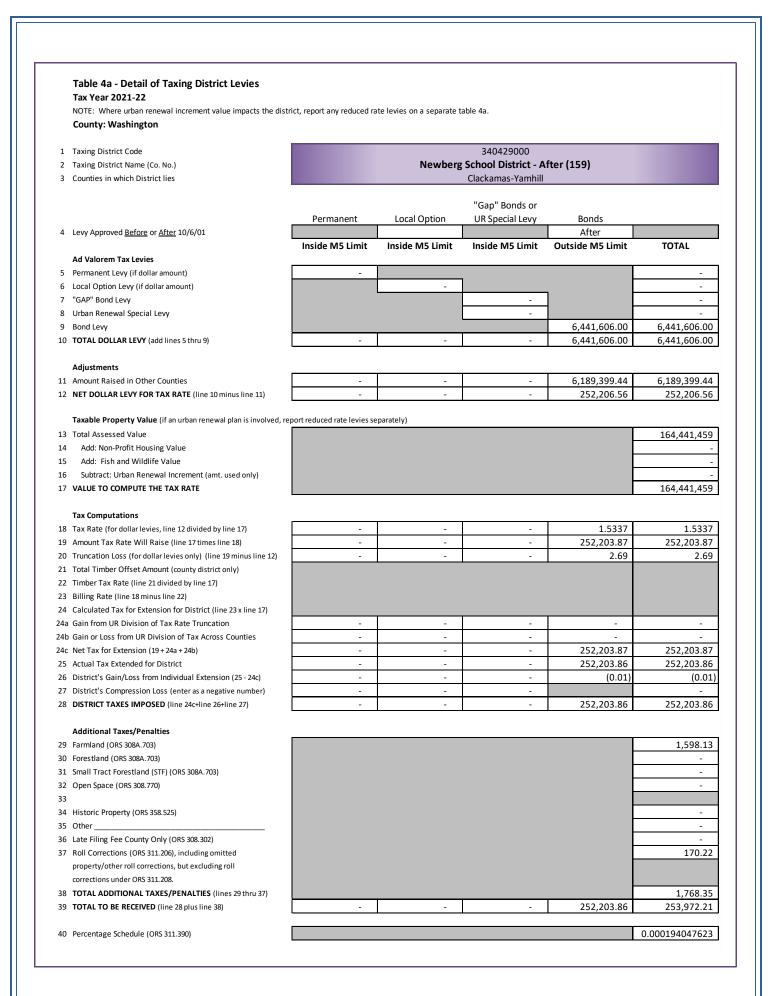


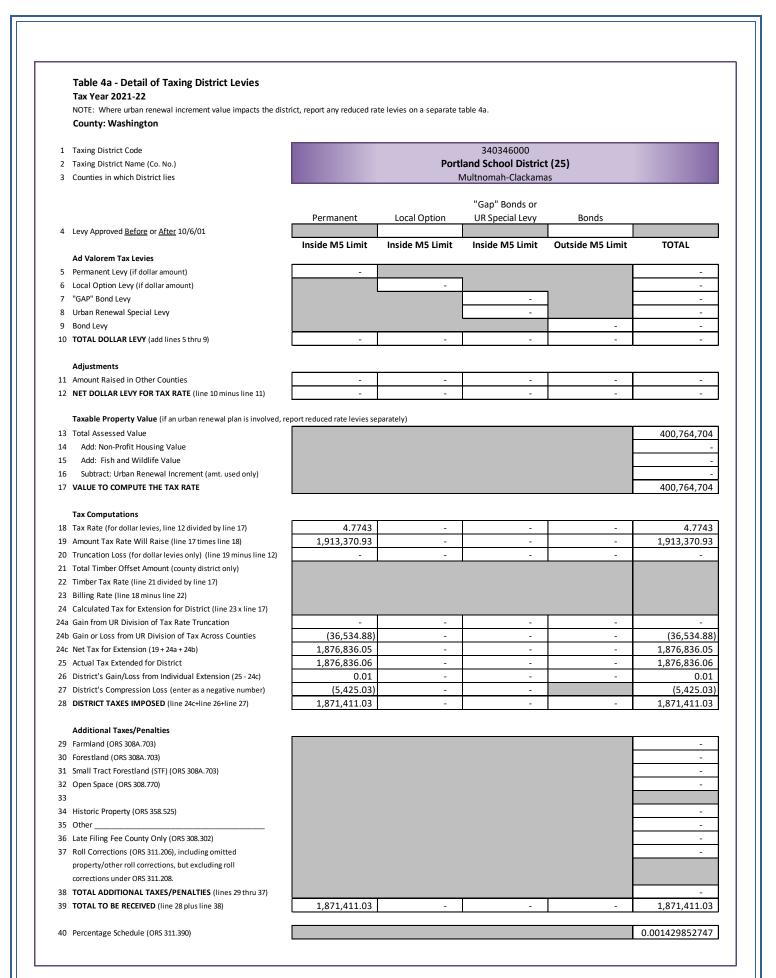


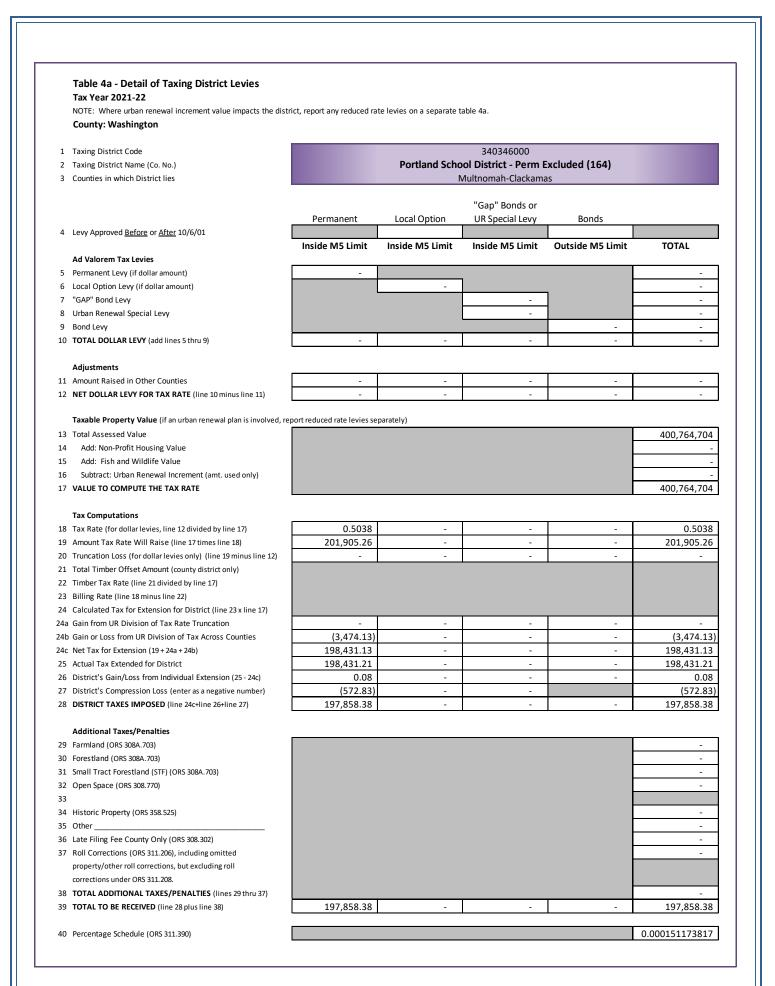


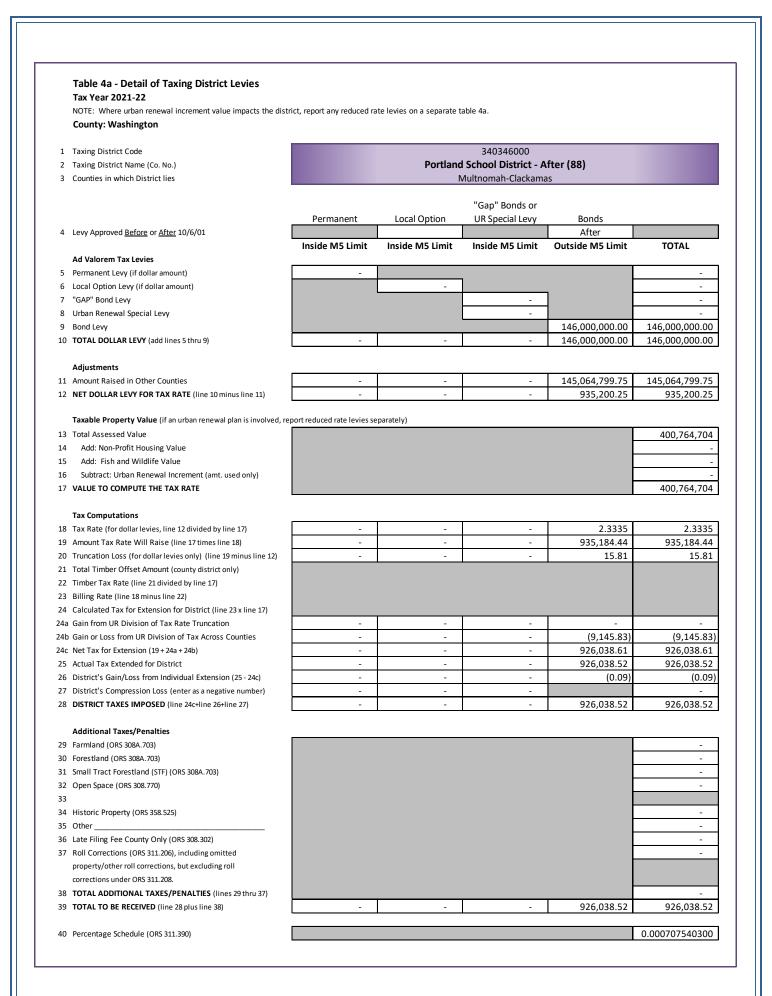


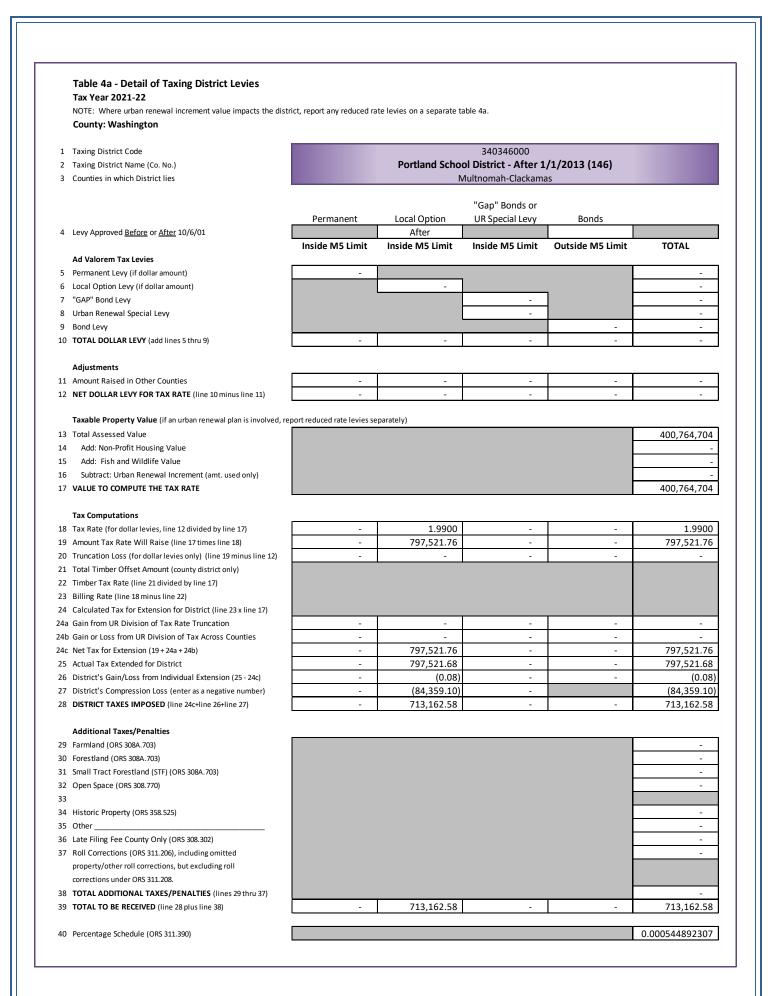


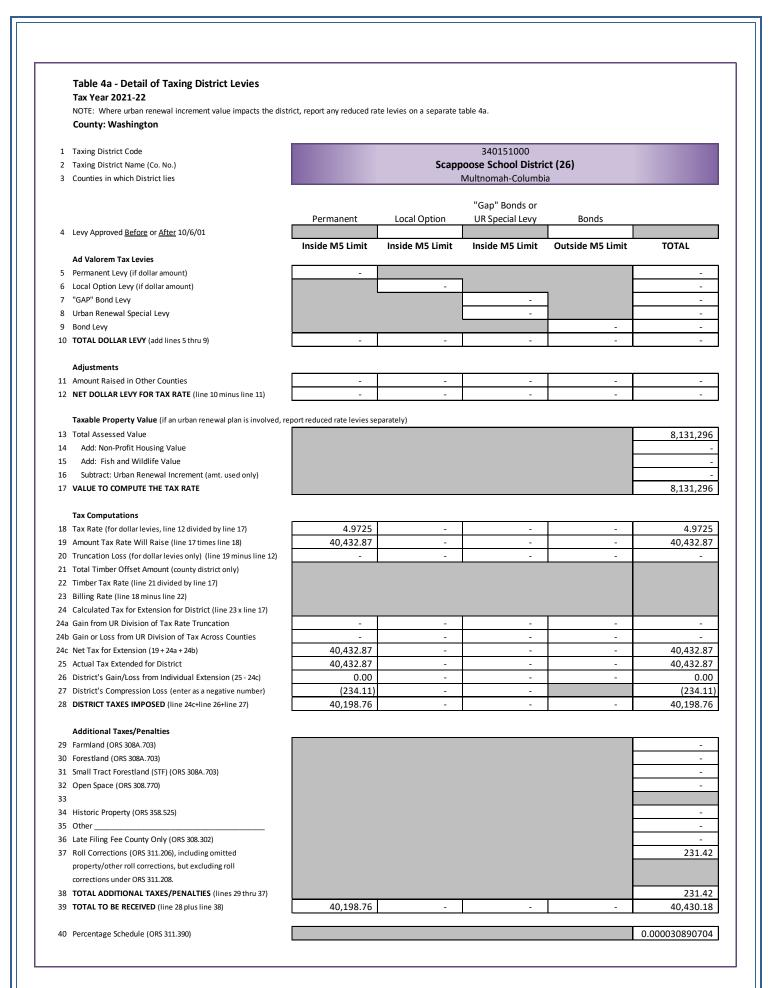


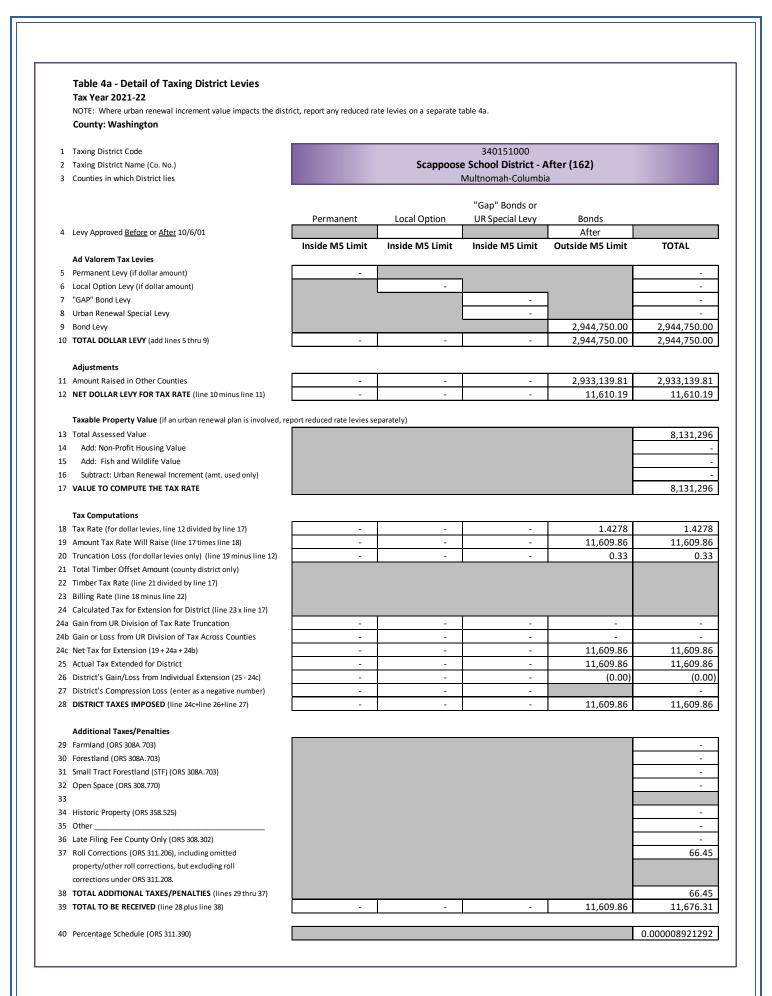


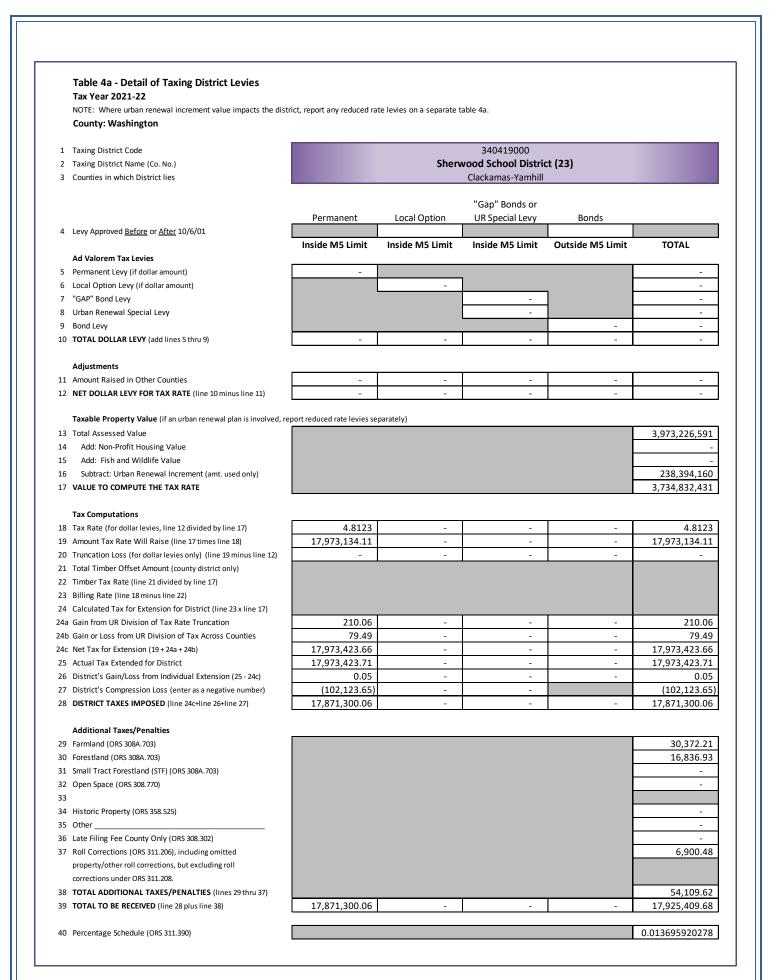


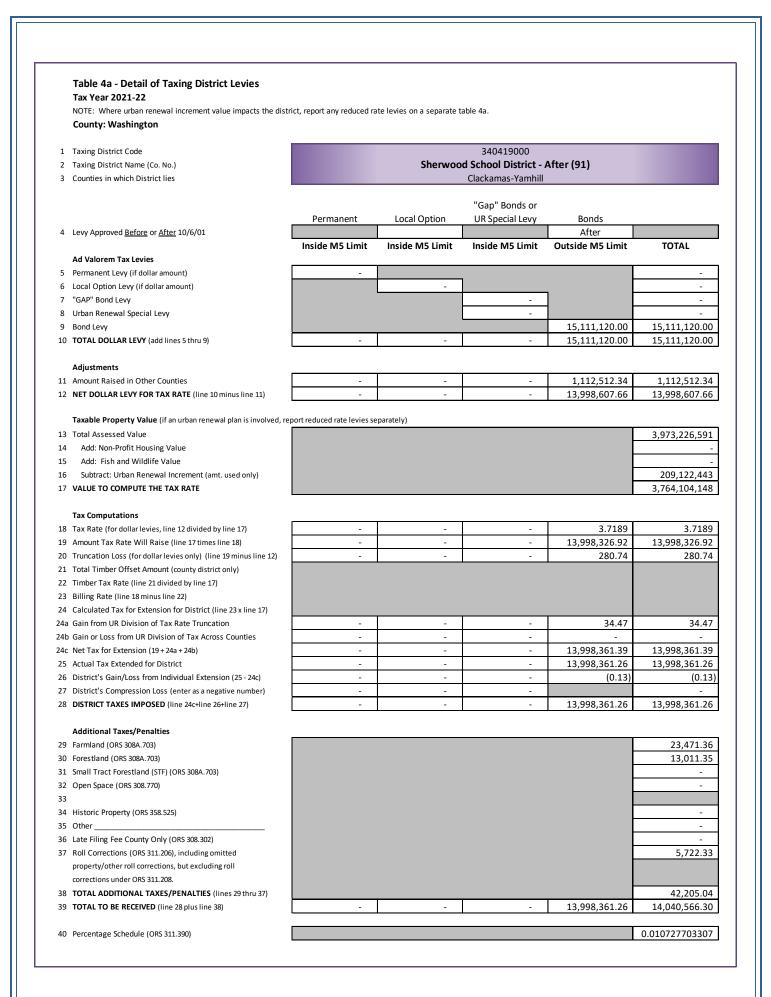


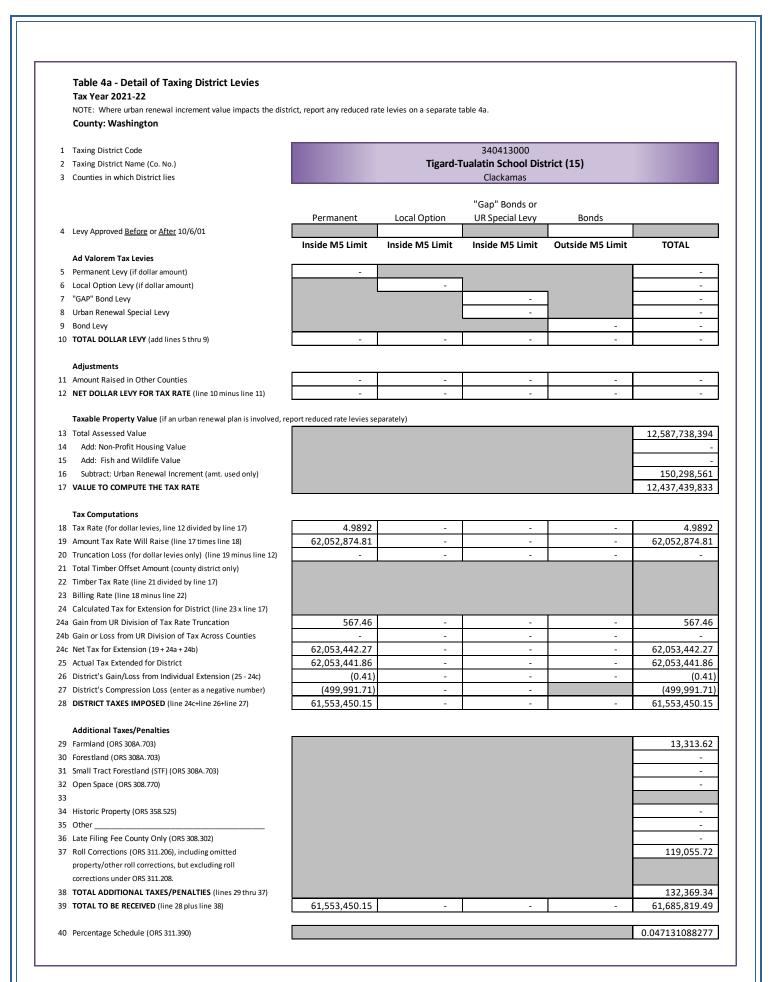


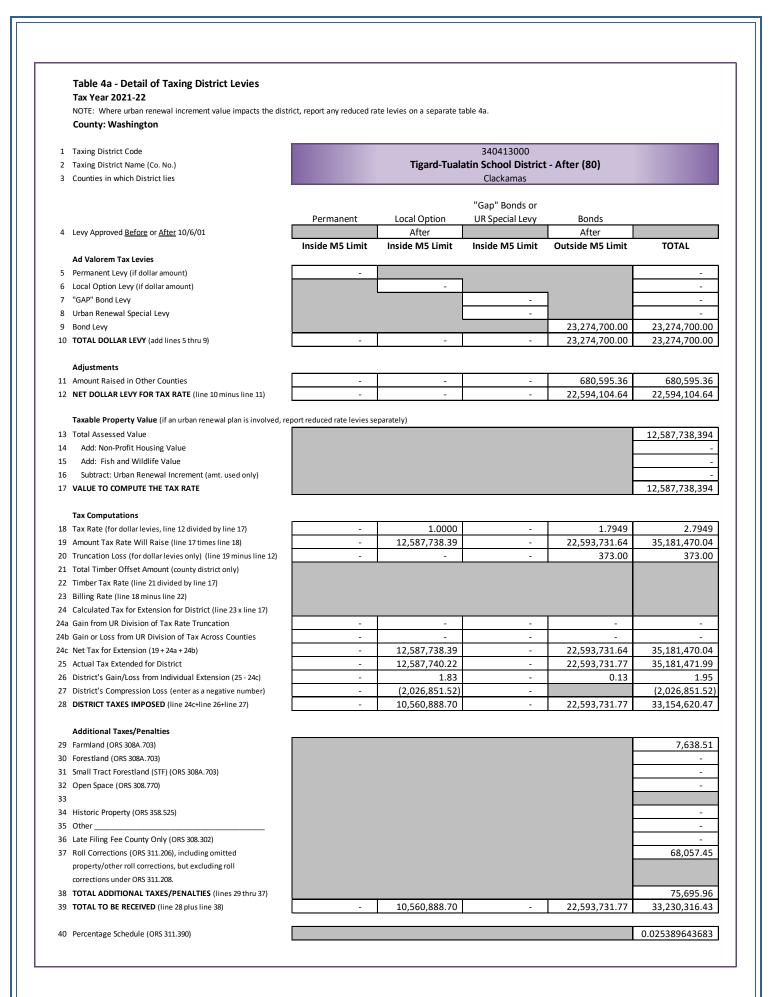


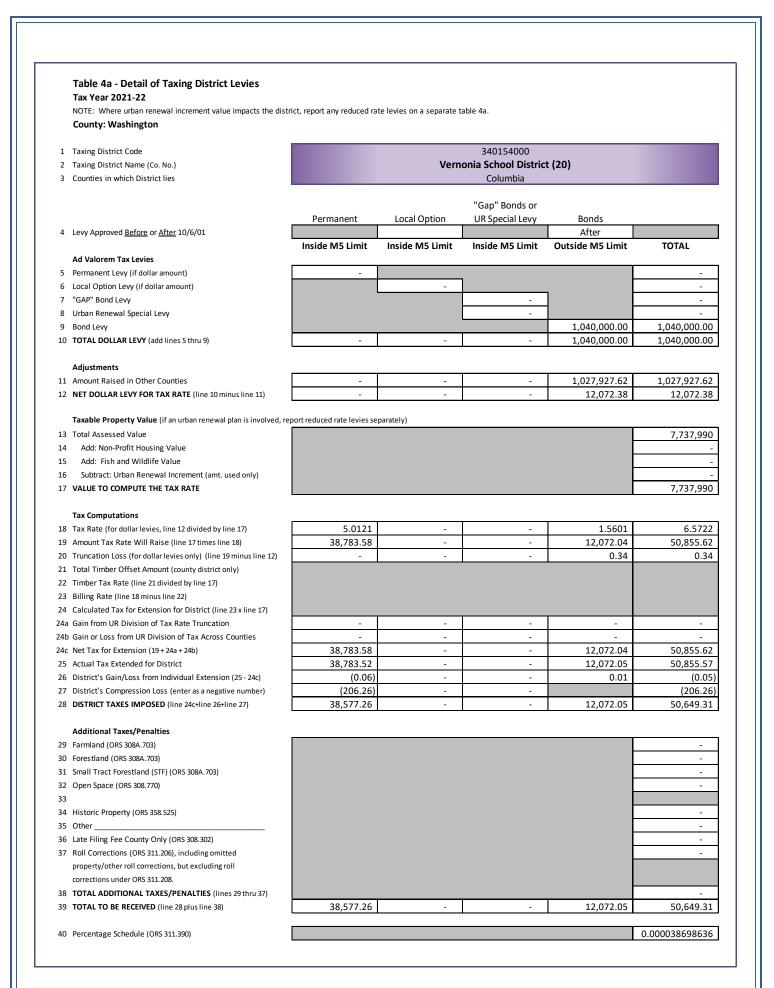


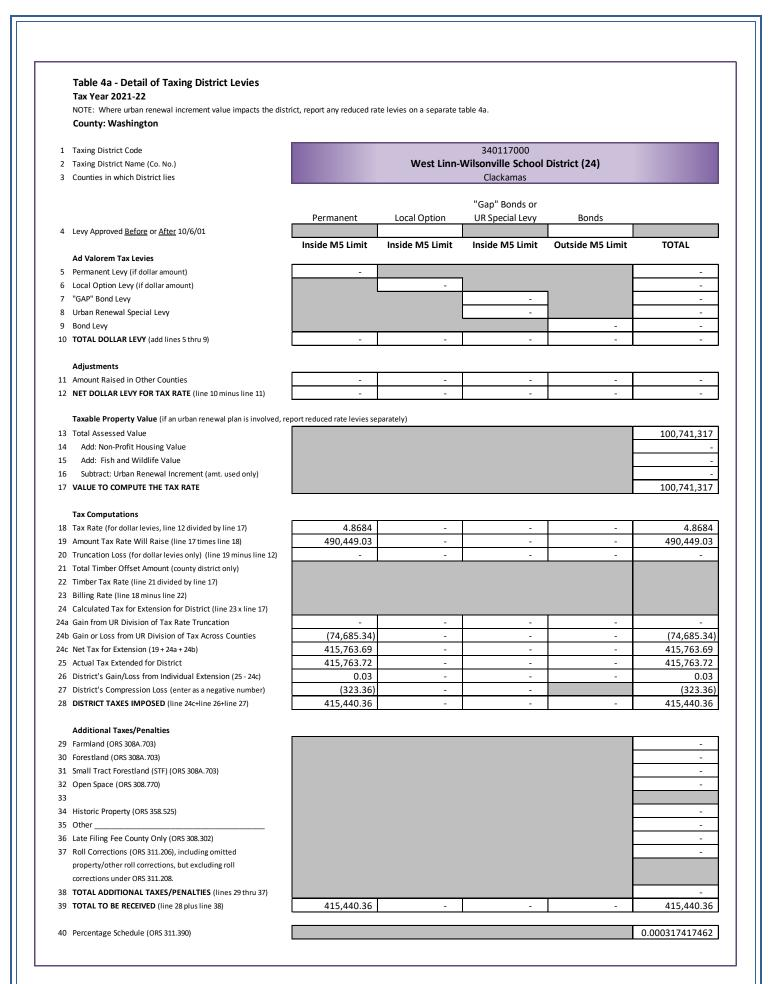




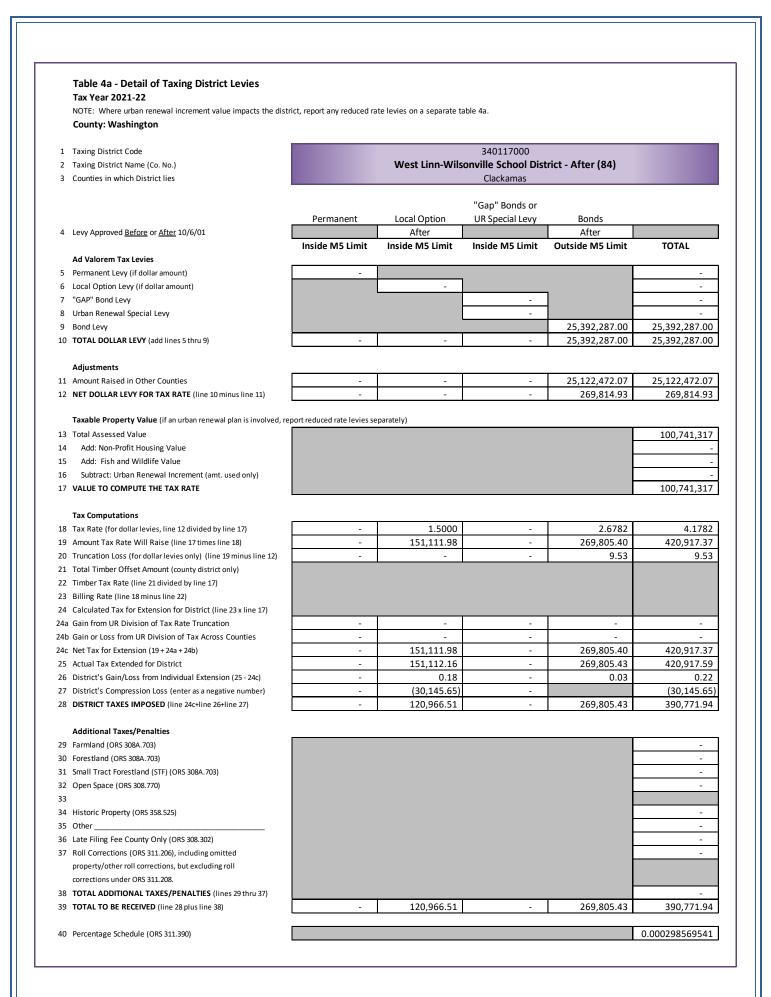




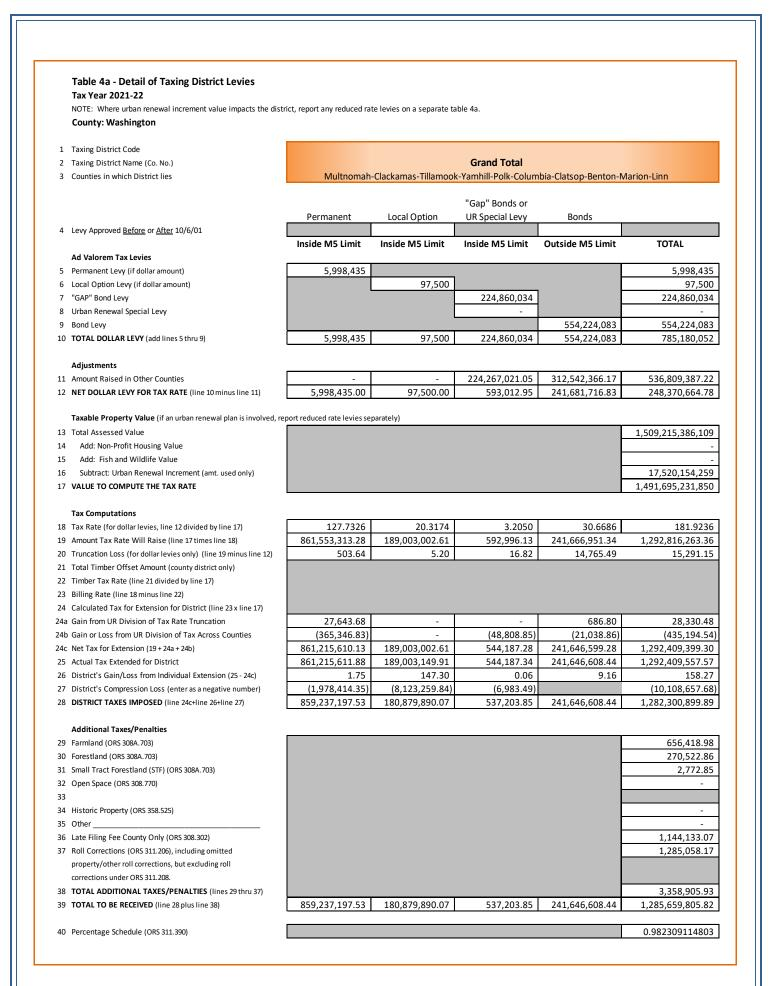




Page 121



Page 122



SAL Table 5 --- Summary of Special Assessments, Fees, and Charges Tax Year 2021-22

County: Washington

District or Assessment Name	(1)	(2)	(3)	(4)	(5)	(9)
(Do not include any assessments shown on Table 4a)	Amount Extended Inside Measure 5 Limits	Amount Extended Outside Measure 5 Limits	Total Extended (1) + (2)	Loss Due To Compression	Amount Imposed (3) - (4)	Percentage Schedule (Optional, see instructions)
DD#7 - Drainage District - #7	3,700.32	00.0	3,700.32	00.0	3,700.32	0.000002827232
JDD - Drainage District - Job's	3,365.00	0.00	3,365.00	108.87	3,256.13	0.000002487848
FP - Service District - Fire Patrol	0.00	189,653.85	189,653.85	0.00	189,653.85	0.000144905141
FPSC - Service District - Fire Patrol	0.00	61,132.50	61,132.50	0.00	61,132.50	0.000046708324
METZP - LID - Metzger Park	158,994.82	0.00	158,994.82	0.00	158,994.82	0.000121480090
MHRF - Fee - Mfd Dwelling	18,890.00	00.00	18,890.00	10.57	18,879.43	0.000014424840
RDMLID - LID - Road Maintenance	28,158.00	0.00	28,158.00	1,439.76	26,718.24	0.000020414088
SDL - Service District - Street Lighting	2,185,490.36	0.00	2,185,490.36	422.87	2,185,067.49	0.001669502158
Banks UR	73,904.24	00.00	73,904.24	00.0	73,904.24	0.000056466580
Beaverton UR	5,580,340.15	0.00	5,580,340.15	0.00	5,580,340.15	0.004263662320
Cornelius UR	127,240.37	0.00	127,240.37	0.00	127,240.37	0.000097218083
Forest Grove UR	550,235.46	00.00	550,235.46	0.00	550,235.46	0.000420407741
Hillsboro UR	7,261,301.76	0.00	7,261,301.76	0.00	7,261,301.76	0.005548002070
Lake Oswego UR	9,581.23	0.00	9,581.23	0.00	9,581.23	0.000007320545
North Plains UR	736,483.90	0.00	736,483.90	0.00	736,483.90	0.000562710976
Portland UR	192,987.50	00.00	192,987.50	1,866.72	191,120.78	0.000146025949
Sherwood UR	3,606,427.27	0.00	3,606,427.27	0.00	3,606,427.27	0.002755492971
Tigard UR	1,804,159.10	0.00	1,804,159.10	0.00	1,804,159.10	0.001378468869
Wilsonville UR	565,877.92	0.00	565,877.92	0.00	565,877.92	0.000432359372
	22,907,137.40	250,786.35	23,157,923.75	3,848.79	23,154,074.96	0.017690885197

x Code	District	School	Government	Unlimited	Total
001.03	Washington County	-	2.9384	0.0675	3.0059
	Hillsboro School District	4.9749	-	2.1321	7.1070
	Metro	-	0.1926	0.3774	0.5700
	NW Regional ESD	0.1538	-	-	0.1538
	Port of Portland	-	0.0701	-	0.0701
	Portland Community College	0.2828	-	0.3803	0.6631
	Tri-Met	-	-	-	-
	Tualatin Soil & Water District	-	0.0825	-	0.0825
	Tualatin Valley Fire & Rescue	-	1.9752	0.1411	2.1163
	Total Tax Rate	5.4115	5.2588	3.0984	13.7687
	Assessed Value	\$1,026,680			
001.04	Washington County	-	2.9384	0.0675	3.0059
002.01	Hillsboro School District	4.9749	-	2.1321	7.1070
	NW Regional ESD	0.1538	-	-	0.1538
	Port of Portland	-	0.0701	-	0.0701
	Portland Community College	0.2828	-	0.3803	0.6631
	Tri-Met	-	-	-	-
	Tualatin Soil & Water District Tualatin Valley Fire & Rescue	-	0.0825	-	0.0825
	Total Tax Rate	5.4115	5.0662	2.7210	13.1987
	Assessed Value	\$66,103,533	5.0002	2.7210	13.1307
		<i>\$</i> 00,100,000			
001.06	Washington County	-	2.9384	0.0675	3.0059
	Hillsboro School District	4.9749		2.1321	7.1070
	NW Regional ESD	0.1538	-	-	0.1538
	Port of Portland	-	0.0701	-	0.0701
	Portland Community College	0.2828	-	0.3803	0.6631
	Tualatin Soil & Water District	-	0.0825	-	0.0825
	Tualatin Valley Fire & Rescue	-	1.9752	0.1411	2.1163
	Total Tax Pate	5 <i>1</i> 115	5 0662	2 7210	12 1007
	Total Tax Rate	5.4115	5.0662	2.7210	13.1987

x Code	District	School	Government	Unlimited	Total
001.07	Washington County	-	2.9384	0.0675	3.0059
	Enhanced Sheriff Patrol	-	1.3165	-	1.3165
	Hillsboro School District	4.9749	-	2.1321	7.1070
	NW Regional ESD	0.1538	-	-	0.1538
	Port of Portland	-	0.0701	-	0.0701
	Portland Community College	0.2828	-	0.3803	0.6631
	Tri-Met	_	-	-	-
	Tualatin Soil & Water District	-	0.0825	-	0.0825
	Tualatin Valley Fire & Rescue	-	1.9752	0.1411	2.1163
	Tualatin Valley Water District	-	_	-	-
	Urban Road Maintenance	-	0.2456	-	0.2456
	Total Tax Rate	5.4115	6.6283	2.7210	14.7608
	Assessed Value	\$47,830			
001.12	Washington County	-	2.8448	0.0675	2.9123
001.12	City of Hillsboro	-	5.2338	-	5.2338
	Clean Water Services	-	-	-	-
	Hillsboro School District	4.7458	-	2.1321	6.8779
	Metro	-	0.1886	0.3774	0.5660
	NW Regional ESD	0.1475	-	-	0.1475
	Port of Portland	-	0.0673	-	0.0673
	Portland Community College	0.2711	-	0.3803	0.6514
	Tri-Met	_	-	-	-
	Tualatin Soil & Water District	-	0.0792	-	0.0792
	Urban Renewal - Hillsboro	-	0.5035	-	0.5035
	Total Tax Rate	5.1644	8.9172	2.9573	17.0389
	Assessed Value	\$2,849,825,158			
001.13	Washington County	-	2.9384	0.0675	3.0059
	Clean Water Services	-	-	-	-
	Enhanced Sheriff Patrol	-	1.3165	-	1.3165
	Hillsboro School District	4.9749	-	2.1321	7.1070
	Metro	-	0.1926	0.3774	0.5700
	NW Regional ESD	0.1538	-	-	0.1538
	Port of Portland	-	0.0701	-	0.0701
	Portland Community College	0.2828	-	0.3803	0.6631
	Tri-Met	-	-	-	-
	Tualatin Soil & Water District	-	0.0825	-	0.0825
	Tualatin Valley Fire & Rescue	-	1.9752	0.1411	2.1163
	Urban Road Maintenance	-	0.2456	-	0.2456
	Total Tax Rate	5.4115	6.8209	3.0984	15.3308

ax Code	District	School	Government	Unlimited	Total
001.15	Washington County	-	2.9384	0.0675	3.0059
	Clean Water Services	-	-	-	-
	Enhanced Sheriff Patrol	-	1.3165	-	1.3165
	Hillsboro School District	4.9749	-	2.1321	7.1070
	Metro	_	0.1926	0.3774	0.5700
	NW Regional ESD	0.1538	-	-	0.1538
	Port of Portland	-	0.0701	-	0.0701
	Portland Community College	0.2828	-	0.3803	0.6631
	Tri-Met	-	-	-	-
	Tualatin Soil & Water District	-	0.0825	-	0.0825
	Tualatin Valley Fire & Rescue		1.9752	0.1411	2.1163
	Urban Road Maintenance	-	0.2456	-	0.2456
	Total Tax Rate	5.4115	6.8209	3.0984	15.3308
	Assessed Value	\$20,000	0.0203	5.0507	13.3300
		<i>\$20,000</i>			
001.16	Washington County	-	2.8448	0.0675	2.9123
001.16	City of Hillsboro	-	5.2338	-	5.2338
	Clean Water Services		5.2550	_	-
	Hillsboro School District	4.7458	-	2.1321	6.8779
				-	
	NW Regional ESD	0.1475			0.1475
	Port of Portland	-	0.0673	-	0.0673
	Portland Community College	0.2711	-	0.3803	0.6514
	Tri-Met	-	-	-	-
	Tualatin Soil & Water District	-	0.0792	-	0.0792
	Tualatin Valley Water District	-	-	-	-
	Urban Renewal - Hillsboro	-	0.4995	-	0.4995
	Total Tax Rate	5.1644	8.7246	2.5799	16.4689
	Assessed Value	\$2,667,200	0./240	2.3799	10.4009
		<i>\$2,007,200</i>			
001.17	Washington County	_	2.8448	0.0675	2.9123
	City of Hillsboro		5.2338	-	5.2338
	Clean Water Services	-	-	-	-
			-		
	Hillsboro School District	4.7458		2.1321	6.8779
	Metro		0.1886	0.3774	0.5660
	NW Regional ESD	0.1475	-	-	0.1475
	Port of Portland	-	0.0673	-	0.0673
	Portland Community College Tri-Met	0.2711	-	0.3803 -	0.6514
	Tualatin Soil & Water District	-	0.0792	-	0.0792
	Tualatin Valley Water District	-	-	-	-
	Urban Renewal - Hillsboro	-	0.5035	-	0.5035
	Total Tax Rate	5.1644	8.9172	2.9573	17.0389
	Assessed Value	\$1,965,539,505			

x Code	District	School	Government	Unlimited	Total
001.19	Washington County	-	2.8448	0.0675	2.9123
-	City of Hillsboro	-	5.2338	-	5.2338
	Hillsboro School District	4.7458	-	2.1321	6.8779
	Metro	-	0.1886	0.3774	0.5660
	NW Regional ESD	0.1475	-	-	0.1475
	Port of Portland	-	0.0673	-	0.0673
	Portland Community College	0.2711	-	0.3803	0.6514
	Tualatin Soil & Water District	-	0.0792	-	0.0792
	Urban Renewal - Hillsboro	-	0.5035	-	0.5035
	Total Tax Rate	5.1644	8.9172	2.9573	17.0389
	Assessed Value	\$141,530			
001.20	Washington County	-	2.9384	0.0675	3.0059
001.20	Hillsboro School District	4.9749	-	2.1321	7.1070
	Metro	-	0.1926	0.3774	0.5700
	NW Regional ESD	0.1538	-	-	0.1538
	Port of Portland	-	0.0701	-	0.0701
	Portland Community College	0.2828	-	0.3803	0.6631
	Tualatin Soil & Water District	-	0.0825	-	0.0825
	Tualatin Valley Fire & Rescue	-	1.9752	0.1411	2.1163
	Total Tax Rate	5.4115	5.2588	3.0984	13.7687
	Assessed Value	\$17,075,574	5.2588	3.0984	13./08/
		\$17,075,574			
001.23	Washington County	-	2.9384	0.0675	3.0059
	Hillsboro School District	4.9749	-	2.1321	7.1070
	NW Regional ESD	0.1538	_	-	0.1538
	Port of Portland	-	0.0701	-	0.0701
	Portland Community College	0.2828	-	0.3803	0.6631
	Tri-Met	-	-	-	-
	Tualatin Soil & Water District	-	0.0825	-	0.0825
	Tualatin Valley Fire & Rescue		1.9752	0.1411	2.1163
	Total Tax Rate	5.4115	5.0662	2.7210	13.1987

x Code	District	School	Government	Unlimited	Total
001.24	Washington County	_	2.9384	0.0675	3.0059
01121	Hillsboro School District	4.9749	-	2.1321	7.1070
	NW Regional ESD	0.1538	_	-	0.1538
	Port of Portland	-	0.0701	_	0.0701
	Portland Community College	0.2828	-	0.3803	0.6631
	Tualatin Soil & Water District	-	0.0825	-	0.0825
	Tualatin Valley Fire & Rescue	-	1.9752	0.1411	2.1163
				0.1111	2.1105
	Total Tax Rate	5.4115	5.0662	2.7210	13.1987
	Assessed Value	\$205,783,907	5.0002	2.7210	13.1987
	Assessed value	<i>\$203,783,907</i>			
001.25	Washington County	-	2.9384	0.0675	3.0059
001.25	Hillsboro School District	4.9749	-	2.1321	7.1070
	NW Regional ESD	0.1538	-	-	0.1538
	Port of Portland	-	0.0701	-	0.0701
	Portland Community College	0.2828	-	0.3803	0.6631
	Tualatin Soil & Water District	-	0.0825	-	0.0825
	Tualatin Valley Fire & Rescue	-	1.9752	0.1411	2.1163
	Total Tax Rate	5.4115	5.0662	2.7210	13.1987
	Assessed Value	\$1,711,605			
01.26	Washington County	-	2.9384	0.0675	3.0059
	Hillsboro School District	4.9749	-	2.1321	7.1070
	NW Regional ESD	0.1538	-	-	0.1538
	Port of Portland	-	0.0701	-	0.0701
	Portland Community College	0.2828	-	0.3803	0.6631
	Tualatin Soil & Water District	-	0.0825	-	0.0825
	Total Tax Rate	5.4115	3.0910	2.5799	11.0824
	Assessed Value	\$10,700	0.0010	_13733	11.0024

x Code	District	School	Government	Unlimited	Total
001.27	Washington County	-	2.9384	0.0675	3.0059
	Clean Water Services	-	-	-	-
	Enhanced Sheriff Patrol	-	1.3165	-	1.3165
	Hillsboro School District	4.9749	-	2.1321	7.1070
	Metro	-	0.1926	0.3774	0.5700
	NW Regional ESD	0.1538	-	-	0.1538
	Port of Portland	-	0.0701	-	0.0701
	Portland Community College	0.2828	-	0.3803	0.6631
	Tri-Met	-	-	-	-
	Tualatin Soil & Water District	-	0.0825	-	0.0825
	Tualatin Valley Fire & Rescue	-	1.9752	0.1411	2.1163
	Tualatin Valley Water District	-	_	-	
	Urban Road Maintenance	_	0.2456	-	0.2456
			0.2150		0.2 100
	Total Tax Rate	5.4115	6.8209	3.0984	15.3308
	Assessed Value	\$2,300,869			
001.28	Washington County	-	2.9384	0.0675	3.0059
001.28	Clean Water Services	-	-	-	-
	Enhanced Sheriff Patrol	-	1.3165	-	1.3165
	Hillsboro School District	4.9749	-	2.1321	7.1070
	Metro	-	0.1926	0.3774	0.5700
	NW Regional ESD	0.1538	-	-	0.1538
	Port of Portland	-	0.0701	-	0.0701
	Portland Community College	0.2828	_	0.3803	0.6631
	Tri-Met	_	-	-	-
	Tualatin Soil & Water District	_	0.0825	-	0.0825
	Tualatin Valley Fire & Rescue	_	1.9752	0.1411	2.1163
	Tualatin Valley Water District	_	-	-	-
	Urban Road Maintenance	_	0.2456	-	0.2456
			0.2+50		0.2430
	Total Tax Rate	5.4115	6.8209	3.0984	15.3308
	Assessed Value	\$178,000	6.8209	3.0984	15.3308
001.34	Washington County	-	2.8448	0.0675	2.9123
JUI.34	City of Hillsboro	_	5.2338	-	5.2338
	Clean Water Services		-	-	-
	Hillsboro School District	4.7458	-	2.1321	6.8779
	Milisboro School District Metro	4.7458	0.1886	0.3774	0.5660
	NW Regional ESD	0.1475	-		0.1475
	-			-	
	Port of Portland	- 0.2711	0.0673	-	0.0673
	Portland Community College	0.2711	-	0.3803	0.6514
	Tri-Met	-	-	-	-
	Tualatin Hills Park & Recreation	-	1.3073	0.2905	1.5978
	Tualatin Soil & Water District	-	0.0792	-	0.0792
	Tualatin Valley Water District	-	-	-	-
	Urban Renewal - Hillsboro	-	0.5035	-	0.5035
	Total Tax Rate	5.1644	10.2245	3.2478	18.6367

ax Code	District	School	Government	Unlimited	Total
001.36	Washington County	-	2.9384	0.0675	3.0059
	Clean Water Services	-	-	-	-
	Enhanced Sheriff Patrol	-	1.3165	-	1.3165
	Hillsboro School District	4.9749	_	2.1321	7.1070
	Metro	-	0.1926	0.3774	0.5700
	NW Regional ESD	0.1538	-	-	0.1538
	Port of Portland	-	0.0701	-	0.0701
	Portland Community College	0.2828	0.0701	0.3803	0.6631
	Tri-Met	0.2020	<u>-</u>	-	-
	Tualatin Hills Park & Recreation		1.3073	0.2905	1.5978
	Tualatin Soil & Water District		0.0825	-	0.0825
	Tualatin Valley Fire & Rescue	_	1.9752	0.1411	2.1163
		-	-	0.1411	-
	Tualatin Valley Water District	-		-	
	Urban Road Maintenance	-	0.2456	-	0.2456
	Total Tax Rate	5.4115	8.1282	3.3889	16.9286
l	Assessed Value	\$129,086,645	1		
001.37	Washington County	-	2.9384	0.0675	3.0059
001.37	Clean Water Services	_	-	-	-
	Enhanced Sheriff Patrol		1.3165	-	1.3165
	Hillsboro School District	4.9749	-	2.1321	7.1070
	Metro	-	0.1926	0.3774	0.5700
	NW Regional ESD	0.1538	-	-	0.1538
	Port of Portland	0.1556	0.0701	-	0.0701
		-	0.0701		
	Portland Community College	0.2828	<u>-</u>	0.3803	0.6631
	Tri-Met				
	Tualatin Hills Park & Recreation	-	1.3073	0.2905	1.5978
	Tualatin Soil & Water District	-	0.0825	-	0.0825
	Tualatin Valley Fire & Rescue	-	1.9752	0.1411	2.1163
	Tualatin Valley Water District	-	-	-	-
	Urban Road Maintenance	-	0.2456	-	0.2456
	Total Tax Rate	5.4115	8.1282	3.3889	16.9286
	Assessed Value	\$310,835,992			
001.38	Washington County	-	2.8448	0.0675	2.9123
	City of Hillsboro	-	5.2338	-	5.2338
	Clean Water Services	-	-	-	-
	Hillsboro School District	4.7458	-	2.1321	6.8779
	Metro	-	0.1886	0.3774	0.5660
	NW Regional ESD	0.1475	-	-	0.1475
	Port of Portland	-	0.0673	-	0.0673
	Portland Community College	0.2711	-	0.3803	0.6514
	Tri-Met	-	-	-	-
	Tualatin Soil & Water District	-	0.0792	-	0.0792
	Tualatin Valley Water District	_	-	-	-
	Urban Road Maintenance	-	0.2456	-	0.2456
	Urban Renewal - Hillsboro	_	0.5035	-	0.5035
	Total Tax Rate	5.1644	9.1628	2.9573	17.2845

ax Code	District	School	Government	Unlimited	Total
001.39	Washington County	-	2.8448	0.0675	2.9123
	City of Hillsboro	-	5.2338	-	5.2338
	Clean Water Services	-	-	-	-
	Hillsboro School District	4.7458	-	2.1321	6.8779
	Metro	-	0.1886	0.3774	0.5660
	NW Regional ESD	0.1475	-	-	0.1475
	Port of Portland	-	0.0673	-	0.0673
	Portland Community College	0.2711	-	0.3803	0.6514
	Tri-Met	-	-	-	-
	Tualatin Hills Park & Recreation	-	1.3073	0.2905	1.5978
	Tualatin Soil & Water District	-	0.0792	-	0.0792
	Urban Renewal - Hillsboro	-	0.5035	-	0.5035
	Total Tax Rate	5.1644	10.2245	3.2478	18.6367
I	Assessed Value	\$37,000			
001.41	Washington County	-	2.9384	0.0675	3.0059
RAILROAD	Hillsboro School District	4.9749	-	2.1321	7.1070
	NW Regional ESD	0.1538	-	-	0.1538
	Port of Portland	-	0.0701	-	0.0701
	Portland Community College	0.2828	-	0.3803	0.6631
	Tualatin Soil & Water District	-	0.0825	-	0.0825
	Total Tax Rate	5.4115	3.0910	2.5799	11.0824
	Assessed Value	\$730,000	3.0310	2.3799	11.0624
	Assessed value	\$750,000			
001.44	Washington County	-	2.9384	0.0675	3.0059
	Hillsboro School District	4.9749	-	2.1321	7.1070
	NW Regional ESD	0.1538	_	-	0.1538
	Port of Portland	-	0.0701	-	0.0701
	Portland Community College	0.2828	-	0.3803	0.6631
	Tri-Met	-	-	-	-
	Tualatin Soil & Water District	-	0.0825	-	0.0825
	Tualatin Valley Fire & Rescue	-	1.9752	0.1411	2.1163
	Tualatin Valley Water District	-	-	-	-
		Image: Constraint of the second sec			
	Total Tax Rate	5.4115	5.0662	2.7210	13.1987
	I Utal Tax Nate	5.4115	5.0002	2.7210	13.190/

x Code	District	School	Government	Unlimited	Total
01.49	Washington County	-	2.5770	0.0675	2.6445
	City of North Plains	-	1.8222	-	1.8222
	Clean Water Services	-	-	-	-
	Hillsboro School District	4.1752	-	2.1321	6.3073
	NW Regional ESD	0.1291	-	-	0.1291
	Port of Portland	-	0.0589	-	0.0589
	Portland Community College	0.2374	-	0.3803	0.6177
	Tualatin Soil & Water District	-	0.0693	-	0.0693
	Tualatin Valley Fire & Rescue	-	1.7300	0.1411	1.8711
	Urban Renewal - North Plains	-	1.8498	-	1.8498
	Total Tax Rate	4.5417	8.1072	2.7210	15.3699
	Assessed Value	\$8,565,010	· · · · · · ·		
001.50	Washington County	-	2.5770	0.0675	2.6445
	City of North Plains	-	1.8222	-	1.8222
	Clean Water Services	-	-	-	-
	Hillsboro School District	4.1752	-	2.1321	6.3073
	NW Regional ESD	0.1291	-	-	0.1291
	Port of Portland	-	0.0589	-	0.0589
	Portland Community College	0.2374	-	0.3803	0.6177
	Tualatin Soil & Water District	-	0.0693	-	0.0693
	Tualatin Valley Fire & Rescue	-	1.7300	0.1411	1.8711
	Urban Renewal - North Plains	-	1.8498	-	1.8498
	Total Tax Rate	4.5417	8.1072	2.7210	15.3699
	Assessed Value	\$25,017,747	0.1072	2.7210	13.3035
01.53	Washington County	-	2.8448	0.0675	2.9123
	City of Hillsboro	-	5.2338	-	5.2338
	Hillsboro School District	4.7458	-	2.1321	6.8779
	Metro	-	0.1886	0.3774	0.5660
	NW Regional ESD	0.1475	-	-	0.1475
	Port of Portland	-	0.0673	-	0.0673
	Portland Community College Tri-Met	0.2711		0.3803	0.6514
	Tualatin Soil & Water District	-	0.0792	-	0.0792
	Urban Renewal - Hillsboro	-	0.5035	-	0.5035
	Total Tax Rate	5.1644	8.9172	2.9573	17.0389

x Code	District	School	Government	Unlimited	Total
01.54	Washington County	_	2.5770	0.0675	2.6445
	City of North Plains	_	1.8222	-	1.8222
	Clean Water Services	-	-	-	-
	Hillsboro School District	4.1752	_	2.1321	6.3073
	NW Regional ESD	0.1291	-		0.1291
	Port of Portland	-	0.0589	-	0.0589
	Portland Community College	0.2374	-	0.3803	0.6177
	Tualatin Soil & Water District	-	0.0693	-	0.0693
	Tualatin Valley Fire & Rescue	-	1.7300	0.1411	1.8711
	Urban Renewal - North Plains	-	1.8498	-	1.8498
	Total Tax Rate	4.5417	8.1072	2.7210	15.3699
	Assessed Value	\$84,756,888			
01.58	Washington County	-	2.8448	0.0675	2.9123
001.00	City of Hillsboro	-	5.2338	-	5.2338
	Clean Water Services	-	-	-	-
	Hillsboro School District	4.7458	-	2.1321	6.8779
	Metro	-	0.1886	0.3774	0.5660
	NW Regional ESD	0.1475	-	-	0.1475
	Port of Portland	-	0.0673	-	0.0673
	Portland Community College	0.2711	-	0.3803	0.6514
	Tualatin Soil & Water District	-	0.0792	-	0.0792
	Tualatin Valley Water District	-	-	-	-
	Urban Renewal - Hillsboro	-	0.5035	-	0.5035
	Total Tax Rate	5.1644	8.9172	2.9573	17.0389
	Assessed Value	\$15,000			
01.61	Washington County	-	2.8448	0.0675	2.9123
01.01	City of Hillsboro		5.2338	-	5.2338
	Clean Water Services		-	-	-
	Hillsboro School District	4.7458	-	2.1321	6.8779
	Metro	-	0.1886	0.3774	0.5660
	NW Regional ESD	0.1475	-	-	0.1475
	Port of Portland	-	0.0673	-	0.1473
	Port of Portland Portland Community College	0.2711	-	0.3803	0.0673
	Tualatin Soil & Water District	-	0.0792		0.0792
	Urban Renewal - Hillsboro	-	0.5035	-	0.5035
					0.3033
	Total Tax Rate	5.1644	8.9172	2.9573	17.0389
	Total Tux nutc	3.1044	0.3172	2.3373	17.0305

x Code	District	School	Government	Unlimited	Total
07.01	Washington County	-	2.8448	0.0675	2.9123
	City of Hillsboro	-	5.2338	-	5.2338
	Clean Water Services	-	-	-	-
	Hillsboro School District	4.7458	-	2.1321	6.8779
	Metro	-	0.1886	0.3774	0.5660
	NW Regional ESD	0.1475	-	-	0.1475
	Port of Portland	-	0.0673	-	0.0673
	Portland Community College	0.2711	-	0.3803	0.6514
	Tri-Met	_	-	-	_
	Tualatin Soil & Water District	-	0.0792	-	0.0792
	Urban Renewal - Hillsboro	-	0.5035	-	0.5035
	Total Tax Rate	5.1644	8.9172	2.9573	17.0389
	Assessed Value	\$5,198,822,628			
07.02	Washington County		2.9384	0.0675	2 0050
007.02	Washington County Cornelius Rural Fire District			-	3.0059
		4.9749	1.0882		1.0882
	Hillsboro School District		-	2.1321	7.1070
	NW Regional ESD Port of Portland	0.1538	0.0701	-	0.1538
			-		0.0701
	Portland Community College Tualatin Soil & Water District	0.2828	- 0.0825	0.3803	0.6631
	Total Tax Rate	5.4115	4.1792	2.5799	12.1706
	Assessed Value	\$89,964,208			
			0.0004	0.0075	2 2252
07.03	Washington County	-	2.9384	0.0675	3.0059
	Forest Grove Rural Fire District	-	1.2766	-	1.2766
	Hillsboro School District	4.9749		2.1321	7.1070
	NW Regional ESD	0.1538		-	0.1538
	Port of Portland Portland Community College		0.0701		0.0701
	Tualatin Soil & Water District	0.2828		0.3803	0.6631
			0.0825	-	0.0825
	Total Tax Rate	5.4115	4.3676	2.5799	12.3590
	iotal lax hate	J.4113	4.3070	2.3/33	12.3390

x Code	District	School	Government	Unlimited	Total
07.04	Washington County	-	2.9384	0.0675	3.0059
	Forest Grove Rural Fire District	-	1.2766	-	1.2766
	Hillsboro School District	4.9749	-	2.1321	7.1070
	NW Regional ESD	0.1538	_	-	0.1538
	Port of Portland	_	0.0701	-	0.0701
	Portland Community College	0.2828	_	0.3803	0.6631
	Tri-Met	_	_	-	-
	Tualatin Soil & Water District	-	0.0825	-	0.0825
	Total Tax Rate	5.4115	4.3676	2.5799	12.3590
	Assessed Value	\$106,560	4.3070	2.3735	12.3350
			2.000	0.0075	2 0050
07.05	Washington County	-	2.9384	0.0675	3.0059
	Gaston Rural Fire District	-	1.7621	-	1.7621
	Hillsboro School District	4.9749	-	2.1321	7.1070
	NW Regional ESD	0.1538	-	-	0.1538
	Port of Portland	-	0.0701	-	0.0701
	Portland Community College Tualatin Soil & Water District	0.2828	- 0.0825	0.3803	0.6631 0.0825
	Total Tax Rate Assessed Value	5.4115 \$0	4.8531	2.5799	12.8445
	Assessed Value	ŲŲ			
07.00	Washington County	-	2 9449	0.0075	2 01 22
07.06	Washington County City of Hillsboro	-	2.8448 5.2338	0.0675 -	2.9123 5.2338
	Clean Water Services	-	-	-	-
	Enhanced Sheriff Patrol	-	- 1.3165	-	1.3165
	Hillsboro School District	4.7458	-	2.1321	6.8779
	Metro	4.7458	0.1886	0.3774	0.5660
	NW Regional ESD	0.1475	-		0.5660
	Port of Portland	- 0.1475	0.0673	-	0.1475
			-		
	Portland Community College	0.2711		0.3803	0.6514
	Tri-Met	-	-	-	-
	Tualatin Soil & Water District	-	0.0792	-	0.0792
	Urban Renewal - Hillsboro	-	0.5035	-	0.5035
	Total Tax Rate	5.1644	10.2337	2.9573	18.3554

Tax Code	District	School	Government	Unlimited	Total
007.08	Washington County	_	2.8448	0.0675	2.9123
007.00	City of Hillsboro		5.2338	-	5.2338
	Clean Water Services		-	_	-
	Enhanced Sheriff Patrol		1.3165	-	1.3165
	Hillsboro School District	4.7458	-	2.1321	6.8779
	Metro	4.7456	0.1886	0.3774	0.5660
			-		
	NW Regional ESD	0.1475		-	0.1475
	Port of Portland		0.0673	-	0.0673
	Portland Community College Tri-Met	0.2711		0.3803	0.6514
	Tualatin Soil & Water District	-	0.0792	-	0.0792
	Urban Renewal - Hillsboro	-	0.5035	-	0.5035
	Urban Road Maintenance	-	0.2456	-	0.2456
			0.2430		0.2430
	Total Tax Rate	5.1644	10.4793	2.9573	18.6010
	Assessed Value	\$320,370			
007.10	Washington County	-	2.9384	0.0675	3.0059
RAILROAD	Hillsboro School District	4.9749	-	2.1321	7.1070
	Metro	-	0.1926	0.3774	0.5700
	NW Regional ESD	0.1538	-	-	0.1538
	Port of Portland	-	0.0701	-	0.0701
	Portland Community College	0.2828	-	0.3803	0.6631
	Tri-Met	-	_	-	-
	Tualatin Soil & Water District		0.0825	-	0.0825
	Total Tax Rate Assessed Value	5.4115 \$857,000	3.2836	2.9573	11.6524
	Assessed value	\$857,000			
007.11	Washington County	-	2.9384	0.0675	3.0059
	Clean Water Services	-	-	-	-
	Cornelius Rural Fire District	-	1.0882	-	1.0882
	Enhanced Sheriff Patrol	-	1.3165	-	1.3165
	Hillsboro School District	4.9749	-	2.1321	7.1070
	Metro	-	0.1926	0.3774	0.5700
	NW Regional ESD	0.1538	-	-	0.1538
	Port of Portland	-	0.0701	-	0.0701
	Portland Community College	0.2828	-	0.3803	0.6631
	Tri-Met	-	-	-	-
	Tualatin Soil & Water District	-	0.0825	-	0.0825
	Urban Road Maintenance	-	0.2456	-	0.2456
	Total Tax Rate	5.4115	5.9339	2.9573	14.3027
	Assessed Value	\$347,310			

x Code	District	School	Government	Unlimited	Total
007.12	Washington County	-	2.9384	0.0675	3.0059
	Hillsboro School District	4.9749	-	2.1321	7.1070
	NW Regional ESD	0.1538	-	-	0.1538
	Port of Portland	-	0.0701	-	0.0701
	Portland Community College	0.2828	-	0.3803	0.6631
	Tri-Met	-	-	-	-
	Tualatin Soil & Water District	-	0.0825	-	0.0825
	Tualatin Valley Fire & Rescue	-	1.9752	0.1411	2.1163
	Total Tax Rate	5.4115	5.0662	2.7210	13.1987
	Assessed Value	\$654,760			
07.13	Washington County	-	2.9384	0.0675	3.0059
-	Banks Rural Fire District	-	2.0531	0.4493	2.5024
	Hillsboro School District	4.9749	-	2.1321	7.1070
	NW Regional ESD	0.1538	_	-	0.1538
	Port of Portland	-	0.0701	-	0.0701
	Portland Community College	0.2828	-	0.3803	0.6631
	Tualatin Soil & Water District	-	0.0825	-	0.0825
	Total Tay Data	F 411F	F 1441	2 0202	13 5040
	Total Tax Rate Assessed Value	5.4115 \$760	5.1441	3.0292	13.5848
		\$700			
07.16	Washington County	-	2.9384	0.0675	3.0059
	Clean Water Services	-	-	-	-
	Enhanced Sheriff Patrol	-	1.3165	-	1.3165
	Hillsboro School District	4.9749	-	2.1321	7.1070
	Metro	-	0.1926	0.3774	0.5700
	NW Regional ESD	0.1538	-	-	0.1538
	Port of Portland	-	0.0701	-	0.0701
	Portland Community College	0.2828	-	0.3803	0.6631
	Tri-Met	-	-	-	-
	Tualatin Soil & Water District	-	0.0825	-	0.0825
	Tualatin Valley Fire & Rescue	-	1.9752	0.1411	2.1163
	Urban Road Maintenance	-	0.2456	-	0.2456
	Total Tax Rate	5.4115	6.8209	3.0984	15.3308
		511215	0.0103		10.0000

x Code	District	School	Government	Unlimited	Total
007.17	Washington County	_	2.9384	0.0675	3.0059
	Enhanced Sheriff Patrol	_	1.3165	-	1.3165
	Hillsboro School District	4.9749	-	2.1321	7.1070
	NW Regional ESD	0.1538	_	-	0.1538
	Port of Portland	_	0.0701	-	0.0701
	Portland Community College	0.2828	-	0.3803	0.6631
	Tri-Met	-	_	-	-
	Tualatin Soil & Water District	_	0.0825	-	0.0825
	Tualatin Valley Fire & Rescue	-	1.9752	0.1411	2.1163
	Urban Road Maintenance	-	0.2456	-	0.2456
	Total Tax Rate	5.4115	6.6283	2.7210	14.7608
	Assessed Value	\$11,700,033			
07.18	Washington County	-	2.9384	0.0675	3.0059
-	Clean Water Services	-	-	-	-
	Cornelius Rural Fire District	-	1.0882	-	1.0882
	Hillsboro School District	4.9749	-	2.1321	7.1070
	Metro	-	0.1926	0.3774	0.5700
	NW Regional ESD	0.1538	-	-	0.1538
	Port of Portland	-	0.0701	-	0.0701
	Portland Community College	0.2828	-	0.3803	0.6631
	Tri-Met	-	-	-	-
	Tualatin Soil & Water District		0.0825	-	0.0825
			0.0025		0.0025
	Total Tax Rate	5.4115	4.3718	2.9573	12.7406
	Assessed Value	\$15,050	4.3716	2.3373	12.7400
		<i>Ş15,050</i>			
07.19	Washington County	_	2.9103	0.0675	2.9778
	City of Cornelius	-	4.4208	-	4.4208
	Clean Water Services	-	-	-	-
	Hillsboro School District	4.9684	_	2.1321	7.1005
	Metro	-	0.1914	0.3774	0.5688
	NW Regional ESD	0.1519	-	-	0.1519
	Port of Portland	-	0.0693	-	0.0693
	Portland Community College	0.2793	-	0.3803	0.6596
	Tri-Met	-	-	-	-
	Tualatin Soil & Water District		0.0815	-	0.0815
	Urban Renewal - Cornelius	-	0.0928	-	0.0928
	Total Tax Rate	5.3996	7.7661	2.9573	16.1230

x Code	District	School	Government	Unlimited	Total
007.20	Washington County	-	2.9384	0.0675	3.0059
	Hillsboro School District	4.9749	_	2.1321	7.1070
	Metro	-	0.1926	0.3774	0.5700
	NW Regional ESD	0.1538	-	-	0.1538
	Port of Portland	-	0.0701	-	0.0701
	Portland Community College	0.2828	-	0.3803	0.6631
	Tri-Met	-	-	-	-
	Tualatin Soil & Water District	_	0.0825	-	0.0825
	Tualatin Valley Fire & Rescue		1.9752	0.1411	2.1163
			1.3732	0.1411	2.1105
	Total Tax Rate	5.4115	5.2588	3.0984	13.7687
	Assessed Value	\$23,741,252			
07.21	Washington County	-	2.9384	0.0675	3.0059
	Clean Water Services	-	-	-	-
	Hillsboro School District	4.9749	-	2.1321	7.1070
	Metro	-	0.1926	0.3774	0.5700
	NW Regional ESD	0.1538	-	-	0.1538
	Port of Portland	-	0.0701	-	0.0701
	Portland Community College	0.2828	-	0.3803	0.6631
	Tri-Met	_	-	-	-
	Tualatin Soil & Water District	_	0.0825	-	0.0825
	Tualatin Valley Fire & Rescue	_	1.9752	0.1411	2.1163
	Total Tax Rate	5.4115	5.2588	3.0984	13.7687
	Assessed Value	\$95,000	J.2300	3.0304	13.7007
07.22	Washington County	-	2.9384	0.0675	3.0059
	Hillsboro School District	4.9749	-	2.1321	7.1070
	NW Regional ESD	0.1538	_	-	0.1538
	Port of Portland	-	0.0701	-	0.0701
	Portland Community College	0.2828	-	0.3803	0.6631
	Tualatin Soil & Water District	-	0.0825	-	0.0825
	Tualatin Valley Fire & Rescue	_	1.9752	0.1411	2.1163
				0.1111	2.1100
	Total Tax Rate	5.4115	5.0662	2.7210	13.1987

x Code	District	School	Government	Unlimited	Total
007.23	Washington County	-	2.9384	0.0675	3.0059
	Cornelius Rural Fire District	-	1.0882	-	1.0882
	Hillsboro School District	4.9749	-	2.1321	7.1070
	Metro	-	0.1926	0.3774	0.5700
	NW Regional ESD	0.1538	-	-	0.1538
	Port of Portland	-	0.0701	-	0.0701
	Portland Community College	0.2828	-	0.3803	0.6631
	Tri-Met	-	-	-	-
	Tualatin Soil & Water District	-	0.0825	-	0.0825
	Total Tax Rate	5.4115	4.3718	2.9573	12.7406
	Assessed Value	\$11,755,590			
		1		T	
007.25	Washington County	-	2.9384	0.0675	3.0059
	Cornelius Rural Fire District	-	1.0882	-	1.0882
	Hillsboro School District	4.9749	-	2.1321	7.1070
	NW Regional ESD	0.1538	-	-	0.1538
	Port of Portland	-	0.0701	-	0.0701
	Portland Community College	0.2828	-	0.3803	0.6631
	Tri-Met Tualatin Soil & Water District	-	- 0.0825	-	- 0.0825
	Total Tax Rate	5.4115	4.1792	2.5799	12.1706
	Assessed Value	\$42,445,026	4.1752	2.3735	12.1700
		<i> </i>			
007.26	Washington County	-	2.9103	0.0675	2.9778
	City of Cornelius	_	4.4208	-	4.4208
	Hillsboro School District	4.9684	-	2.1321	7.1005
	NW Regional ESD	0.1519	-	-	0.1519
	Port of Portland	-	0.0693	-	0.0693
	Portland Community College	0.2793	-	0.3803	0.6596
	Tri-Met	-	-	-	-
	Tualatin Soil & Water District	-	0.0815	-	0.0815
	Urban Renewal - Cornelius	_	0.0916	-	0.0916
	Total Tax Rate	5.3996	7.5735	2.5799	15.5530
		0.0000			10.0000

x Code	District	School	Government	Unlimited	Total
007.27	Washington County	-	2.9384	0.0675	3.0059
	Hillsboro School District	4.9749	-	2.1321	7.1070
	NW Regional ESD	0.1538	_	-	0.1538
	Port of Portland	-	0.0701	_	0.0701
	Portland Community College	0.2828	-	0.3803	0.6631
	Tri-Met	-		-	-
				-	
	Tualatin Soil & Water District		0.0825		0.0825
	Tualatin Valley Fire & Rescue	-	1.9752	0.1411	2.1163
	Total Tax Rate	5.4115	5.0662	2.7210	13.1987
	Assessed Value	\$69,576,345	5.0002	2.7210	13.1307
07.28	Washington County	-	2.9103	0.0675	2.9778
	City of Cornelius		4.4208	-	4.4208
	Hillsboro School District		-	2.1321	
		4.9684	<u> </u>	-	7.1005
	NW Regional ESD	0.1519			0.1519
	Port of Portland	-	0.0693	-	0.0693
	Portland Community College	0.2793	-	0.3803	0.6596
	Tri-Met	-	-	-	-
	Tualatin Soil & Water District Urban Renewal - Cornelius	-	0.0815	-	0.0815 0.0916
	Total Tax Rate	5.3996	7.5735	2.5799	15.5530
	Assessed Value	\$5,000			
07.29	Washington County		2.9103	0.0675	2.9778
	City of Cornelius	-	4.4208	-	4.4208
	Clean Water Services	-	-	-	-
	Hillsboro School District	4.9684	-	2.1321	7.1005
	Metro	-	0.1914	0.3774	0.5688
	NW Regional ESD	0.1519	-	-	0.1519
	Port of Portland	-	0.0693	-	0.0693
	Portland Community College	0.2793	-	0.3803	0.6596
	Tri-Met	-		-	-
	Tualatin Soil & Water District		0.0815	-	0.0815
	Urban Renewal - Cornelius	-	0.0928	-	0.0928
			0.0928		0.0928
	Total Tax Rate	5.3996	7.7661	2.9573	16.1230

x Code	District	School	Government	Unlimited	Total
07.30	Washington County	-	2.8448	0.0675	2.9123
	City of Hillsboro	-	5.2338	-	5.2338
	Hillsboro School District	4.7458	-	2.1321	6.8779
	Metro	-	0.1886	0.3774	0.5660
	NW Regional ESD	0.1475	-	-	0.1475
	Port of Portland	-	0.0673	-	0.0673
	Portland Community College	0.2711	-	0.3803	0.6514
	Tri-Met	-	-	-	-
	Tualatin Soil & Water District	-	0.0792	-	0.0792
	Urban Renewal - Hillsboro	-	0.5035	-	0.5035
	Total Tax Rate	5.1644	8.9172	2.9573	17.0389
	Assessed Value	\$70,267,750	· · · ·	· · · · · ·	
07.31	Washington County	-	2.8448	0.0675	2.9123
	City of Hillsboro	-	5.2338	-	5.2338
	Clean Water Services	-	-	-	-
	Hillsboro School District	4.7458	-	2.1321	6.8779
	NW Regional ESD	0.1475	-	-	0.1475
	Port of Portland	-	0.0673	-	0.0673
	Portland Community College	0.2711	-	0.3803	0.6514
	Tri-Met	-	-	-	-
	Tualatin Soil & Water District	-	0.0792	-	0.0792
	Urban Renewal - Hillsboro	-	0.4995	-	0.4995
	Total Tax Rate	5.1644	8.7246	2.5799	16.4689
	Assessed Value	\$136,848,111			
07.32	Washington County	-	2.9384	0.0675	3.0059
-	Enhanced Sheriff Patrol	-	1.3165	-	1.3165
	Hillsboro School District	4.9749	-	2.1321	7.1070
	Metro	-	0.1926	0.3774	0.5700
	NW Regional ESD	0.1538	-	-	0.1538
	Port of Portland	-	0.0701	-	0.0701
	Portland Community College	0.2828	-	0.3803	0.6631
	Tri-Met	-	-	-	-
	Tualatin Soil & Water District	_	0.0825	-	0.0825
	Tualatin Valley Fire & Rescue		1.9752	0.1411	2.1163
	Urban Road Maintenance		0.2456	-	0.2456
			0.2+30		0.2450
	Total Tax Rate	5.4115	6.8209	3.0984	15.3308

x Code	District	School	Government	Unlimited	Total
007.33	Washington County	-	2.9384	0.0675	3.0059
	Clean Water Services	-	-	-	-
	Enhanced Sheriff Patrol	-	1.3165	-	1.3165
	Hillsboro School District	4.9749	-	2.1321	7.1070
	NW Regional ESD	0.1538	-	_	0.1538
	Port of Portland	-	0.0701	-	0.0701
	Portland Community College	0.2828	-	0.3803	0.6631
	Tri-Met	-	-	-	-
	Tualatin Soil & Water District	-	0.0825	-	0.0825
	Tualatin Valley Fire & Rescue	-	1.9752	0.1411	2.1163
	Urban Road Maintenance	-	0.2456	-	0.2456
	Total Tax Rate	5.4115	6.6283	2.7210	14.7608
	Assessed Value	\$147,300			
07.34	Washington County	-	2.8448	0.0675	2.9123
	City of Hillsboro	-	5.2338	-	5.2338
	Hillsboro School District	4.7458	-	2.1321	6.8779
	NW Regional ESD	0.1475	-	-	0.1475
	Port of Portland	-	0.0673	-	0.0673
	Portland Community College	0.2711	-	0.3803	0.6514
	Tri-Met	-	-	-	-
	Tualatin Soil & Water District	-	0.0792	-	0.0792
	Urban Renewal - Hillsboro	-	0.4995	-	0.4995
	Total Tax Rate	5.1644	8.7246	2.5799	16.4689
	Assessed Value	\$31,920,670			
07.42	Washington County	-	2.8448	0.0675	2.9123
	City of Hillsboro	-	5.2338	-	5.2338
	Clean Water Services	-	-	-	-
	Hillsboro School District	4.7458	-	2.1321	6.8779
	Metro	-	0.1886	0.3774	0.5660
	NW Regional ESD	0.1475	-	-	0.1475
	Port of Portland	-	0.0673	-	0.0673
	Portland Community College	0.2711	-	0.3803	0.6514
	Tri-Met	-	-	-	-
	Tualatin Soil & Water District	_	0.0792	-	0.0792
	Urban Renewal - Hillsboro	-	0.5035	-	0.5035
					0.3033
	Total Tax Rate	5.1644	8.9172	2.9573	17.0389

x Code	District	School	Government	Unlimited	Total
007.44	Washington County	-	2.8688	0.0675	2.9363
••••	Hillsboro School District	4.8046	-	2.1321	6.9367
	Metro	-	0.1896	0.3774	0.5670
	NW Regional ESD	0.1491	-	-	0.1491
	Port of Portland	-	0.0680	-	0.0680
	Portland Community College	0.2741	-	0.3803	0.6544
	Tri-Met	-	-	-	-
	Tualatin Soil & Water District	-	0.0800	-	0.0800
	Tualatin Valley Fire & Rescue	-	1.9645	0.1411	2.1056
	Urban Renewal - Hillsboro	-	0.2716	-	0.2716
	Total Tax Rate	5.2278	5.4425	3.0984	13.7687
	Assessed Value	\$1,320,850			
		1	1		
07.45	Washington County	-	2.8448	0.0675	2.9123
	City of Hillsboro	-	5.2338	-	5.2338
	Clean Water Services	-	-	-	-
	Hillsboro School District	4.7458	-	2.1321	6.8779
	Metro	-	0.1886	0.3774	0.5660
	NW Regional ESD	0.1475	-	-	0.1475
	Port of Portland	-	0.0673	-	0.0673
	Portland Community College	0.2711	-	0.3803	0.6514
	Tri-Met	-	-	-	-
	Tualatin Soil & Water District	-	0.0792	-	0.0792
	Urban Renewal - Hillsboro	-	0.5035	-	0.5035
	Total Tax Rate	5.1644	8.9172	2.9573	17.0389
	Assessed Value	\$835,019,561			
07.46	Washington County	-	2.8688	0.0675	2.9363
	Hillsboro School District	4.8046	-	2.1321	6.9367
	Metro	-	0.1896	0.3774	0.5670
	NW Regional ESD	0.1491	-	-	0.1491
	Port of Portland	-	0.0680	-	0.0680
	Portland Community College	0.2741	-	0.3803	0.6544
	Tualatin Soil & Water District	-	0.0800	-	0.0800
	Tualatin Valley Fire & Rescue	-	1.9645	0.1411	2.1056
	Urban Renewal - Hillsboro	-	0.2716	-	0.2716
	Total Tax Rate	5.2278	5.4425	3.0984	13.7687
I	Assessed Value	\$209,310			

x Code	District	School	Government	Unlimited	Total
007.47	Washington County	-	2.8688	0.0675	2.9363
••••	Hillsboro School District	4.8046		2.1321	6.9367
	NW Regional ESD	0.1491	_	-	0.1491
	Port of Portland	-	0.0680	-	0.0680
	Portland Community College	0.2741	-	0.3803	0.6544
	Tri-Met	-	_	-	-
	Tualatin Soil & Water District	_	0.0800	-	0.0800
	Tualatin Valley Fire & Rescue	-	1.9645	0.1411	2.1056
	Urban Renewal - Hillsboro	-	0.2686	-	0.2686
	Total Tax Rate	5.2278	5.2499	2.7210	13.1987
	Assessed Value	\$4,209,980			
	Westington Co		2.0505	0.0075	2.0252
07.48	Washington County	-	2.8688	0.0675	2.9363
	Hillsboro School District	4.8046	-	2.1321	6.9367
	NW Regional ESD	0.1491	-	-	0.1491
	Port of Portland	-	0.0680	-	0.0680
	Portland Community College	0.2741	-	0.3803	0.6544
	Tualatin Soil & Water District	-	0.0800	-	0.0800
	Tualatin Valley Fire & Rescue Urban Renewal - Hillsboro	-	1.9645	0.1411	2.1056
	Total Tax Rate	5.2278	5.2499	2.7210	13.1987
	Assessed Value	\$90,000	3.2435	2.7210	13.1307
07.49	Washington County	-	2.8448	0.0675	2.9123
	City of Hillsboro	-	5.2338	-	5.2338
	Hillsboro School District	4.7458	-	2.1321	6.8779
	Metro	-	0.1886	0.3774	0.5660
	NW Regional ESD	0.1475	-	-	0.1475
	Port of Portland	-	0.0673	-	0.0673
	Portland Community College	0.2711	-	0.3803	0.6514
	Tri-Met	-	-	-	-
	Tualatin Soil & Water District	-	0.0792	-	0.0792
	Urban Renewal - Hillsboro	-	0.5035	-	0.5035
	Total Tax Rate	5.1644	8.9172	2.9573	17.0389

x Code	District	School	Government	Unlimited	Total
007.50	Washington County	-	2.8448	0.0675	2.9123
	City of Hillsboro	-	5.2338	-	5.2338
	Clean Water Services	-	-	-	-
	Hillsboro School District	4.7458	-	2.1321	6.8779
	NW Regional ESD	0.1475	_	-	0.1475
	Port of Portland	-	0.0673	-	0.0673
	Portland Community College	0.2711	-	0.3803	0.6514
	Tri-Met	-	-	-	-
	Tualatin Soil & Water District	-	0.0792	-	0.0792
	Urban Renewal - Hillsboro	-	0.4995	-	0.4995
			0.1555		0.1555
	Total Tax Rate	5.1644	8.7246	2.5799	16.4689
	Assessed Value	\$61,000	0.7240		2014005
		<i>\$</i> 01,000			
07.52	Washington County	-	2.9103	0.0675	2.9778
	City of Cornelius	-	4.4208	-	4.4208
	Clean Water Services	-	-	-	-
	Hillsboro School District	4.9684	-	2.1321	7.1005
	Metro	-	0.1914	0.3774	0.5688
	NW Regional ESD	0.1519	-	-	0.1519
	Port of Portland	-	0.0693	-	0.0693
	Portland Community College	0.2793	-	0.3803	0.6596
	Tri-Met	-	-	-	-
	Tualatin Soil & Water District	-	0.0815	-	0.0815
	Tualatin Valley Fire & Rescue	-	1.9752	0.1411	2.1163
	Urban Renewal - Cornelius	-	0.0928	-	0.0928
	Total Tax Rate	5.3996	9.7413	3.0984	18.2393
	Assessed Value	\$6,668,500	5.7415	3.0304	10.2353
07.53	Washington County	-	2.8448	0.0675	2.9123
	City of Hillsboro	_	5.2338	-	5.2338
	Hillsboro School District	4.7458	-	2.1321	6.8779
	NW Regional ESD	0.1475	-	-	0.1475
	Port of Portland	-	0.0673	-	0.0673
	Portland Community College	0.2711	-	0.3803	0.6514
	Tualatin Soil & Water District	-	0.0792	-	0.0792
	Urban Renewal - Hillsboro	-	0.4995	-	0.4995
			0.4995		0.4995
	Total Tax Rate	5.1644	8.7246	2.5799	16.4689
	Assessed Value	\$497,660			

x Code	District	School	Government	Unlimited	Total
007.55	Washington County	-	2.9103	0.0675	2.9778
	Clean Water Services	-	-	-	-
	Cornelius Rural Fire District	-	0.4732	-	0.4732
	Enhanced Sheriff Patrol	_	0.6815	-	0.6815
	Hillsboro School District	4.9684	-	2.1321	7.1005
	Metro	-	0.1914	0.3774	0.5688
	NW Regional ESD	0.1519	-	-	0.1519
	Port of Portland	-	0.0693	-	0.0693
			0.0095		
	Portland Community College Tri-Met	0.2793	-	0.3803	0.6596
	Tualatin Soil & Water District	-	0.0815	-	0.0815
	Urban Renewal - Cornelius	-	1.5380	-	1.5380
	Urban Road Maintenance	-	0.0006	-	0.0006
	Total Tax Rate	5.3996	5.9458	2.9573	14.3027
	Assessed Value	\$2,000			
		<i>~_)</i> ,,,,,,,,,,,,,,,,,,,,,,,,,,,,,,,,,,,,			
		1			
007.56	Washington County	-	2.9103	0.0675	2.9778
	City of Cornelius	-	4.4208	-	4.4208
	Clean Water Services	-	-	-	-
	Hillsboro School District	4.9684	-	2.1321	7.1005
	Metro	-	0.1914	0.3774	0.5688
	NW Regional ESD	0.1519	_	-	0.1519
	Port of Portland	-	0.0693	-	0.0693
	Portland Community College	0.2793	-	0.3803	0.6596
	Tualatin Soil & Water District	-	0.0815	-	0.0815
	Urban Renewal - Cornelius	-	0.0928	-	0.0928
	Total Tax Rate	5.3996	7.7661	2.9573	16.1230
	Assessed Value	\$30,008,165			
007.57	Washington County	-	2.9103	0.0675	2.9778
	City of Cornelius	-	4.4208	-	4.4208
	Clean Water Services	-	-	-	-
	Hillsboro School District	4.9684	-	2.1321	7.1005
	Metro	-	0.1914	0.3774	0.5688
	NW Regional ESD	0.1519	-	-	0.1519
	Port of Portland	-	0.0693	-	0.0693
	Portland Community College	0.2793	-		0.6596
				0.3803	
	Tualatin Soil & Water District Urban Renewal - Cornelius	-	0.0815	-	0.0815
	Orban Renewal - Cornenus	-	0.0928	-	0.0928
	Total Tax Rate	5.3996	7.7661	2.9573	16.1230

x Code	District	School	Government	Unlimited	Total
007.59 013.06	Washington County	-	2.8448	0.0675	2.9123
	City of Hillsboro	-	5.2338	-	5.2338
	Clean Water Services	-	_	-	-
	Hillsboro School District	4.7458	_	2.1321	6.8779
	Metro	-	0.1886	0.3774	0.5660
	NW Regional ESD	0.1475	-	-	0.1475
	Port of Portland	-	0.0673	_	0.0673
	Portland Community College	0.2711	-	0.3803	0.6514
	Tualatin Soil & Water District	-	0.0792	-	0.0792
	Urban Renewal - Hillsboro	-	0.5035	-	0.5035
			0.5055		0.3033
	Total Tax Rate	5.1644	8.9172	2.9573	17.0389
	Assessed Value	\$82,000	0.3172	2.5375	17.0305
13.06	Washington County	-	2.8405	0.0675	2.9080
13.00	Banks Rural Fire District	_	2.0059	0.4493	2.4552
	Banks School District		-	1.8386	
		4.7967			6.6353
	City of Banks	-	4.2339	-	4.2339
	Clean Water Services	-	-	-	-
	NW Regional ESD	0.1471	-	-	0.1471
	Port of Portland	-	0.0671	-	0.0671
	Portland Community College	0.2705	-	0.3803	0.6508
	Tualatin Soil & Water District	-	0.0790	-	0.0790
	Urban Renewal - Banks	-	0.4752	-	0.4752
	Total Tax Rate	5.2143	9.7016	2.7357	17.6516
	Assessed Value	\$338,300			
			2 2 4 2 5	0.0575	2 2 2 2 2
13.07	Washington County	-	2.8405	0.0675	2.9080
	Banks Rural Fire District	-	2.0059	0.4493	2.4552
	Banks School District	4.7967	-	1.8386	6.6353
	NW Regional ESD	0.1471	-	-	0.1471
	Port of Portland	-	0.0671	-	0.0671
	Portland Community College	0.2705	-	0.3803	0.6508
	Tualatin Soil & Water District	-	0.0790	-	0.0790
	Urban Renewal - Banks	-	0.3891	-	0.3891
		5.2143	5.3816	2.7357	13.3316
	Total Tax Rate				

x Code	District	School	Government	Unlimited	Total
013.08	Washington County	-	2.8405	0.0675	2.9080
	Banks Rural Fire District	_	2.0059	0.4493	2.4552
	Banks School District	4.7967	_	1.8386	6.6353
	City of Banks	_	4.2339	-	4.2339
	NW Regional ESD	0.1471	-	-	0.1471
	Port of Portland	-	0.0671	-	0.0671
	Portland Community College	0.2705	-	0.3803	0.6508
	Tualatin Soil & Water District	-	0.0790	-	0.0790
	Urban Renewal - Banks	_	0.4752	-	0.4752
	Total Tax Rate	5.2143	9.7016	2.7357	17.6516
	Assessed Value	\$4,783,300			
12 00	Washington County	-	2.8405	0.0675	2.9080
13.03	Washington County Banks Rural Fire District	-	2.8405	0.4493	2.4552
	Banks School District	4.7967	-	1.8386	6.6353
	City of Banks	-	4.2339	-	4.2339
	Clean Water Services	-	-	-	-
	NW Regional ESD	0.1471	-	-	0.1471
	Port of Portland	-	0.0671	-	0.0671
	Portland Community College	0.2705	-	0.3803	0.6508
	Tualatin Soil & Water District	-	0.0790	-	0.0790
	Urban Renewal - Banks	-	0.4752	-	0.4752
			0.000		
	Total Tax Rate	5.2143	9.7016	2.7357	17.6516
	Assessed Value	\$19,020,637			
13.10	Washington County		2.9384	0.0675	3.0059
13.09	Banks School District	5.0152	-	1.8386	6.8538
	NW Regional ESD	0.1538	-	-	0.1538
	Port of Portland	-	0.0701	-	0.0701
	Portland Community College	0.2828	-	0.3803	0.6631
	Tualatin Soil & Water District	-	0.0825	-	0.0825
			0.0025		0.0025
	Total Tax Rate	5.4518	3.0910	2.2864	10.8292

< Code	District	School	Government	Unlimited	Total
)13.11	Washington County	-	2.9384	0.0675	3.0059
	Banks School District	5.0152	-	1.8386	6.8538
	NW Regional ESD	0.1538	-	-	0.1538
	Port of Portland	_	0.0701	-	0.0701
	Portland Community College	0.2828	_	0.3803	0.6631
	Tualatin Soil & Water District	_	0.0825	-	0.0825
	Total Tax Rate	5.4518	3.0910	2.2864	10.8292
	Assessed Value	\$44,523,860	3.0310	2.2004	10.8292
		<i>244,323,000</i>			
13.12	Washington County	-	2.9384	0.0675	3.0059
	Banks School District	5.0152	-	1.8386	6.8538
	Forest Grove Rural Fire District	-	1.2766	-	1.2766
	NW Regional ESD	0.1538		-	0.1538
	Port of Portland	-	0.0701	-	0.0701
	Portland Community College	0.2828	_	0.3803	0.6631
	Tualatin Soil & Water District	-	0.0825	-	0.0825
	Total Tax Rate	5.4518	4.3676	2.2864	12.1058
	Assessed Value	\$75,192,934			
13.13	Washington County	-	2.9384	0.0675	3.0059
	Banks School District	5.0152	-	1.8386	6.8538
	NW Regional ESD	0.1538	-	-	0.1538
	Port of Portland	-	0.0701	-	0.0701
	Portland Community College	0.2828	-	0.3803	0.6631
	Tualatin Soil & Water District	-	0.0825	-	0.0825
	Tualatin Valley Fire & Rescue	-	1.9752	0.1411	2.1163
	Total Tax Rate	5.4518	5.0662	2.4275	12.9455

x Code	District	School	Government	Unlimited	Total
013.14	Washington County	-	2.9384	0.0675	3.0059
	Banks Rural Fire District	-	2.0531	0.4493	2.5024
	Banks School District	5.0152	-	1.8386	6.8538
	NW Regional ESD	0.1538	-	-	0.1538
	Port of Portland	-	0.0701	-	0.0701
	Portland Community College	0.2828	-	0.3803	0.6631
	Tualatin Soil & Water District	-	0.0825	-	0.0825
	Total Tax Rate	5.4518	5.1441	2.7357	13.3316
	Assessed Value	\$178,024,470			
13.15	Washington County	-	2.9384	0.0675	3.0059
-	Banks Rural Fire District	-	2.0531	0.4493	2.5024
	Banks School District	5.0152	-	1.8386	6.8538
	NW Regional ESD	0.1538	-	-	0.1538
	Port of Portland	_	0.0701	-	0.0701
	Portland Community College	0.2828	_	0.3803	0.6631
	Tualatin Soil & Water District	-	0.0825	-	0.0825
	Total Tax Rate	5.4518	5.1441	2.7357	13.3316
	Assessed Value	\$253,609,206	3.141	2.7337	15.5510
		<i>\$233,003,200</i>			
13.16	Washington County	-	2.9384	0.0675	3.0059
	Banks School District	5.0152	-	1.8386	6.8538
	Forest Grove Rural Fire District	-	1.2766	-	1.2766
	NW Regional ESD	0.1538	-	-	0.1538
	Port of Portland	-	0.0701	-	0.0701
	Portland Community College	0.2828	-	0.3803	0.6631
	Tualatin Soil & Water District	-	0.0825	-	0.0825
	Total Tay Data	E 4560	4.2676	3.3064	43.4050
	Total Tax Rate	5.4518	4.3676	2.2864	12.1058

ax Code	District	School	Government	Unlimited	Total
013.17	Washington County	-	2.9384	0.0675	3.0059
	Banks School District	5.0152	_	1.8386	6.8538
	Cornelius Rural Fire District	-	1.0882	-	1.0882
	NW Regional ESD	0.1538	-	-	0.1538
	Port of Portland	-	0.0701	-	0.0701
	Portland Community College	0.2828	-	0.3803	0.6631
	Tri-Met	_	-	-	-
	Tualatin Soil & Water District	-	0.0825	-	0.0825
	Total Tax Rate	5.4518	4.1792	2.2864	11.9174
I	Assessed Value	\$28,430	4.1752	2.2004	11.5174
		<i>~~0,~00</i>			
013.19	Washington County	-	2.8405	0.0675	2.9080
	Banks Rural Fire District	-	2.0059	0.4493	2.4552
	Banks School District	4.7967	-	1.8386	6.6353
	City of Banks	-	4.2339	-	4.2339
	NW Regional ESD	0.1471	-	-	0.1471
	Port of Portland	-	0.0671	-	0.0671
	Portland Community College	0.2705	_	0.3803	0.6508
	Tualatin Soil & Water District	-	0.0790	-	0.0790
	Urban Renewal - Banks	_	0.4752	-	0.4752
	T T	E 24.42	0.704.0	0 7057	47.0540
	Total Tax Rate	5.2143	9.7016	2.7357	17.6516
	Assessed Value	\$5,534,853			
			0.0177	0.00	
013.20	Washington County	-	2.8405	0.0675	2.9080
AILROAD	Banks School District	4.7967	-	1.8386	6.6353
	City of Banks	-	4.2339	-	4.2339
	Clean Water Services	-	-	-	-
	NW Regional ESD	0.1471	-	-	0.1471
	Port of Portland	-	0.0671	-	0.0671
	Portland Community College	0.2705	-	0.3803	0.6508
	Tualatin Soil & Water District	-	0.0790	-	0.0790
	Urban Renewal - Banks	-	0.4280	-	0.4280
		5.2143	7.6485	2.2864	15.1492

x Code	District	School	Government	Unlimited	Total
013.21	Washington County	-	2.9384	0.0675	3.0059
	Banks School District	5.0152		1.8386	6.8538
	Forest Grove Rural Fire District	-	1.2766	-	1.2766
	NW Regional ESD	0.1538		-	0.1538
	Port of Portland	-	0.0701	_	0.0701
	Portland Community College	0.2828	-	0.3803	0.6631
	Tri-Met	-	-	-	-
	Tualatin Soil & Water District	-	0.0825	-	0.0825
	Total Tax Rate	5.4518	4.3676	2.2864	12.1058
	Assessed Value	\$4,750,940			
13.25	Washington County	-	2.8405	0.0675	2.9080
	Banks Rural Fire District	-	2.0059	0.4493	2.4552
	Banks School District	4.7967	-	1.8386	6.6353
	City of Banks	-	4.2339	-	4.2339
	Clean Water Services	-	-	-	-
	NW Regional ESD	0.1471	-	-	0.1471
	Port of Portland	-	0.0671	-	0.0671
	Portland Community College	0.2705	-	0.3803	0.6508
	Tualatin Soil & Water District	-	0.0790	-	0.0790
	Urban Renewal - Banks	-	0.4752	-	0.4752
	Total Tax Rate	5.2143	9.7016	2.7357	17.6516
	Assessed Value	\$125,260,905			
15.01	Washington County		2.9384	0.0675	3.0059
	Forest Grove School District	4.9142	-	2.1725	7.0867
	NW Regional ESD	0.1538	-	-	0.1538
	Port of Portland	-	0.0701	-	0.0701
	Portland Community College	0.2828	-	0.3803	0.6631
	Tualatin Soil & Water District	-	0.0825	-	0.0825
		5.3508	3.0910	2.6203	11.0621
	Total Tax Rate				

x Code	District	School	Government	Unlimited	Total
015.02	Washington County	-	2.9384	0.0675	3.0059
	Forest Grove School District	4.9142	-	2.1725	7.0867
	NW Regional ESD	0.1538	-	-	0.1538
	Port of Portland	-	0.0701	-	0.0701
	Portland Community College	0.2828	-	0.3803	0.6631
	Tualatin Soil & Water District	-	0.0825	-	0.0825
	Total Tax Rate	5.3508	3.0910	2.6203	11.0621
	Assessed Value	\$19,537,850	5.0910	2.0205	11.0021
		<i>413,337,030</i>			
15.03	Washington County	-	2.9384	0.0675	3.0059
	Forest Grove Rural Fire District	-	1.2766	-	1.2766
	Forest Grove School District	4.9142	-	2.1725	7.0867
	NW Regional ESD	0.1538	-	-	0.1538
	Port of Portland	-	0.0701	-	0.0701
	Portland Community College	0.2828	-	0.3803	0.6631
	Tualatin Soil & Water District	-	0.0825	-	0.0825
	Total Tax Rate	5.3508	4.3676	2.6203	12.3387
	Assessed Value	\$342,076,213	4.3070	2.0205	12.5567
		<i>\\</i>			
15.04	Washington County	-	2.9384	0.0675	3.0059
	Clean Water Services	-	-	-	-
	Cornelius Rural Fire District	-	1.0882	-	1.0882
	Forest Grove School District	4.9142	-	2.1725	7.0867
	Metro	-	0.1926	0.3774	0.5700
	NW Regional ESD	0.1538	-	-	0.1538
	Port of Portland	-	0.0701	-	0.0701
	Portland Community College	0.2828	-	0.3803	0.6631
	Tri-Met	-	-	-	-
	Tualatin Soil & Water District		0.0825	-	0.0825
	Total Tax Rate	5.3508	4.3718	2.9977	12.7203

x Code	District	School	Government	Unlimited	Total
015.05	Washington County	-	2.9384	0.0675	3.0059
	Cornelius Rural Fire District	-	1.0882	-	1.0882
	Forest Grove School District	4.9142	-	2.1725	7.0867
	NW Regional ESD	0.1538	-	-	0.1538
	Port of Portland	_	0.0701	-	0.0701
	Portland Community College	0.2828	-	0.3803	0.6631
	Tualatin Soil & Water District	-	0.0825	-	0.0825
	Total Tax Rate Assessed Value	5.3508 \$32,284,618	4.1792	2.6203	12.1503
		<i>\$52,204,010</i>			
15.06	Washington County	-	2.9384	0.0675	3.0059
	Forest Grove School District	4.9142	-	2.1725	7.0867
	Gaston Rural Fire District	-	1.7621	-	1.7621
	NW Regional ESD	0.1538	-	-	0.1538
	Port of Portland	-	0.0701	-	0.0701
	Portland Community College	0.2828	-	0.3803	0.6631
	Tualatin Soil & Water District		0.0825	-	0.0825
	Total Tax Rate Assessed Value	5.3508 \$45,933,893	4.8531	2.6203	12.8242
		<i>\$</i> 7 3,333,653			
45.07	Machington County		2.0284	0.0075	2.0050
15.07	Washington County Banks Rural Fire District		2.9384 2.0531	0.0675 0.4493	3.0059 2.5024
	Forest Grove School District	4.9142	-	2.1725	7.0867
	NW Regional ESD	0.1538	-	-	0.1538
	Port of Portland	-	0.0701	-	0.0701
	Portland Community College	0.2828	-	0.3803	0.6631
	Tualatin Soil & Water District	-	0.0825	-	0.0825
	Total Tax Rate	5.3508	5.1441	3.0696	13.5645
	Assessed Value	\$4,912,985			

x Code	District	School	Government	Unlimited	Total
015.08	Washington County	-	2.9103	0.0675	2.9778
	City of Cornelius	-	4.4208	-	4.4208
	Forest Grove School District	4.8248		2.1725	6.9973
	NW Regional ESD	0.1519	-	-	0.1519
	Port of Portland	-	0.0693	_	0.0693
	Portland Community College	0.2793	-	0.3803	0.6596
	Tri-Met	-	-	-	-
	Tualatin Soil & Water District		0.0815	-	0.0815
	Urban Renewal - Cornelius	-	0.1745	-	0.1745
			0.1745		0.1743
	Total Tax Rate	5.2560	7.6564	2.6203	15.5327
	Assessed Value	\$45,298,513			
015.09	Washington County	-	2.9384	0.0675	3.0059
	Enhanced Sheriff Patrol	-	1.3165	-	1.3165
	Forest Grove Rural Fire District	-	1.2766	-	1.2766
	Forest Grove School District	4.9142		2.1725	7.0867
	Metro	_	0.1926	0.3774	0.5700
	NW Regional ESD	0.1538	-	-	0.1538
	Port of Portland	0.1556	0.0701	-	0.0701
	Portland Community College	0.2828	-	0.3803	0.6631
	Tri-Met	-	-	-	-
	Tualatin Soil & Water District	-		-	
			0.0825		0.0825
	Urban Road Maintenance	-	0.2456	-	0.2456
	Total Tax Rate	5.3508	6.1223	2.9977	14.4708
	Assessed Value	\$2,765,030	· · ·		
015.10	Washington County	-	2.9384	0.0675	3.0059
	Clean Water Services	-	-	-	-
	Forest Grove Rural Fire District	-	1.2766	-	1.2766
	Forest Grove School District	4.9142	-	2.1725	7.0867
	Metro	-	0.1926	0.3774	0.5700
	NW Regional ESD	0.1538	-	-	0.1538
	Port of Portland	-	0.0701	-	0.0701
	Portland Community College	0.2828	-	0.3803	0.6631
	Tri-Met	-	-	-	-
	Tualatin Soil & Water District	-	0.0825	-	0.0825
	Table Tay Date	F 0500	4.5000	3 0077	40.000
	Total Tax Rate	5.3508	4.5602	2.9977	12.9087

x Code	District	School	Government	Unlimited	Total
)15.11	Washington County	_	2.9384	0.0675	3.0059
015.11	Clean Water Services	-	-	-	-
	Cornelius Rural Fire District	-	1.0882	-	1.0882
	Enhanced Sheriff Patrol	-	1.3165	-	1.3165
	Forest Grove School District	4.9142	-	2.1725	7.0867
	Metro	-	0.1926	0.3774	0.5700
	NW Regional ESD	0.1538	-	-	0.1538
	Port of Portland	-	0.0701	-	0.0701
	Portland Community College Tri-Met	0.2828	-	0.3803	0.6631
	Tualatin Soil & Water District	-	0.0825	-	0.0825
	Urban Road Maintenance	-	0.2456	-	0.2456
			0.2430	-	0.2430
	Total Tax Rate	5.3508	5.9339	2.9977	14.2824
	Assessed Value	\$72,020			
15.12	Washington County	-	2.9103	0.0675	2.9778
	City of Cornelius	-	4.4208	-	4.4208
	Clean Water Services	_	-	-	-
	Forest Grove School District	4.8248	_	2.1725	6.9973
	Metro	-	0.1914	0.3774	0.5688
	NW Regional ESD	0.1519	-	-	0.1519
	Port of Portland	-	0.0693	-	0.0693
			0.0095		
	Portland Community College	0.2793		0.3803	0.6596
	Tri-Met	-	-	-	-
	Tualatin Soil & Water District	-	0.0815	-	0.0815
	Urban Renewal - Cornelius	-	0.1757	-	0.1757
	Total Tax Rate	5.2560	7.8490	2.9977	16.1027
	Assessed Value	\$347,748,245			
15.13	Washington County	-	2.8847	0.0675	2.9522
	City of Forest Grove	-	5.4609	-	5.4609
	Clean Water Services	-	-	-	-
	Forest Grove School District	4.7968	-	2.1725	6.9693
	NW Regional ESD	0.1502	-	-	0.1502
	Port of Portland	-	0.0685	-	0.0685
	Portland Community College Tri-Met	0.2761	-	0.3803 -	0.6564
	Tualatin Soil & Water District	-	0.0806	-	0.0806
	Urban Renewal - Forest Grove	-	0.2794	-	0.2794
	Total Tax Rate	5.2231	8.7741	2.6203	16.6175

x Code	District	School	Government	Unlimited	Total
015.14	Washington County	-	2.9384	0.0675	3.0059
	Enhanced Sheriff Patrol	-	1.3165	-	1.3165
	Forest Grove Rural Fire District	_	1.2766	-	1.2766
	Forest Grove School District	4.9142	-	2.1725	7.0867
	NW Regional ESD	0.1538	-	-	0.1538
	Port of Portland	_	0.0701	-	0.0701
	Portland Community College	0.2828	_	0.3803	0.6631
	Tualatin Soil & Water District	_	0.0825	-	0.0825
	Urban Road Maintenance	_	0.2456	-	0.2456
	Total Tax Rate Assessed Value	5.3508 <i>\$2,336,830</i>	5.9297	2.6203	13.9008
		, ,			
015.15	Washington County	-	2.9384	0.0675	3.0059
013.13	Forest Grove Rural Fire District	-	1.2766	-	1.2766
	Forest Grove School District	4.9142	-	- 2.1725	7.0867
	Metro	4.9142	0.1926	0.3774	0.5700
	NW Regional ESD	0.1538	-	-	0.1538
		0.1556		-	
	Port of Portland		0.0701		0.0701
	Portland Community College Tualatin Soil & Water District	0.2828	- 0.0825	0.3803	0.6631 0.0825
	Total Tax Rate	5.3508	4.5602	2.9977	12.9087
	Assessed Value	\$1,577,100	4.3002	2.5517	12.5007
015.16	Washington County	-	2.9384	0.0675	3.0059
	Cornelius Rural Fire District	-	1.0882	-	1.0882
	Enhanced Sheriff Patrol	-	1.3165	-	1.3165
	Forest Grove School District	4.9142	-	2.1725	7.0867
	NW Regional ESD	0.1538	-	-	0.1538
	Port of Portland	-	0.0701	-	0.0701
	Portland Community College	0.2828	-	0.3803	0.6631
	Tri-Met	-	-	-	-
	Tualatin Soil & Water District	-	0.0825	-	0.0825
	Urban Road Maintenance		0.2456	-	0.2456

15.17	Washington County Forest Grove Rural Fire District Forest Grove School District	- -	2.9384	0.0675	3.0059
	Forest Grove Rural Fire District Forest Grove School District	-			2.00.22
-	Forest Grove School District		1.2766	-	1.2766
-		4.9142		2.1725	7.0867
-	Metro	-	0.1926	0.3774	0.5700
-	NW Regional ESD	0.1538	-	-	0.1538
-	Port of Portland	-	0.0701	-	0.0701
-	Portland Community College	0.2828	-	0.3803	0.6631
	Tri-Met	-	-	-	-
	Tualatin Soil & Water District	-	0.0825	-	0.0825
-			0.082.5	-	0.0825
L	Total Tax Rate	5.3508	4.5602	2.9977	12.9087
	Assessed Value	\$2,485,203			
15.18	Washington County	-	2.8847	0.0675	2.9522
	City of Forest Grove	-	5.4609	-	5.4609
	Clean Water Services	-	-	-	-
	Forest Grove School District	4.7968	_	2.1725	6.9693
-	Metro	-	0.1903	0.3774	0.5677
	NW Regional ESD	0.1502	-	-	0.1502
-	Port of Portland	-	0.0685	-	0.1302
-			-		
-	Portland Community College	0.2761		0.3803	0.6564
	Tri-Met	-	-	-	-
	Tualatin Soil & Water District	-	0.0806	-	0.0806
	Urban Renewal - Forest Grove	-	0.2817	-	0.2817
	Total Tax Rate	5.2231	8.9667	2.9977	17.1875
	Assessed Value	\$172,650,639			
15.19	Washington County	-	2.8847	0.0675	2.9522
	City of Forest Grove	-	5.4609	-	5.4609
	Clean Water Services	-	-	-	-
	Forest Grove School District	4.7968	-	2.1725	6.9693
	Metro	4.7908	0.1903	0.3774	0.5677
-	NW Regional ESD	0.1502	-	-	0.1502
	Port of Portland	-	0.0685	-	0.1502
ŀ			-		
-	Portland Community College	0.2761		0.3803	0.6564
-	Tri-Met	-	-	-	-
	Tualatin Soil & Water District	-	0.0806	-	0.0806
	Urban Renewal - Forest Grove	-	0.2817	-	0.2817
	Total Tax Rate	5.2231	8.9667	2.9977	17.1875

x Code	District	School	Government	Unlimited	Total
015.20	Washington County	-	2.9384	0.0675	3.0059
	Clean Water Services	_	-	-	-
	Enhanced Sheriff Patrol	_	1.3165	-	1.3165
	Forest Grove Rural Fire District		1.2766	_	1.2766
	Forest Grove School District	4.9142	-	2.1725	7.0867
	Metro	-	0.1926	0.3774	0.5700
	NW Regional ESD	0.1538	-	-	0.1538
	Port of Portland	0.1558	0.0701	_	0.0701
	Portland Community College	0.2828	0.0701	0.3803	0.6631
	Tri-Met	-	-	-	-
	Tualatin Soil & Water District		0.0825	-	0.0825
	Urban Road Maintenance	-	0.2456	-	0.2456
			0.2430	-	0.2430
	Total Tax Rate	5.3508	6.1223	2.9977	14.4708
	Assessed Value	\$1,675,897			
15.21	Washington County	-	2.9384	0.0675	3.0059
	Enhanced Sheriff Patrol	-	1.3165	-	1.3165
	Forest Grove Rural Fire District	_	1.2766	-	1.2766
	Forest Grove School District	4.9142	-	2.1725	7.0867
	NW Regional ESD	0.1538	-	-	0.1538
	Port of Portland	-	0.0701	-	0.0701
	Portland Community College	0.2828	-	0.3803	0.6631
	Tri-Met	-	<u> </u>	-	-
	Tualatin Soil & Water District	-	0.0825	-	0.0825
	Urban Road Maintenance		0.2456	-	0.2456
			0.2430		0.2450
	Total Tax Rate	5.3508	5.9297	2.6203	13.9008
	Assessed Value	\$54,410			
15.22	Washington County	-	2.8847	0.0675	2.9522
	City of Forest Grove	-	5.4609	-	5.4609
	Forest Grove School District	4.7968	-	2.1725	6.9693
	Metro	-	0.1903	0.3774	0.5677
	NW Regional ESD	0.1502	-	-	0.1502
	Port of Portland	-	0.0685	-	0.0685
	Portland Community College	0.2761	-	0.3803	0.6564
	Tri-Met	-	-	-	-
	Tualatin Soil & Water District	_	0.0806	-	0.0806
	Urban Renewal - Forest Grove	-	0.2817	-	0.2817
	Total Tax Rate	5.2231	8.9667	2.9977	17.1875
		5.2252	0.0007		1,110/0

x Code	District	School	Government	Unlimited	Total
015.23	Washington County	-	2.9384	0.0675	3.0059
	Cornelius Rural Fire District	-	1.0882	-	1.0882
	Forest Grove School District	4.9142	-	2.1725	7.0867
	NW Regional ESD	0.1538	-	-	0.1538
	Port of Portland	-	0.0701	-	0.0701
	Portland Community College	0.2828	-	0.3803	0.6631
	Tri-Met	-	-	-	-
	Tualatin Soil & Water District	-	0.0825	-	0.0825
	Total Tax Rate	5.3508	4.1792	2.6203	12.1503
	Assessed Value	\$13,577,014			
		1			
15.24	Washington County	-	2.8847	0.0675	2.9522
	City of Forest Grove	-	5.4609	-	5.4609
	Forest Grove School District	4.7968	-	2.1725	6.9693
	NW Regional ESD	0.1502	-	-	0.1502
	Port of Portland	-	0.0685	-	0.0685
	Portland Community College	0.2761	-	0.3803	0.6564
	Tualatin Soil & Water District Urban Renewal - Forest Grove	-	0.0806	-	0.0806 0.2794
	Tabel Tay Date	E 2224	0.7744	2 (202	40 0475
	Total Tax Rate	5.2231	8.7741	2.6203	16.6175
	Assessed Value	\$2,709,600			
15.25	Washington County	-	2.8847	0.0675	2.9522
	City of Forest Grove	-	5.4609	-	5.4609
	Forest Grove School District	4.7968	-	2.1725	6.9693
	NW Regional ESD	0.1502	-	-	0.1502
	Port of Portland	-	0.0685	-	0.0685
	Portland Community College	0.2761	-	0.3803	0.6564
	Tri-Met	-	-	-	-
	Tualatin Soil & Water District	-	0.0806	-	0.0806
	Urban Renewal - Forest Grove	-	0.2794	-	0.2794
	Total Tax Rate	5.2231	8.7741	2.6203	16.6175
	I Utal Tax Nate	5.2251	0.//41	2.0203	10.01/2

k Code	District	School	Government	Unlimited	Total
015.26	Washington County	-	2.9384	0.0675	3.0059
	Forest Grove School District	4.9142	-	2.1725	7.0867
	Gaston Rural Fire District	_	1.7621	-	1.7621
	NW Regional ESD	0.1538	-	-	0.1538
	Port of Portland	-	0.0701	-	0.0701
	Portland Community College	0.2828	-	0.3803	0.6631
	Tualatin Soil & Water District	-	0.0825	-	0.0825
	Total Tax Rate Assessed Value	5.3508 \$20,319,712	4.8531	2.6203	12.8242
15.27	Washington County	-	2.9384	0.0675	3.0059
	Forest Grove Rural Fire District	-	1.2766	-	1.2766
	Forest Grove School District	4.9142	-	2.1725	7.0867
	NW Regional ESD	0.1538	-	-	0.1538
	Port of Portland	-	0.0701	-	0.0701
	Portland Community College	0.2828	-	0.3803	0.6631
	Tri-Met	-	-	-	-
	Tualatin Soil & Water District		0.0825	-	0.0825
	Total Tax Rate	5.3508	4.3676	2.6203	12.3387
	Assessed Value	\$17,199,266			
15.28	Washington County		2.9384	0.0675	3.0059
-3.20	Cornelius Rural Fire District	-	1.0882	-	1.0882
	Forest Grove School District	4.9142	-	2.1725	7.0867
	Metro	-	0.1926	0.3774	0.5700
	NW Regional ESD	0.1538	-	-	0.1538
	Port of Portland	-	0.0701	-	0.0701
	Portland Community College	0.2828	-	0.3803	0.6631
	Tri-Met	-	-	-	-
	Tualatin Soil & Water District		0.0825	-	0.0825
	Total Tax Rate	5.3508	4.3718	2.9977	12.7203
	I Jtal Tax Nate	5.5506	4.3/10	2.33//	12.7205

x Code	District	School	Government	Unlimited	Total
015.29	Washington County	-	2.9103	0.0675	2.9778
	City of Cornelius	-	4.4208	-	4.4208
	Clean Water Services	_	-	-	-
	Forest Grove School District	4.8248	-	2.1725	6.9973
	Metro	-	0.1914	0.3774	0.5688
	NW Regional ESD	0.1519	-	-	0.1519
	Port of Portland	-	0.0693	-	0.0693
	Portland Community College	0.2793	-	0.3803	0.6596
	Tri-Met				-
	Tualatin Soil & Water District		- 0.0815	-	0.0815
	Urban Renewal - Cornelius	-	0.1757	-	0.1757
	orban kenewar - Comenus	_	0.1757	-	0.1757
	Total Tax Rate	5.2560	7.8490	2.9977	16.1027
I	Assessed Value	\$53,076,934	1		
15.31	Washington County		2.9384	0.0675	3.0059
12.21	Washington County	-		-	
	Forest Grove Rural Fire District		1.2766		1.2766
	Forest Grove School District	4.9142	-	2.1725	7.0867
	NW Regional ESD	0.1538	-	-	0.1538
	Port of Portland	-	0.0701	-	0.0701
	Portland Community College	0.2828	-	0.3803	0.6631
	Tualatin Soil & Water District	-	0.0825	-	0.0825
	Tatal Tau Data	5.3508	4.3676	2.6203	12.3387
	Total Tax Rate Assessed Value		4.3070	2.0203	12.338/
	Assessed value	\$65,517,467			
15.33	Washington County		2.8847	0.0675	2.9522
	City of Forest Grove	_	5.4609	-	5.4609
	Clean Water Services	-	-	-	-
	Forest Grove School District	4.7968	-	2.1725	6.9693
	Metro	4.7968	0.1903	0.3774	0.5677
	NW Regional ESD	0.1502	-	-	0.1502
	Port of Portland	-	0.0685	-	0.0685
	Portland Community College	0.2761	-	0.3803	0.6564
	Tualatin Soil & Water District	-	0.0806	-	0.0806
	Urban Renewal - Forest Grove	-	0.2817	-	0.2817
	Total Tax Rate	5.2231	8.9667	2.9977	17.1875
			0.0007		

x Code	District	School	Government	Unlimited	Total
015.38	Washington County	-	2.9103	0.0675	2.9778
	City of Cornelius	-	4.4208	-	4.4208
	Clean Water Services	-	-	-	-
	Forest Grove School District	4.8248	-	2.1725	6.9973
	Metro	-	0.1914	0.3774	0.5688
	NW Regional ESD	0.1519	-	-	0.1519
	Port of Portland	-	0.0693	-	0.0693
	Portland Community College	0.2793	-	0.3803	0.6596
	Tualatin Soil & Water District	-	0.0815	-	0.0815
	Urban Renewal - Cornelius	-	0.1757	-	0.1757
	Total Tax Rate	5.2560	7.8490	2.9977	16.1027
	Assessed Value	\$125,368,736			
17.04			2.022.1	0.0077	2 2252
17.01	Washington County	-	2.9384	0.0675	3.0059
	City of Rivergrove	-	-	-	-
	Clackamas ESD	0.3687	-	-	0.3687
	Clean Water Services	-	-	-	-
	Lake Oswego School District	6.1107	-	2.0007	8.1114
	Metro	-	0.1926	0.3774	0.5700
	Port of Portland	-	0.0701	-	0.0701
	Portland Community College	0.2828	-	0.3803	0.6631
	Tri-Met	-	-	-	-
	Tualatin Soil & Water District	-	0.0825	-	0.0825
	Tualatin Valley Fire & Rescue	-	1.9752	0.1411	2.1163
	Total Tax Rate	6.7622	5.2588	2.9670	14.9880
	Assessed Value	\$733,850			
17.02	Washington County	-	2.9384	0.0675	3.0059
	City of Tualatin	-	2.2665	0.5980	2.8645
	Clackamas ESD	0.3687	-	-	0.3687
	Clean Water Services	-	-	-	-
	Lake Oswego School District	6.1107	-	2.0007	8.1114
	Metro	-	0.1926	0.3774	0.5700
	Port of Portland	-	0.0701	-	0.0701
	Portland Community College	0.2828	-	0.3803	0.6631
	Tri-Met	-	-	-	-
	Tualatin Soil & Water District	-	0.0825	-	0.0825
	Tualatin Valley Fire & Rescue	-	1.9752	0.1411	2.1163
	Total Tax Rate	6.7622	7.5253	3.5650	17.8525
	I Utal Tax Nate	0.7022	7.5255	3.3030	17.0323

ax Code	District	School	Government	Unlimited	Total
017.03	Washington County	-	2.9384	0.0675	3.0059
	City of Tualatin	-	2.2665	0.5980	2.8645
	Clackamas ESD	0.3687	-	-	0.3687
	Clean Water Services	_	-	-	-
	Lake Oswego School District	6.1107	-	2.0007	8.1114
	Metro	-	0.1926	0.3774	0.5700
	Port of Portland	-	0.0701	-	0.0701
	Portland Community College	0.2828	-	0.3803	0.6631
	Rivergrove Water District	-	-	-	-
	Tri-Met	-	-	-	-
	Tualatin Soil & Water District	-	0.0825	-	0.0825
	Tualatin Valley Fire & Rescue	-	1.9752	0.1411	2.1163
	Total Tax Rate	6.7622	7.5253	3.5650	17.8525
	Assessed Value	\$550,030	· · · ·		
017.04	Washington County	-	2.9384	0.0675	3.0059
	City of Rivergrove	-	-	-	-
	Clackamas ESD	0.3687	-	-	0.3687
	Clean Water Services	-	-	-	-
	Lake Oswego School District	6.1107	-	2.0007	8.1114
	Metro	-	0.1926	0.3774	0.5700
	Port of Portland	-	0.0701	-	0.0701
	Portland Community College	0.2828	-	0.3803	0.6631
	Rivergrove Water District	-	-	-	-
	Tri-Met	-	-	-	-
	Tualatin Soil & Water District	-	0.0825	-	0.0825
	Tualatin Valley Fire & Rescue	-	1.9752	0.1411	2.1163
	Total Tax Rate	6.7622	5.2588	2.9670	14.9880
	Assessed Value	\$6,175,740			
017.05	Washington County	-	2.9384	0.0675	3.0059
	Clackamas ESD	0.3687	-	-	0.3687
	Clean Water Services	-	-	-	-
	Enhanced Sheriff Patrol	-	1.3165	-	1.3165
	Lake Oswego School District	6.1107	-	2.0007	8.1114
	Metro	-	0.1926	0.3774	0.5700
	Port of Portland	-	0.0701	-	0.0701
	Portland Community College	0.2828	-	0.3803	0.6631
	Tri-Met	-	-	-	-
	Tualatin Soil & Water District	-	0.0825	-	0.0825
	Tualatin Valley Fire & Rescue	-	1.9752	0.1411	2.1163
	Urban Road Maintenance		0.2456	-	0.2456
	Total Tax Rate	6.7622	6.8209	2.9670	16.5501

17.06					
017.06	Washington County	-	2.9384	0.0675	3.0059
	Clackamas ESD	0.3687	-	-	0.3687
	Clean Water Services	_	-	-	-
	Enhanced Sheriff Patrol	-	1.3165	-	1.3165
	Lake Oswego School District	6.1107	-	2.0007	8.1114
	Metro	-	0.1926	0.3774	0.5700
	Port of Portland	-	0.0701	-	0.0701
	Portland Community College	0.2828	-	0.3803	0.6631
	Rivergrove Water District	-	_	-	_
	Tri-Met	-	_	-	_
	Tualatin Soil & Water District	-	0.0825	-	0.0825
	Tualatin Valley Fire & Rescue	-	1.9752	0.1411	2.1163
	Urban Road Maintenance	-	0.2456	-	0.2456
	orban Road Maintenance		0.2430		0.2430
	Total Tax Rate	6.7622	6.8209	2.9670	16.5501
L	Assessed Value	\$555,620	0.0203	2.5070	10.3301
	Assessed value	JJJJ,02U			
		1			
17.07	Washington County	-	2.9384	0.0675	3.0059
	City of Lake Oswego	-	4.6566	0.2175	4.8741
	Clackamas ESD	0.3455	-	-	0.3455
	Lake Oswego School District	5.8285	-	1.8944	7.7229
	Metro	-	0.1869	0.3613	0.5482
	Port of Portland	-	0.0660	-	0.0660
	Portland Community College	0.2657	-	0.3639	0.6296
	Tri-Met	-	-	-	-
	Tualatin Soil & Water District	-	0.0825	-	0.0825
	Urban Renewal - Lake Oswego	-	0.7945	-	0.7945
	Total Tax Rate	6.4397	8.7249	2.9046	18.0692
	Assessed Value	\$12,059,419			
23.02	Washington County	-	2.8943	0.0675	2.9618
	City of Tigard	-	2.7538	0.3429	3.0967
	NW Regional ESD	0.1509	-	-	0.1509
	Port of Portland	-	0.0688	-	0.0688
	Portland Community College	0.2773	-	0.3803	0.6576
	Tigard/Tualatin Aquatic District	-	0.0880	-	0.0880
	Tigard/Tualatin School District	5.8714	-	1.7949	7.6663
	Tualatin Soil & Water District	-	0.0810	-	0.0810
	Tualatin Valley Fire & Rescue	-	1.9453	0.1411	2.0864
	Urban Renewal - Tigard	-	0.2543	-	0.2543
					0.2315
	Total Tax Rate	6.2996	8.0855	2.7267	17.1118

ax Code	District	School	Government	Unlimited	Total
023.04	Washington County	-	2.9384	0.0675	3.0059
	NW Regional ESD	0.1538	-	-	0.1538
	Port of Portland	-	0.0701	-	0.0701
	Portland Community College	0.2828	_	0.3803	0.6631
	Tigard/Tualatin Aquatic District	_	0.0900	<u>-</u>	0.0900
	Tigard/Tualatin School District	5.9892	-	1.7949	7.7841
	Tualatin Soil & Water District	-	0.0825	-	0.0825
	Tualatin Valley Fire & Rescue	-	1.9752	0.1411	2.1163
				0.1411	2.1105
	Total Tax Rate	6.4258	5.1562	2.3838	13.9658
	Assessed Value	\$7,874,150	5.1502	2.3030	13.9050
				· ·	
023.05	Washington County	-	2.9384	0.0675	3.0059
RAILROAD	City of Tualatin	-	2.2665	0.5980	2.8645
	Clean Water Services	-	-	-	-
	Metro	-	0.1926	0.3774	0.5700
	NW Regional ESD	0.1538	-	-	0.1538
	Port of Portland	-	0.0701	-	0.0701
	Portland Community College	0.2828	-	0.3803	0.6631
	Tigard/Tualatin Aquatic District	-	0.0900	-	0.0900
	Tigard/Tualatin School District	5.9892	-	1.7949	7.7841
	Tri-Met	_	-	-	-
	Tualatin Soil & Water District	_	0.0825	-	0.0825
					0.0025
	Total Tax Rate	6.4258	5.6401	3.2181	15.2840
	Assessed Value	\$674,000			
023.06	Washington County	-	2.9384	0.0675	3.0059
	NW Regional ESD	0.1538	-	-	0.1538
	Port of Portland	-	0.0701	-	0.0701
	Portland Community College	0.2828	-	0.3803	0.6631
	Tigard/Tualatin Aquatic District	-	0.0900	-	0.0900
	Tigard/Tualatin School District	5.9892	-	1.7949	7.7841
	Tri-Met	-	-	-	-
	Tualatin Soil & Water District	-	0.0825	-	0.0825
	Tualatin Valley Fire & Rescue	-	1.9752		2.1163
			1.9752	0.1411	2.1105
	Total Tax Rate	6.4258	5.1562	2.3838	13.9658

ax Code	District	School	Government	Unlimited	Total
023.08	Washington County	-	2.8943	0.0675	2.9618
	City of Tigard	-	2.7538	0.3429	3.0967
	NW Regional ESD	0.1509	-	-	0.1509
	Port of Portland	-	0.0688	-	0.0688
	Portland Community College	0.2773	-	0.3803	0.6576
	Tigard/Tualatin Aquatic District	-	0.0880	-	0.0880
	Tigard/Tualatin School District	5.8714	-	1.7949	7.6663
	Tri-Met	-	-	-	-
	Tualatin Soil & Water District	-	0.0810	-	0.0810
	Tualatin Valley Fire & Rescue	_	1.9453	0.1411	2.0864
	Urban Renewal - Tigard	-	0.2543	-	0.2543
	Total Tax Rate	6.2996	8.0855	2.7267	17.1118
	Assessed Value	\$12,387,530			
023.11	Washington County	-	2.9384	0.0675	3.0059
	Clean Water Services	-	-	-	-
	Enhanced Sheriff Patrol	-	1.3165	-	1.3165
	Metro	-	0.1926	0.3774	0.5700
	NW Regional ESD	0.1538	-	-	0.1538
	Port of Portland	-	0.0701	-	0.0701
	Portland Community College	0.2828	-	0.3803	0.6631
	Tigard/Tualatin Aquatic District	-	0.0900	-	0.0900
	Tigard/Tualatin School District	5.9892	-	1.7949	7.7841
	Tri-Met	-	-	-	-
	Tualatin Hills Park & Recreation	-	1.3073	0.2905	1.5978
	Tualatin Soil & Water District	-	0.0825	-	0.0825
	Tualatin Valley Fire & Rescue	-	1.9752	0.1411	2.1163
	Tualatin Valley Water District	-	-	-	-
	Urban Road Maintenance	-	0.2456	-	0.2456
	Total Tax Rate	6.4258	8.2182	3.0517	17.6957
	Assessed Value	\$4,086,629			
023.12	Washington County	-	2.8943	0.0675	2.9618
	City of Tigard	-	2.7538	0.3429	3.0967
	Metro	-	0.1908	0.3774	0.5682
	NW Regional ESD	0.1509	-	-	0.1509
	Port of Portland	-	0.0688	-	0.0688
	Portland Community College	0.2773	-	0.3803	0.6576
	Tigard/Tualatin Aquatic District	-	0.0880	-	0.0880
	Tigard/Tualatin School District	5.8714	-	1.7949	7.6663
	Tualatin Soil & Water District	-	0.0810	-	0.0810
	Tualatin Valley Fire & Rescue	-	1.9453	0.1411	2.0864
	Urban Renewal - Tigard	-	0.2561	-	0.2561
	Total Tax Rate	6.2996	8.2781	3.1041	17.6818
	Assessed Value	\$2,000	0.2701	011071	17:0010

x Code	District	School	Government	Unlimited	Total
023.13	Washington County	-	2.8943	0.0675	2.9618
	City of Tigard	-	2.7538	0.3429	3.0967
	Clean Water Services	-	-	-	-
	Metro	-	0.1908	0.3774	0.5682
	NW Regional ESD	0.1509	-	-	0.1509
	Port of Portland	-	0.0688	-	0.0688
	Portland Community College	0.2773	-	0.3803	0.6576
	Tigard/Tualatin Aquatic District	-	0.0880	-	0.0880
	Tigard/Tualatin School District	5.8714	-	1.7949	7.6663
	Tualatin Soil & Water District	-	0.0810	-	0.0810
	Tualatin Valley Fire & Rescue	-	1.9453	0.1411	2.0864
	Urban Renewal - Tigard	-	0.2561	-	0.2561
	Total Tax Rate	6.2996	8.2781	3.1041	17.6818
	Assessed Value	\$40,159,620			
23.14	Washington County	_	2.9384	0.0675	3.0059
	Metro	_	0.1926	0.3774	0.5700
	NW Regional ESD	0.1538	-	-	0.1538
	Port of Portland	-	0.0701	-	0.0701
	Portland Community College	0.2828	-	0.3803	0.6631
	Tigard/Tualatin Aquatic District	-	0.0900	-	0.0900
	Tigard/Tualatin School District	5.9892	-	1.7949	7.7841
	Tri-Met	-	-	-	-
	Tualatin Soil & Water District	-	0.0825	-	0.0825
	Tualatin Valley Fire & Rescue	-	1.9752	0.1411	2.1163
	Total Tax Rate	6.4258	5.3488	2.7612	14.5358
	Assessed Value	\$45,026,840	5.3466	2.7012	14.5556
23.15	Washington County	-	2.8943	0.0675	2.9618
	City of Tigard	-	2.7538	0.3429	3.0967
	Metro	-	0.1908	0.3774	0.5682
	NW Regional ESD	0.1509	-	-	0.1509
	Port of Portland	-	0.0688	-	0.0688
	Portland Community College	0.2773	-	0.3803	0.6576
	Tigard/Tualatin Aquatic District	-	0.0880	-	0.0880
	Tigard/Tualatin School District Tri-Met	5.8714	-	1.7949	7.6663
	Tualatin Soil & Water District	-	0.0810	-	0.0810
	Tualatin Valley Fire & Rescue		1.9453	0.1411	2.0864
	Urban Renewal - Tigard	-	0.2561	-	0.2561
			0.2301		0.2301
	Total Tax Rate	6.2996	8.2781	3.1041	17.6818
	iotal lax hate	0.2330	0.2701	3.1041	17.0010

x Code	District	School	Government	Unlimited	Total
023.16	Washington County	-	2.9384	0.0675	3.0059
	Metro	_	0.1926	0.3774	0.5700
	NW Regional ESD	0.1538	-	-	0.1538
	Port of Portland	-	0.0701	-	0.0701
	Portland Community College	0.2828	-	0.3803	0.6631
	Tigard/Tualatin Aquatic District	-	0.0900	-	0.0900
	Tigard/Tualatin School District	5.9892	-	1.7949	7.7841
	Tri-Met	-		-	-
	Tualatin Soil & Water District	_	0.0825	-	0.0825
	Tualatin Valley Fire & Rescue	- -	1.9752	0.1411	2.1163
			1.9732	0.1411	2.1105
	Total Tax Rate	6.4258	5.3488	2.7612	14.5358
	Assessed Value	\$8,025,139			
023.17	Washington County	-	2.9384	0.0675	3.0059
	Clean Water Services	-	-	-	-
	Metro	-	0.1926	0.3774	0.5700
	NW Regional ESD	0.1538	_	-	0.1538
	Port of Portland	-	0.0701	-	0.0701
	Portland Community College	0.2828	-	0.3803	0.6631
	Tigard/Tualatin Aquatic District	-	0.0900	-	0.0900
	Tigard/Tualatin School District	5.9892	-	1.7949	7.7841
	Tri-Met	-	-	-	-
	Tualatin Soil & Water District	-	0.0825	-	0.0825
	Tualatin Valley Fire & Rescue		1.9752	0.1411	2.1163
			1.9752	0.1411	2.1105
	Total Tax Rate	6.4258	5.3488	2.7612	14.5358
	Assessed Value	\$16,147,780			
22.40	Westington County		2.0204	0.0075	2.0050
23.19	Washington County	-	2.9384 2.2665	0.0675	3.0059
	City of Tualatin	-		0.5980	2.8645
	Metro	-	0.1926	0.3774	0.5700
	NW Regional ESD	0.1538	-	-	0.1538
	Port of Portland	-	0.0701	-	0.0701
	Portland Community College	0.2828	-	0.3803	0.6631
	Tigard/Tualatin Aquatic District	-	0.0900	-	0.0900
	Tigard/Tualatin School District Tri-Met	5.9892	-	1.7949 -	7.7841
	Tualatin Soil & Water District	-	0.0825	-	0.0825
	Tualatin Valley Fire & Rescue	<u> </u>	1.9752	0.1411	2.1163
	Total Tax Rate	6.4258	7.6153	3.3592	17.4003
		0.4230	7.0133	3.3332	17.4005

)23.23	Washington County	_			
			2.9384	0.0675	3.0059
023.23	Clean Water Services	-	-	-	-
	Enhanced Sheriff Patrol	-	1.3165	-	1.3165
	Metro	_	0.1926	0.3774	0.5700
	NW Regional ESD	0.1538	_	_	0.1538
	Port of Portland	-	0.0701	_	0.0701
	Portland Community College	0.2828	-	0.3803	0.6631
	Tigard/Tualatin Aquatic District	-	0.0900	-	0.0900
	Tigard/Tualatin School District	5.9892	-	1.7949	7.7841
	Tri-Met	-	_	-	-
	Tualatin Soil & Water District	_	0.0825	-	0.0825
	Tualatin Valley Fire & Rescue	_	1.9752	0.1411	2.1163
	Urban Road Maintenance	_	0.2456	-	0.2456
			0.2430	_	0.2450
	Total Tax Rate	6.4258	6.9109	2.7612	16.0979
	Assessed Value	\$954,780			
		çoo iyi dd			
23.24	Washington County	-	2.9384	0.0675	3.0059
	Enhanced Sheriff Patrol	-	1.3165	-	1.3165
	Metro	-	0.1926	0.3774	0.5700
	NW Regional ESD	0.1538	-	-	0.1538
	Port of Portland	-	0.0701	-	0.0701
	Portland Community College	0.2828	-	0.3803	0.6631
	Tigard/Tualatin Aquatic District	-	0.0900	-	0.0900
	Tigard/Tualatin School District	5.9892	-	1.7949	7.7841
	Tri-Met	-	-	-	-
	Tualatin Soil & Water District	-	0.0825	-	0.0825
	Tualatin Valley Fire & Rescue	-	1.9752	0.1411	2.1163
	Urban Road Maintenance	-	0.2456	-	0.2456
	Total Tax Rate	6.4258	6.9109	2.7612	16.0979
	Assessed Value	\$461,030			
23.25	Washington County	-	2.9384	0.0675	3.0059
	City of Tualatin	-	2.2665	0.5980	2.8645
	Clean Water Services	-	-	-	-
	Metro	-	0.1926	0.3774	0.5700
	NW Regional ESD	0.1538	-	-	0.1538
	Port of Portland	-	0.0701	-	0.0701
	Portland Community College	0.2828	-	0.3803	0.6631
	Tigard/Tualatin Aquatic District	-	0.0900	-	0.0900
	Tigard/Tualatin School District	5.9892	-	1.7949	7.7841
	Tri-Met	-	-	-	-
	Tualatin Soil & Water District	_	0.0825	-	0.0825
	Tualatin Valley Fire & Rescue		1.9752	0.1411	2.1163
			1.3752	0.1711	2.1105
	Total Tax Rate	6.4258	7.6153	3.3592	17.4003

x Code	District	School	Government	Unlimited	Total
023.60	Washington County	-	2.9384	0.0675	3.0059
	City of Portland	_	8.1234	0.3637	8.4871
	Metro	_	0.1844	0.3592	0.5436
	NW Regional ESD	0.1538	-	-	0.1538
	Port of Portland	-	0.0642	-	0.0642
	Portland Community College	0.2566	-	0.3622	0.6188
	Portland Special Levy	-	<u> </u>	0.1961	0.1961
	Tigard/Tualatin Aquatic District	-	0.0900	-	0.0900
	Tigard/Tualatin School District	5.9892	-	1.7949	7.7841
	Tri-Met		-	-	-
	Tualatin Soil & Water District	_	0.0825	-	0.0825
	Urban Renewal - Portland	_	0.7600	-	0.7600
	Total Tax Rate	6.3996	12.2429	3.1436	21.7861
	Assessed Value	\$12,075,750			
023.61	Washington County	-	2.8644	0.0675	2.9319
	City of Beaverton	-	4.0869	0.1906	4.2775
	Clean Water Services	-	-	-	-
	Metro	-	0.1895	0.3774	0.5669
	NW Regional ESD	0.1487	-	-	0.1487
	Port of Portland	-	0.0678	-	0.0678
	Portland Community College	0.2735	-	0.3803	0.6538
	Tigard/Tualatin Aquatic District	-	0.0900	-	0.0900
	Tigard/Tualatin School District	5.9892	-	1.7949	7.7841
	Tri-Met	-	-	-	-
	Tualatin Soil & Water District	-	0.0798	-	0.0798
	Tualatin Valley Fire & Rescue	-	1.9250	0.1411	2.0661
	Tualatin Valley Water District	-	-	-	-
	Urban Renewal - Beaverton	-	0.2858	-	0.2858
	Total Tax Rate	6.4114	9.5892	2.9518	18.9524
	Assessed Value	\$126,900			
023.64	Washington County	-	2.9384	0.0675	3.0059
	Clean Water Services	-	-	-	-
	Enhanced Sheriff Patrol	-	1.3165	-	1.3165
	Metro	-	0.1926	0.3774	0.5700
	NW Regional ESD	0.1538	-	-	0.1538
	Port of Portland	-	0.0701	-	0.0701
	Portland Community College	0.2828	-	0.3803	0.6631
	Tigard/Tualatin Aquatic District		0.0900	-	0.0900
	Tigard/Tualatin School District	5.9892	-	1.7949	7.7841
	Tri-Met	-	-	-	-
	Tualatin Soil & Water District	-	0.0825	-	0.0825
	Tualatin Valley Fire & Rescue	-	1.9752	0.1411	2.1163
	Tualatin Valley Water District	-	-	-	-
	Urban Road Maintenance	-	0.2456	-	0.2456
	Total Tax Rate	6.4258	6.9109	2.7612	16.0979
	Assessed Value	\$361,421,401			

x Code	District	School	Government	Unlimited	Total
023.66	Washington County	-	2.8943	0.0675	2.9618
	City of Tigard	_	2.7538	0.3429	3.0967
	Clean Water Services	-	-	-	-
	Metro	_	0.1908	0.3774	0.5682
	NW Regional ESD	0.1509	_	-	0.1509
	Port of Portland	_	0.0688	-	0.0688
	Portland Community College	0.2773	-	0.3803	0.6576
	Tigard/Tualatin Aquatic District	_	0.0880	-	0.0880
	Tigard/Tualatin School District	5.8714	-	1.7949	7.6663
	Tri-Met	_	_	-	-
	Tualatin Soil & Water District	-	0.0810	-	0.0810
	Tualatin Valley Fire & Rescue	-	1.9453	0.1411	2.0864
	Urban Renewal - Tigard	-	0.2561	-	0.2561
	Total Tax Rate	6.2996	8.2781	3.1041	17.6818
	Assessed Value	\$231,642,434	· · · · · ·		
23.70	Washington County	-	2.9384	0.0675	3.0059
	City of Tualatin	-	2.2665	0.5980	2.8645
	Clean Water Services	-	-	-	-
	Metro	-	0.1926	0.3774	0.5700
	NW Regional ESD	0.1538	-	-	0.1538
	Port of Portland	-	0.0701	-	0.0701
	Portland Community College	0.2828	-	0.3803	0.6631
	Tigard/Tualatin Aquatic District	-	0.0900	-	0.0900
	Tigard/Tualatin School District	5.9892	-	1.7949	7.7841
	Tri-Met	-	-	-	-
	Tualatin Soil & Water District	-	0.0825	-	0.0825
	Tualatin Valley Fire & Rescue	-	1.9752	0.1411	2.1163
	Urban Road Maintenance	-	0.2456	-	0.2456
	Total Tax Rate	6.4258	7.8609	3.3592	17.6459
	Assessed Value	\$127,760			
23.73	Washington County	-	2.8943	0.0675	2.9618
	City of Tigard	-	2.7538	0.3429	3.0967
	Metro	-	0.1908	0.3774	0.5682
	NW Regional ESD	0.1509	-	-	0.1509
	Port of Portland	-	0.0688	-	0.0688
	Portland Community College	0.2773	-	0.3803	0.6576
	Tigard/Tualatin Aquatic District	-	0.0880	-	0.0880
	Tigard/Tualatin School District	5.8714	-	1.7949	7.6663
	Tri-Met	-	-	-	-
	Tualatin Soil & Water District	-	0.0810	-	0.0810
	Tualatin Valley Fire & Rescue	-	1.9453	0.1411	2.0864
	Urban Renewal - Tigard	-	0.2561	-	0.2561
	Total Tax Pata	6 2006	0 3701	2 10/1	17 6010
	Total Tax Rate	6.2996	8.2781	3.1041	17.6818

x Code	District	School	Government	Unlimited	Total
023.74	Washington County	-	2.8943	0.0675	2.9618
	City of Tigard	-	2.7538	0.3429	3.0967
	Clean Water Services	-	-	-	-
	Metro	-	0.1908	0.3774	0.5682
	NW Regional ESD	0.1509	-	-	0.1509
	Port of Portland	-	0.0688	-	0.0688
	Portland Community College	0.2773	-	0.3803	0.6576
	Tigard/Tualatin Aquatic District	-	0.0880	-	0.0880
	Tigard/Tualatin School District	5.8714	_	1.7949	7.6663
	Tri-Met	-	_	-	-
	Tualatin Soil & Water District		0.0810	_	0.0810
	Tualatin Valley Fire & Rescue	-	1.9453	0.1411	2.0864
	Urban Renewal - Tigard		0.2561	-	0.2561
	Olball Kellewal - Tigalu	-	0.2301	-	0.2301
	Total Tay Data	6.2996	0 3701	2 10/1	17 (010
	Total Tax Rate Assessed Value	\$4,411,192,835	8.2781	3.1041	17.6818
	Assessea value	\$4,411,192,835			
23.75	Washington County	-	2.8943	0.0675	2.9618
	City of Tigard	_	2.7538	0.3429	3.0967
	Clean Water Services	_	-	-	-
	Metro		0.1908	0.3774	0.5682
	NW Regional ESD	0.1509	-	-	0.1509
	Port of Portland	-	0.0688	-	0.0688
	Portland Community College	0.2773	-	0.3803	0.6576
		-	0.0880	-	0.0880
	Tigard/Tualatin Aquatic District Tigard/Tualatin School District	5.8714	-	1.7949	7.6663
	-		-		-
	Tri-Met	-		-	
	Tualatin Soil & Water District		0.0810		0.0810
	Tualatin Valley Fire & Rescue	-	1.9453	0.1411	2.0864 0.2561
	Urban Renewal - Tigard	-	0.2561	-	0.2561
	Total Tax Rate	6.2996	8.2781	3.1041	17.6818
	Assessed Value	\$145,755,627	0.2701	5.1041	17.0010
23.76	Washington County	-	2.9384	0.0675	3.0059
	City of Tualatin	-	2.2665	0.5980	2.8645
	Clean Water Services	-	-	-	-
	Metro	-	0.1926	0.3774	0.5700
	NW Regional ESD	0.1538	-	-	0.1538
	Port of Portland	-	0.0701	-	0.0701
	Portland Community College	0.2828	-	0.3803	0.6631
	Tigard/Tualatin Aquatic District	-	0.0900	-	0.0900
	Tigard/Tualatin School District	5.9892	-	1.7949	7.7841
	Tri-Met	-	_	-	-
	Tualatin Soil & Water District	-	0.0825	_	0.0825
	Tualatin Valley Fire & Rescue	-	1.9752	0.1411	2.1163
	Total Tax Rate	6.4258	7.6153	3.3592	17.4003

ax Code	District	School	Government	Unlimited	Total
023.78	Washington County	-	2.9384	0.0675	3.0059
	Clean Water Services	-	-	-	-
	Enhanced Sheriff Patrol	-	1.3165	-	1.3165
	Metro	-	0.1926	0.3774	0.5700
	NW Regional ESD	0.1538	-	-	0.1538
	Port of Portland	-	0.0701	-	0.0701
	Portland Community College	0.2828	-	0.3803	0.6631
	Tigard/Tualatin Aquatic District	-	0.0900	-	0.0900
	Tigard/Tualatin School District	5.9892	-	1.7949	7.7841
	Tri-Met	-	-	-	-
	Tualatin Soil & Water District	-	0.0825	-	0.0825
	Tualatin Valley Fire & Rescue	-	1.9752	0.1411	2.1163
	Urban Road Maintenance	-	0.2456	-	0.2456
					0.2.00
	Total Tax Rate	6.4258	6.9109	2.7612	16.0979
	Assessed Value	\$1,114,151,687			
		<i><i><i>q</i>1,114,131,007</i></i>			
023.79	Washington County	-	2.8943	0.0675	2.9618
	City of Tigard	-	2.7538	0.3429	3.0967
	Clean Water Services	-	-	-	-
	Enhanced Sheriff Patrol	-	1.3165	-	1.3165
	Metro	-	0.1908	0.3774	0.5682
	NW Regional ESD	0.1509	-	-	0.1509
	Port of Portland	-	0.0688	-	0.0688
	Portland Community College	0.2773	-	0.3803	0.6576
	Tigard/Tualatin Aquatic District	-	0.0880	-	0.0880
	Tigard/Tualatin School District	5.8714	-	1.7949	7.6663
	Tri-Met	-	-	-	-
	Tualatin Soil & Water District	-	0.0810	-	0.0810
	Tualatin Valley Fire & Rescue	-	1.9453	0.1411	2.0864
	Urban Road Maintenance	_	0.2456	-	0.2456
	Urban Renewal - Tigard	-	0.2561	-	0.2561
	Total Tax Rate	6.2996	9.8402	3.1041	19.2439
	Assessed Value	\$59,000			
023.80	Washington County	-	2.8943	0.0675	2.9618
-	City of Tigard	-	2.7538	0.3429	3.0967
	Clean Water Services	-	-	-	-
	Metro	-	0.1908	0.3774	0.5682
	NW Regional ESD	0.1509	-	-	0.1509
	Port of Portland	-	0.0688	-	0.0688
	Portland Community College	0.2773	-	0.3803	0.6576
	Tigard/Tualatin Aquatic District	-	0.0880	-	0.0880
	Tigard/Tualatin School District	5.8714	-	1.7949	7.6663
	Tri-Met	-	-	-	-
	Tualatin Soil & Water District	-	0.0810	-	0.0810
	Tualatin Valley Fire & Rescue	-	1.9453	0.1411	2.0864
	Tualatin Valley Water District	-	-	-	- 2.0864
	Urban Renewal - Tigard	-	0.2561	-	0.2561
			0.2501		0.2501
	Total Tax Rate	6.2996	8.2781	3.1041	17.6818

x Code	District	School	Government	Unlimited	Total
023.81	Washington County	-	2.8943	0.0675	2.9618
	City of Tigard	-	2.7538	0.3429	3.0967
	Clean Water Services	-	-	-	-
	Metro	-	0.1908	0.3774	0.5682
	NW Regional ESD	0.1509	-	-	0.1509
	Port of Portland	-	0.0688	-	0.0688
	Portland Community College	0.2773	-	0.3803	0.6576
	Tigard/Tualatin Aquatic District	-	0.0880	-	0.0880
	Tigard/Tualatin School District	5.8714	-	1.7949	7.6663
	Tri-Met	-	-	-	-
	Tualatin Soil & Water District	-	0.0810	-	0.0810
	Tualatin Valley Fire & Rescue	-	1.9453	0.1411	2.0864
	Tualatin Valley Water District	_	-	_	-
	Urban Renewal - Tigard	-	0.2561	-	0.2561
	Total Tax Rate	6.2996	8.2781	3.1041	17.6818
	Assessed Value	\$912,375,055			
			1		
23.82	Washington County	-	2.8943	0.0675	2.9618
	City of Tigard	-	2.7538	0.3429	3.0967
	Clean Water Services	-	-	-	-
	Metro	-	0.1908	0.3774	0.5682
	NW Regional ESD	0.1509	-	-	0.1509
	Port of Portland	-	0.0688	-	0.0688
	Portland Community College	0.2773	-	0.3803	0.6576
	Tigard/Tualatin Aquatic District	-	0.0880	-	0.0880
	Tigard/Tualatin School District	5.8714	-	1.7949	7.6663
	Tri-Met	-	-	-	-
	Tualatin Soil & Water District	-	0.0810	-	0.0810
	Tualatin Valley Fire & Rescue	-	1.9453	0.1411	2.0864
	Tualatin Valley Water District	-	-	-	-
	Urban Renewal - Tigard	-	0.2561	-	0.2561
	Total Tax Rate	6.2996	8.2781	3.1041	17.6818
	Assessed Value	\$34,643,259			
23.83	Washington County	-	2.8943	0.0675	2.9618
LROAD	City of Tigard	-	2.7538	0.3429	3.0967
	Clean Water Services	-	-	-	-
	Metro	-	0.1908	0.3774	0.5682
	NW Regional ESD	0.1509	-	-	0.1509
	Port of Portland	-	0.0688	-	0.0688
	Portland Community College	0.2773	-	0.3803	0.6576
	Tigard/Tualatin Aquatic District	-	0.0880	-	0.0880
	Tigard/Tualatin School District	5.8714	-	1.7949	7.6663
	Tri-Met	-	-	-	-
	Tualatin Soil & Water District	-	0.0810	-	0.0810
	Urban Renewal - Tigard	-	0.2262	-	0.2262
	Total Tax Rate	6.2996	6.3029	2.9630	15.5655
		0./ 770	0.50/7	1.7030	ררחר רו

ax Code	District	School	Government	Unlimited	Total
023.86	Washington County	-	2.9384	0.0675	3.0059
	City of King City	-	2.1561	-	2.1561
	Clean Water Services	-	-	-	-
	Metro	-	0.1926	0.3774	0.5700
	NW Regional ESD	0.1538	-	-	0.1538
	Port of Portland	-	0.0701	-	0.0701
	Portland Community College	0.2828	-	0.3803	0.6631
	Tigard/Tualatin Aquatic District	-	0.0900	-	0.0900
	Tigard/Tualatin School District	5.9892	-	1.7949	7.7841
	Tri-Met	-	-	-	-
	Tualatin Soil & Water District	_	0.0825	-	0.0825
	Tualatin Valley Fire & Rescue	_	1.9752	0.1411	2.1163
	Total Tax Rate	6.4258	7.5049	2.7612	16.6919
	Assessed Value	\$510,591,417			
023.87	Washington County	-	2.9384	0.0675	3.0059
	City of Durham	-	0.4927	-	0.4927
	Clean Water Services	-	-	-	-
	Metro	-	0.1926	0.3774	0.5700
	NW Regional ESD	0.1538	-	-	0.1538
	Port of Portland	-	0.0701	-	0.0701
	Portland Community College	0.2828	-	0.3803	0.6631
	Tigard/Tualatin Aquatic District	-	0.0900	-	0.0900
	Tigard/Tualatin School District	5.9892	-	1.7949	7.7841
	Tri-Met	-	-	-	-
	Tualatin Soil & Water District	-	0.0825	-	0.0825
	Tualatin Valley Fire & Rescue	-	1.9752	0.1411	2.1163
	Total Tax Rate	6.4258	5.8415	2.7612	15.0285
	Assessed Value	\$233,021,947			
			0.0040	0.0575	2.0640
023.89	Washington County	-	2.8943	0.0675	2.9618
	City of Tigard	-	2.7538	0.3429	3.0967
	Clean Water Services	-	-	-	-
	Metro	-	0.1908	0.3774	0.5682
	NW Regional ESD	0.1509	-	-	0.1509
	Port of Portland	-	0.0688	-	0.0688
	Portland Community College	0.2773	-	0.3803	0.6576
	Tigard/Tualatin Aquatic District	-	0.0880	-	0.0880
	Tigard/Tualatin School District	5.8714	-	1.7949	7.6663
	Tri-Met	-	-	-	-
	Tualatin Soil & Water District	-	0.0810	-	0.0810
	Tualatin Valley Fire & Rescue	-	1.9453	0.1411	2.0864
	Urban Road Maintenance	-	0.2456	-	0.2456
	Urban Renewal - Tigard	-	0.2561	-	0.2561
	Total Tax Rate	6.2996	8.5237	3.1041	17.9274

Fax Code	District	School	Government	Unlimited	Total
023.90	Washington County	-	2.9384	0.0675	3.0059
023.90 Railroad	Clean Water Services	_	-	-	-
	Enhanced Sheriff Patrol	-	1.3165	-	1.3165
	Metro	-	0.1926	0.3774	0.5700
	NW Regional ESD	0.1538	-	-	0.1538
	Port of Portland	-	0.0701	-	0.0701
	Portland Community College	0.2828	-	0.3803	0.6631
	Tigard/Tualatin Aquatic District	-	0.0900	-	0.0900
	Tigard/Tualatin School District	5.9892	-	1.7949	7.7841
	Tri-Met	-	-	-	-
	Tualatin Soil & Water District	-	0.0825	-	0.0825
	Urban Road Maintenance	-	0.2456	-	0.2456
	Total Tax Rate	6.4258	4.9357	2.6201	13.9816
	Assessed Value	\$297,000			
023.92	Washington County	-	2.9384	0.0675	3.0059
	City of King City	-	2.1561	-	2.1561
	Clean Water Services	-	-	-	-
	Metro	-	0.1926	0.3774	0.5700
	NW Regional ESD	0.1538	-	-	0.1538
	Port of Portland	-	0.0701	-	0.0701
	Portland Community College	0.2828	-	0.3803	0.6631
	Tigard/Tualatin Aquatic District	-	0.0900	-	0.0900
	Tigard/Tualatin School District	5.9892	-	1.7949	7.7841
	Tri-Met	-	-	-	-
	Tualatin Soil & Water District	-	0.0825	-	0.0825
	Tualatin Valley Fire & Rescue	-	1.9752	0.1411	2.1163
	Total Tax Rate	6.4258	7.5049	2.7612	16.6919
	Assessed Value	\$2,927,460			
023.93	Washington County	-	2.8943	0.0675	2.9618
	City of Tigard	-	2.7538	0.3429	3.0967
	Clean Water Services	-	-	-	-
	Metro	-	0.1908	0.3774	0.5682
	NW Regional ESD	0.1509	-	-	0.1509
	Port of Portland	-	0.0688	-	0.0688
	Portland Community College	0.2773	-	0.3803	0.6576
	Tigard/Tualatin Aquatic District	-	0.0880	-	0.0880
	Tigard/Tualatin School District	5.8714	-	1.7949	7.6663
	Tri-Met	-	-	-	-
	Tualatin Soil & Water District	-	0.0810	-	0.0810
	Tualatin Valley Fire & Rescue	-	1.9453	0.1411	2.0864
	Tualatin Valley Water District	-	-	-	-
	Urban Renewal - Tigard	-	0.2561	-	0.2561
	Tatal Tau Data	C 2000	8.2781	3.1041	17.6818
	Total Tax Rate	6.2996	0.2/01	5.1041	17.0010

x Code	District	School	Government	Unlimited	Total
023.94	Washington County	-	2.9384	0.0675	3.0059
	City of King City - Phase In 2017	-	2.0482	-	2.0482
	Clean Water Services	_	-	-	-
	Metro	_	0.1926	0.3774	0.5700
	NW Regional ESD	0.1538	-	-	0.1538
	Port of Portland	-	0.0701	-	0.0701
	Portland Community College	0.2828	-	0.3803	0.6631
	Tigard/Tualatin Aquatic District	-	0.0900	-	0.0900
	Tigard/Tualatin School District	5.9892	-	1.7949	7.7841
	Tri-Met	-	<u> </u>	-	-
	Tualatin Soil & Water District	-	0.0825	-	0.0825
	Tualatin Valley Fire & Rescue		1.9752	0.1411	2.1163
			1.9752	0.1411	2.1105
	Tabel Tay Date	6 4250	7 2070	2 7642	16 5940
	Total Tax Rate	6.4258	7.3970	2.7612	16.5840
	Assessed Value	\$77,303,200			
				0.000	
29.02	Washington County	-	2.9384	0.0675	3.0059
	Hillsboro School District	4.9749	-	2.1321	7.1070
	NW Regional ESD	0.1538	-	-	0.1538
	Port of Portland	-	0.0701	-	0.0701
	Portland Community College	0.2828	-	0.3803	0.6631
	Tri-Met	-	-	-	-
	Tualatin Soil & Water District	-	0.0825	-	0.0825
	Tualatin Valley Fire & Rescue	-	1.9752	0.1411	2.1163
	Total Tax Rate	5.4115	5.0662	2.7210	13.1987
	Assessed Value	\$7,995,220			
29.04	Washington County	-	2.9384	0.0675	3.0059
	Hillsboro School District	4.9749	-	2.1321	7.1070
	Metro	-	0.1926	0.3774	0.5700
	NW Regional ESD	0.1538	-	-	0.1538
	Port of Portland	-	0.0701	-	0.0701
	Portland Community College	0.2828	-	0.3803	0.6631
	Tri-Met	-		-	-
	Tualatin Soil & Water District	-	0.0825	-	0.0825
	Tualatin Valley Fire & Rescue	-	1.9752	0.1411	2.1163
			1.9752	0.1411	2.1105
	Total Tax Rate	5.4115	5.2588	3.0984	13.7687
	iotar rax nate	3.4113	5.2500	3.0304	13.7007

x Code	District	School	Government	Unlimited	Total
029.05	Washington County	-	2.9384	0.0675	3.0059
	Hillsboro School District	4.9749	-	2.1321	7.1070
	NW Regional ESD	0.1538	_	-	0.1538
	Port of Portland	-	0.0701	-	0.0701
	Portland Community College	0.2828	-	0.3803	0.6631
	Tri-Met	-	-	-	-
	Tualatin Soil & Water District		0.0825	-	0.0825
	Tualatin Valley Fire & Rescue		1.9752	0.1411	2.1163
			1.5752	0.1411	2.1105
	Total Tax Rate	5.4115	5.0662	2.7210	13.1987
	Assessed Value	\$14,159,502			20.2007
		<i>~1</i> ,100,002			
029.06	Washington County	_	2.9384	0.0675	3.0059
	Clean Water Services	-	-	_	-
	Hillsboro School District	4.9749		2.1321	7.1070
	NW Regional ESD	0.1538	-	-	0.1538
	Port of Portland	-	0.0701	-	0.0701
	Portland Community College	0.2828	-	0.3803	0.6631
	Tri-Met	-	-	-	
	Tualatin Soil & Water District Tualatin Valley Fire & Rescue		0.0825	- 0.1411	0.0825 2.1163
	Total Tax Rate	5.4115	5.0662	2.7210	13.1987
	Assessed Value	\$539,880			
029.07	Washington County		2 0440	0.0675	2 0122
029.07		-	2.8448	0.0675	2.9123
	City of Hillsboro	-	5.2338	-	5.2338
	Clean Water Services	-	-	-	-
	Enhanced Sheriff Patrol		1.3165	-	1.3165
	Hillsboro School District	4.7458	-	2.1321	6.8779
	Metro	-	0.1886	0.3774	0.5660
	NW Regional ESD	0.1475	-	-	0.1475
	Port of Portland	-	0.0673	-	0.0673
	Portland Community College	0.2711	-	0.3803	0.6514
	Tri-Met	-	-	-	-
	Tualatin Soil & Water District	-	0.0792	-	0.0792
	Tualatin Valley Water District	-	-	-	-
	Urban Road Maintenance	-	0.2456	-	0.2456
	Urban Renewal - Hillsboro	-	0.5035	-	0.5035
	Total Tax Rate	5.1644	10.4793	2.9573	18.6010

x Code	District	School	Government	Unlimited	Total
029.09	Washington County	-	2.9384	0.0675	3.0059
	Hillsboro School District	4.9749		2.1321	7.1070
	NW Regional ESD	0.1538	_	-	0.1538
	Port of Portland	-	0.0701	-	0.0701
	Portland Community College	0.2828	-	0.3803	0.6631
	Tualatin Soil & Water District	-	0.0825	-	0.0825
	Tualatin Valley Fire & Rescue	_	1.9752	0.1411	2.1163
	Total Tax Rate	5.4115	5.0662	2.7210	13.1987
	Assessed Value	\$2,303,920			
29.10	Washington County	-	2.8448	0.0675	2.9123
	City of Hillsboro	-	5.2338	-	5.2338
	Hillsboro School District	4.7458	-	2.1321	6.8779
	Metro	-	0.1886	0.3774	0.5660
	NW Regional ESD	0.1475	-	-	0.1475
	Port of Portland	-	0.0673	-	0.0673
	Portland Community College	0.2711	-	0.3803	0.6514
	Tri-Met	-	-	-	-
	Tualatin Soil & Water District	-	0.0792	-	0.0792
	Urban Renewal - Hillsboro	-	0.5035	-	0.5035
	Total Tax Rate	5.1644	8.9172	2.9573	17.0389
	Assessed Value	\$2,766,730	0.9172	2.9575	17.0569
	Assessed Value	<i>\$2,700,730</i>			
29.12	Washington County	-	2.8448	0.0675	2.9123
	City of Hillsboro	_	5.2338	-	5.2338
	Clean Water Services	-	-	_	-
	Hillsboro School District	4.7458	-	2.1321	6.8779
	NW Regional ESD	0.1475	-	-	0.1475
	Port of Portland	-	0.0673	-	0.0673
	Portland Community College Tri-Met	0.2711	- -	0.3803	0.6514
	Tualatin Soil & Water District	_	0.0792	-	0.0792
	Urban Renewal - Hillsboro	-	0.4995	-	0.4995
	Total Tax Rate	5.1644	8.7246	2.5799	16.4689
		5.1044	õ.//40	4.5/99	10.4089

x Code	District	School	Government	Unlimited	Total
029.13	Washington County	-	2.8448	0.0675	2.9123
	City of Hillsboro	_	5.2338	-	5.2338
	Clean Water Services	_	_	-	-
	Hillsboro School District	4.7458	-	2.1321	6.8779
	Metro	-	0.1886	0.3774	0.5660
	NW Regional ESD	0.1475	-	-	0.1475
	Port of Portland	-	0.0673	-	0.0673
	Portland Community College	0.2711	-	0.3803	0.6514
	Tri-Met	-	<u> </u>	-	-
	Tualatin Soil & Water District		0.0792	-	0.0792
	Urban Renewal - Hillsboro	-	0.5035	-	0.5035
			0.0000		0.3035
	Total Tax Rate	5.1644	8.9172	2.9573	17.0389
	Assessed Value	\$1,847,457,023		· · · · · ·	
29.14	Washington County	-	2.8448	0.0675	2.9123
	City of Hillsboro	-	5.2338	-	5.2338
	Clean Water Services	-	-	-	-
	Hillsboro School District	4.7458	-	2.1321	6.8779
	Metro	-	0.1886	0.3774	0.5660
	NW Regional ESD	0.1475	-	-	0.1475
	Port of Portland	-	0.0673	-	0.0673
	Portland Community College	0.2711	-	0.3803	0.6514
	Tri-Met	-	-	-	-
	Tualatin Soil & Water District	-	0.0792	-	0.0792
	Tualatin Valley Water District	-	-	-	-
	Urban Renewal - Hillsboro	-	0.5035	-	0.5035
	Total Tax Rate	5.1644	8.9172	2.9573	17.0389
	Assessed Value	\$12,406,598			
29.15	Washington County	-	2.9384	0.0675	3.0059
	Clean Water Services	-	-	-	-
	Hillsboro School District	4.9749	-	2.1321	7.1070
	Metro	-	0.1926	0.3774	0.5700
	NW Regional ESD	0.1538	-	-	0.1538
	Port of Portland	-	0.0701	-	0.0701
	Portland Community College	0.2828	-	0.3803	0.6631
	Tri-Met	-	-	-	-
	Tualatin Soil & Water District	-	0.0825	-	0.0825
	Tualatin Valley Fire & Rescue	-	1.9752	0.1411	2.1163
	Total Tax Rate	5.4115	5.2588	3.0984	13.7687
		0.7110	3.2300	0.000	101/00/

x Code	District	School	Government	Unlimited	Total
029.17	Washington County	-	2.9384	0.0675	3.0059
	Clean Water Services	-	-	-	-
	Enhanced Sheriff Patrol	-	1.3165	-	1.3165
	Hillsboro School District	4.9749	-	2.1321	7.1070
	Metro	-	0.1926	0.3774	0.5700
	NW Regional ESD	0.1538	-	-	0.1538
	Port of Portland	-	0.0701	-	0.0701
	Portland Community College	0.2828	-	0.3803	0.6631
	Tri-Met	-	-	-	-
	Tualatin Soil & Water District	-	0.0825	-	0.0825
	Tualatin Valley Fire & Rescue	-	1.9752	0.1411	2.1163
	Urban Road Maintenance	-	0.2456	-	0.2456
	Total Tax Rate	5.4115	6.8209	3.0984	15.3308
	Assessed Value	\$1,764,875			
29.20	Washington County	-	2.9384	0.0675	3.0059
	Clean Water Services	-	-	-	-
	Enhanced Sheriff Patrol	-	1.3165	-	1.3165
	Hillsboro School District	4.9749	-	2.1321	7.1070
	Metro	-	0.1926	0.3774	0.5700
	NW Regional ESD	0.1538	-	-	0.1538
	Port of Portland	-	0.0701	-	0.0701
	Portland Community College	0.2828	-	0.3803	0.6631
	Tri-Met	-	-	-	-
	Tualatin Soil & Water District	-	0.0825	-	0.0825
	Tualatin Valley Fire & Rescue	-	1.9752	0.1411	2.1163
	Urban Road Maintenance	-	0.2456	-	0.2456
	Total Tax Rate	5.4115	6.8209	3.0984	15.3308
	Assessed Value	\$895,900			
29.21	Washington County	-	2.9384	0.0675	3.0059
	Hillsboro School District	4.9749	-	2.1321	7.1070
	Metro	-	0.1926	0.3774	0.5700
	NW Regional ESD	0.1538	-	-	0.1538
	Port of Portland	-	0.0701	-	0.0701
	Portland Community College	0.2828	-	0.3803	0.6631
	Tri-Met	-	-	-	-
	Tualatin Soil & Water District	-	0.0825	-	0.0825
	Tualatin Valley Fire & Rescue	-	1.9752	0.1411	2.1163
	Tualatin Valley Water District		-	-	-
	Total Tax Pato	5.4115	5.2588	3.0984	13.7687
	Total Tax Rate	5.4115	5.2300	5.0304	15./08/

Tax Code	District	School	Government	Unlimited	Total
029.24	Washington County	-	2.9384	0.0675	3.0059
029.24 RAILROAD	Clean Water Services	-	-	-	-
	Hillsboro School District	4.9749	-	2.1321	7.1070
	Metro	-	0.1926	0.3774	0.5700
	NW Regional ESD	0.1538	-	-	0.1538
	Port of Portland	-	0.0701	-	0.0701
	Portland Community College	0.2828	-	0.3803	0.6631
	Tri-Met	-	-	-	-
	Tualatin Soil & Water District	-	0.0825	_	0.0825
					0.0025
	Total Tax Rate Assessed Value	5.4115 \$42,000	3.2836	2.9573	11.6524
	Assessea value	\$42,000			
029.26	Washington County		2.9384	0.0675	3.0059
029.20			- 2.9384	-	- 3.0059
	Clean Water Services	-		-	- 1.3165
	Enhanced Sheriff Patrol		1.3165		
	Hillsboro School District	4.9749		2.1321	7.1070
	Metro	-	0.1926	0.3774	0.5700
	NW Regional ESD	0.1538	-	-	0.1538
	Port of Portland	-	0.0701	-	0.0701
	Portland Community College	0.2828	-	0.3803	0.6631
	Tri-Met	-	-	-	-
	Tualatin Soil & Water District	-	0.0825	-	0.0825
	Tualatin Valley Fire & Rescue	-	1.9752	0.1411	2.1163
	Tualatin Valley Water District	-	-	-	-
	Urban Road Maintenance	-	0.2456	-	0.2456
	Tabel Tau Data	F 444F	6 8300	2 0004	45 2200
	Total Tax Rate	5.4115	6.8209	3.0984	15.3308
	Assessed Value	\$1,744,930,935			
029.28	Washington County	-	2.8448	0.0675	2.9123
	City of Hillsboro	_	5.2338	-	5.2338
	Clean Water Services	-	-	-	-
	Hillsboro School District	4.7458	-	2.1321	6.8779
	Metro	-	0.1886	0.3774	0.5660
	NW Regional ESD	0.1475	-	-	0.1475
	Port of Portland	-	0.0673	-	0.0673
	Portland Community College	0.2711	-	0.3803	0.6514
	Tri-Met	-	-	-	-
	Tualatin Soil & Water District	-	0.0792	-	0.0792
	Tualatin Valley Fire & Rescue	-	1.9645	0.1411	2.1056
	Urban Renewal - Hillsboro	-	0.5142	-	0.5142
	Total Tax Rate	5.1644	10.8924	3.0984	19.1552
l		512011	_0.00_1	0.0001	

Code	District	School	Government	Unlimited	Total
)29.29	Washington County	-	2.9384	0.0675	3.0059
	Clean Water Services	-	-	-	-
	Enhanced Sheriff Patrol	_	1.3165	-	1.3165
	Hillsboro School District	4.9749	_	2.1321	7.1070
	Metro	-	0.1926	0.3774	0.5700
	NW Regional ESD	0.1538	-	-	0.1538
	Port of Portland	-	0.0701	-	0.0701
	Portland Community College	0.2828	-	0.3803	0.6631
	Tri-Met	0.2828		-	-
	Tualatin Hills Park & Recreation		-		
			1.3073	0.2905	1.5978
	Tualatin Soil & Water District	-	0.0825		0.0825
	Tualatin Valley Fire & Rescue	-	1.9752	0.1411	2.1163
	Tualatin Valley Water District	-	-	-	-
	Urban Road Maintenance	-	0.2456	-	0.2456
	Total Tax Rate	5.4115	8.1282	3.3889	16.9286
	Assessed Value	\$34,170,590			
29.32	Washington County	-	2.8448	0.0675	2.9123
	City of Hillsboro	-	5.2338	-	5.2338
	Clean Water Services	-	-	-	-
	Hillsboro School District	4.7458	-	2.1321	6.8779
	Metro	-	0.1886	0.3774	0.5660
	NW Regional ESD	0.1475	_	-	0.1475
	Port of Portland	-	0.0673	-	0.0673
	Portland Community College	0.2711	-	0.3803	0.6514
	Tri-Met	-	_	-	-
	Tualatin Soil & Water District	-	0.0792	-	0.0792
	Tualatin Valley Water District	-		-	
	Urban Renewal - Hillsboro	-	0.5035	-	0.5035
	Total Tax Rate	5.1644	8.9172	2.9573	17.0389
	Assessed Value	\$10,869,170	· · · · · ·		
39.02	Washington County	-	2.9384	0.0675	3.0059
	Hillsboro School District	4.9749	-	2.1321	7.1070
	NW Regional ESD	0.1538	-	-	0.1538
	Port of Portland	-	0.0701	-	0.0701
	Portland Community College	0.2828	-	0.3803	0.6631
	Tualatin Soil & Water District	-	0.0825	-	0.0825
	Tualatin Valley Fire & Rescue		1.9752	0.1411	2.1163
	Tualatin valley Fire & Rescue	-	1.9752	0.1411	2.1163
	Total Tax Rate	5.4115	5.0662	2.7210	13.1987
		0			

x Code	District	School	Government	Unlimited	Total
039.03	Washington County	_	2.9384	0.0675	3.0059
	Hillsboro School District	4.9749		2.1321	7.1070
	NW Regional ESD	0.1538	_	-	0.1538
	Port of Portland	-	0.0701	_	0.0701
	Portland Community College	0.2828	-	0.3803	0.6631
	Tualatin Soil & Water District	-	0.0825	-	0.0825
	Tualatin Valley Fire & Rescue		1.9752	0.1411	2.1163
			1.3732	0.1411	2.1105
	Total Tax Rate	5.4115	5.0662	2.7210	13.1987
	Assessed Value	\$244,072,419	5.0002	2.7210	13.1367
		<i>+</i> - · · <i>,</i> · - <i>,</i> ·			
20.04	Washington County		2.0204	0.0075	2,0050
39.04	Washington County	-	2.9384	0.0675	3.0059
	Hillsboro School District	4.9749	-	2.1321	7.1070
	Metro	-	0.1926	0.3774	0.5700
	NW Regional ESD	0.1538	-	-	0.1538
	Port of Portland	-	0.0701	-	0.0701
	Portland Community College	0.2828	-	0.3803	0.6631
	Tualatin Soil & Water District	-	0.0825	-	0.0825
	Tualatin Valley Fire & Rescue		1.9752	0.1411	2.1163
	Total Tax Rate	5.4115	5.2588	3.0984	13.7687
	Assessed Value	\$4,996,240	5.2500	3.0364	13.7007
39.05	Washington County	_	2.8644	0.0675	2.9319
	City of Beaverton	_	4.0869	0.1906	4.2775
	Hillsboro School District	4.9749	-	2.1321	7.1070
	Metro	-	0.1895	0.3774	0.5669
	NW Regional ESD	0.1487	-	-	0.1487
	Port of Portland	-	0.0678	-	0.0678
	Portland Community College	0.2735	-	0.3803	0.6538
	Tualatin Soil & Water District	-	0.0798	-	0.0798
	Tualatin Valley Fire & Rescue		1.9250	0.1411	2.0661
	Urban Renewal - Beaverton	-	0.2858	-	0.2858
			0.2030		0.2838
	Total Tax Rate	5.3971	9.4992	3.2890	18.1853

x Code	District	School	Government	Unlimited	Total
039.06	Washington County	-	2.9384	0.0675	3.0059
	Hillsboro School District	4.9749		2.1321	7.1070
	NW Regional ESD	0.1538	_	-	0.1538
	Port of Portland	-	0.0701	-	0.0701
	Portland Community College	0.2828	-	0.3803	0.6631
	Tualatin Soil & Water District	-	0.0825	-	0.0825
		-		0.1411	
	Tualatin Valley Fire & Rescue		1.9752	-	2.1163
	Wolsborn Water District		-	-	-
				2.7240	42.4007
	Total Tax Rate	5.4115	5.0662	2.7210	13.1987
	Assessed Value	\$13,257,920			
39.07	Washington County	-	2.9384	0.0675	3.0059
-	Hillsboro School District	4.9749	-	2.1321	7.1070
	Metro	-	0.1926	0.3774	0.5700
	NW Regional ESD	0.1538	-	-	0.1538
	Port of Portland	-	0.0701	-	0.0701
	Portland Community College	0.2828	-	0.3803	0.6631
	Tri-Met	-	-	-	-
	Tualatin Soil & Water District Tualatin Valley Fire & Rescue	-	0.0825 1.9752	- 0.1411	0.0825 2.1163
	Total Tax Rate	5.4115	5.2588	3.0984	13.7687
	Assessed Value	\$13,736,180			
39.08	Washington County	-	2.9384	0.0675	3.0059
	Hillsboro School District	4.9749	-	2.1321	7.1070
	NW Regional ESD	0.1538	-	-	0.1538
	Port of Portland	-	0.0701	-	0.0701
	Portland Community College	0.2828	-	0.3803	0.6631
	Tri-Met	-	-	-	-
	Tualatin Soil & Water District	_	0.0825	-	0.0825
	Tualatin Valley Fire & Rescue	_	1.9752	0.1411	2.1163
	Total Tax Rate	5.4115	5.0662	2.7210	13.1987

x Code	District	School	Government	Unlimited	Total
039.09	Washington County	-	2.9384	0.0675	3.0059
	Hillsboro School District	4.9749	-	2.1321	7.1070
	NW Regional ESD	0.1538	-	-	0.1538
	Port of Portland	-	0.0701	-	0.0701
	Portland Community College	0.2828	-	0.3803	0.6631
	Tri-Met	_	-	-	-
	Tualatin Soil & Water District	-	0.0825	-	0.0825
	Tualatin Valley Fire & Rescue	-	1.9752	0.1411	2.1163
	Total Tax Rate	5.4115	5.0662	2.7210	13.1987
	Assessed Value	\$1,625,090		I	
39.11	Washington County	-	2.8448	0.0675	2.9123
	City of Hillsboro	_	5.2338	-	5.2338
	Clean Water Services	_	-	-	-
	Hillsboro School District	4.7458	-	2.1321	6.8779
	Metro	-	0.1886	0.3774	0.5660
	NW Regional ESD	0.1475	-	-	0.1475
	Port of Portland	-	0.0673	-	0.0673
	Portland Community College	0.2711	-	0.3803	0.6514
	Tri-Met	-	-	-	-
	Tualatin Hills Park & Recreation	_	1.3073	0.2905	1.5978
	Tualatin Soil & Water District	_	0.0792	-	0.0792
	Urban Renewal - Hillsboro	_	0.5035	-	0.5035
			0.5055		0.3033
	Total Tax Rate	5.1644	10.2245	3.2478	18.6367
	Assessed Value	\$1,000			
39.12	Washington County	-	2.9384	0.0675	3.0059
	Hillsboro School District	4.9749	-	2.1321	7.1070
	Metro	-	0.1926	0.3774	0.5700
	NW Regional ESD	0.1538	-	-	0.1538
	Port of Portland	-	0.0701	-	0.0701
	Portland Community College	0.2828	-	0.3803	0.6631
	Tri-Met	-	-	-	-
	Tualatin Hills Park & Recreation	-	1.3073	0.2905	1.5978
	Tualatin Soil & Water District	-	0.0825	-	0.0825
	Tualatin Valley Fire & Rescue	-	1.9752	0.1411	2.1163
	Tualatin Valley Water District	-	-	-	-
	Total Tax Rate	5.4115	6.5661	3.3889	15.3665
	iotai iax hate	5.4115	0.5001	3.3003	15.5005

x Code	District	School	Government	Unlimited	Total
039.13	Washington County	-	2.9384	0.0675	3.0059
	Hillsboro School District	4.9749	-	2.1321	7.1070
	NW Regional ESD	0.1538	_	-	0.1538
	Port of Portland	-	0.0701	-	0.0701
	Portland Community College	0.2828	-	0.3803	0.6631
	Rainbow Lanes Road District	-	0.4888	-	0.4888
	Tualatin Soil & Water District	-	0.0825	-	0.0825
	Tualatin Valley Fire & Rescue	-	1.9752	0.1411	2.1163
				0.1411	2.1105
				2.7240	40 6075
	Total Tax Rate	5.4115	5.5550	2.7210	13.6875
	Assessed Value	\$15,637,170			
39.14	Washington County	-	2.9384	0.0675	3.0059
	Hillsboro School District	4.9749	-	2.1321	7.1070
	Metro	-	0.1926	0.3774	0.5700
	NW Regional ESD	0.1538	-	-	0.1538
	Port of Portland	-	0.0701	-	0.0701
	Portland Community College	0.2828	-	0.3803	0.6631
	Tri-Met	-	-	-	-
	Tualatin Hills Park & Recreation	-	1.3073	0.2905	1.5978
	Tualatin Soil & Water District	-	0.0825	-	0.0825
	Tualatin Valley Fire & Rescue	-	1.9752	0.1411	2.1163
	Total Tax Rate	5.4115	6.5661	3.3889	15.3665
	Assessed Value	\$8,921,346	0.3001	3.3003	13.3003
39.15	Washington County	-	2.9384	0.0675	3.0059
	Hillsboro School District	4.9749	-	2.1321	7.1070
	NW Regional ESD	0.1538	-	-	0.1538
	Port of Portland	-	0.0701	-	0.0701
	Portland Community College	0.2828	-	0.3803	0.6631
	Tri-Met	-	-	-	-
	Tualatin Hills Park & Recreation	-	1.3073	0.2905	1.5978
	Tualatin Soil & Water District	-	0.0825	-	0.0825
	Tualatin Valley Fire & Rescue	-	1.9752	0.1411	2.1163
	Total Tax Rate	5.4115	6.3735	3.0115	14.7965

ax Code	District	School	Government	Unlimited	Total
046.01	Washington County	-	2.9384	0.0675	3.0059
046.01 AILROAD	Newberg School District	4.6616	-	1.5337	6.1953
	Port of Portland	-	0.0701	-	0.0701
	Portland Community College	0.2828	-	0.3803	0.6631
	Tualatin Soil & Water District	-	0.0825	-	0.0825
	Willamette ESD	0.2967	-	-	0.2967
	Total Tay Data	F 2411	2 0010	1 0915	10.3136
	Total Tax Rate	5.2411	3.0910	1.9815	10.3130
	Assessed Value	\$243,000			
046.05	Washington County	-	2.9384	0.0675	3.0059
	Newberg School District	4.6616	-	1.5337	6.1953
	Port of Portland	-	0.0701	-	0.0701
	Portland Community College	0.2828	-	0.3803	0.6631
	Tualatin Soil & Water District	-	0.0825	-	0.0825
	Tualatin Valley Fire & Rescue	-	1.9752	0.1411	2.1163
	Willamette ESD	0.2967	-	-	0.2967
	Total Tax Rate	5.2411	5.0662	2.1226	12.4299
	Assessed Value	\$123,215,709	5.0002	2.1220	12.4299
		Ş123,213,703			
046.06	Weshington County		2.0294	0.0675	2,0050
046.06	Washington County Newberg School District	4.6616	2.9384	0.0675 1.5337	3.0059 6.1953
	Port of Portland	4.0010	0.0701	-	0.0701
	Port of Portland Portland Community College	0.2828	-	0.3803	0.6631
	Tualatin Soil & Water District	-	0.0825	-	0.0825
	Tualatin Valley Fire & Rescue	-	1.9752	0.1411	2.1163
	Willamette ESD	0.2967	-	-	0.2967
	7.117.2.1				
	Total Tax Rate	5.2411	5.0662	2.1226	12.4299

x Code	District	School	Government	Unlimited	Total
049.03	Washington County	-	2.9384	0.0675	3.0059
	NW Regional ESD	0.1538	-	-	0.1538
	Port of Portland	-	0.0701	-	0.0701
	Portland Community College	0.2828	-	0.3803	0.6631
	Tualatin Soil & Water District	-	0.0825	-	0.0825
	Vernonia School District	5.0121	-	1.5601	6.5722
	Total Tax Rate	5.4487	3.0910	2.0079	10.5476
	Assessed Value	\$3,733,270	3.0910	2.0075	10.3470
		<i>,,,,,,,,,,,,,,,,,,,,,,,,,,,,,,,,,,,,,</i>			
049.05	Washington County	-	2.9384	0.0675	3.0059
	NW Regional ESD	0.1538	-	-	0.1538
	Port of Portland	-	0.0701	-	0.0701
	Portland Community College	0.2828	-	0.3803	0.6631
	Tualatin Soil & Water District	-	0.0825	-	0.0825
	Vernonia School District	5.0121	-	1.5601	6.5722
	Total Tax Rate	5.4487	3.0910	2.0079	10.5476
	Assessed Value	\$1,410,890			
			0.0004	0.0075	0.0050
049.06	Washington County	-	2.9384	0.0675	3.0059
	Portland Community College	0.2828	- -	0.3803	0.6631
	NW Regional ESD Banks Rural Fire District	0.1538	2.0531	0.4493	0.1538 2.5024
	Port of Portland		0.0701	- 0.4495	0.0701
	Vernonia School District	5.0121	-	1.5601	6.5722
	Tualatin Soil & Water District	-	0.0825	-	0.0825
	Total Tax Rate	5.4487	5.1441	2.4572	13.0500

x Code	District	School	Government	Unlimited	Total				
050.93	Washington County	_	2.9384	0.0675	3.0059				
	Beaverton School District	5.9430	-	2.0869	8.0299				
	Clean Water Services	-	-	-	-				
	Enhanced Sheriff Patrol	-	1.3165	-	1.3165				
	Metro	-	0.1926	0.3774	0.5700				
	NW Regional ESD	0.1538	-	-	0.1538				
	Port of Portland	-	0.0701	-	0.0701				
	Portland Community College	0.2828	-	0.3803	0.6631				
	Tri-Met	-	-	-	-				
	Tualatin Hills Park & Recreation	-	1.3073	0.2905	1.5978				
	Tualatin Soil & Water District	-	0.0825	-	0.0825				
	Tualatin Valley Fire & Rescue	-	1.9752	0.1411	2.1163				
	Urban Road Maintenance	-	0.2456	-	0.2456				
	West Slope Water District	-	-	-	-				
	Total Tax Rate	6.3796	8.1282	3.3437	17.8515				
	Assessed Value \$1,026,552,170								
050.94	Washington County	-	2.8943	0.0675	2.9618				
	Beaverton School District	5.9430	-	2.0869	8.0299				
	City of Tigard	-	2.7538	0.3429	3.0967				
	Clean Water Services	-	-	-	-				
	Metro	-	0.1908	0.3774	0.5682				
	NW Regional ESD	0.1509	-	-	0.1509				
	Port of Portland	-	0.0688	-	0.0688				
	Portland Community College	0.2773	-	0.3803	0.6576				
	Tri-Met	-	-	-	-				
	Tualatin Soil & Water District	-	0.0810	-	0.0810				
	Tualatin Valley Fire & Rescue	-	1.9453	0.1411	2.0864				
	Tualatin Valley Water District	-	-	-	-				
	Urban Renewal - Tigard	-	0.1363	-	0.1363				
	Total Tax Rate	6.3712	8.0703	3.3961	17.8376				
I	Assessed Value	\$256,069,494	· · ·						
051.01	Washington County	-	2.9384	0.0675	3.0059				
	Enhanced Sheriff Patrol	-	1.3165	-	1.3165				
	Metro	-	0.1926	0.3774	0.5700				
	Multnomah ESD	0.4576	-	-	0.4576				
	Port of Portland	-	0.0701	-	0.0701				
	Portland Community College	0.2828	-	0.3803	0.6631				
	Portland School District	7.2681	-	2.3335	9.6016				
	Tri-Met	-	-	-	-				
	Tualatin Valley Fire & Rescue	-	1.9752	0.1411	2.1163				
	Urban Road Maintenance	-	0.2456	-	0.2456				
	West Multnomah Soil & Water District	-	0.0750	-	0.0750				
		0.000	C 0121	2 2000	40.000				
	Total Tax Rate	8.0085	6.8134	3.2998	18.1217				

x Code	District	School	Government	Unlimited	Total
051.02	Washington County	-	2.9384	0.0675	3.0059
	Beaverton School District	5.9430	_	2.0869	8.0299
	Enhanced Sheriff Patrol	-	1.3165	-	1.3165
	Metro	-	0.1926	0.3774	0.5700
	NW Regional ESD	0.1538	-	-	0.1538
	Port of Portland	-	0.0701	-	0.0701
	Portland Community College	0.2828	-	0.3803	0.6631
	Tri-Met	-	-	-	-
	Tualatin Valley Fire & Rescue	-	1.9752	0.1411	2.1163
	Urban Road Maintenance	-	0.2456	-	0.2456
	West Multnomah Soil & Water District	-	0.0750	-	0.0750
	Total Tax Rate	6.3796	6.8134	3.0532	16.2462
	Assessed Value	\$9,877,870			
				1	
51.04	Washington County	-	2.9384	0.0675	3.0059
	Beaverton School District	5.9430	-	2.0869	8.0299
	Enhanced Sheriff Patrol	-	1.3165	-	1.3165
	Metro	-	0.1926	0.3774	0.5700
	NW Regional ESD	0.1538	-	-	0.1538
	Port of Portland	-	0.0701	-	0.0701
	Portland Community College	0.2828	-	0.3803	0.6631
	Tri-Met	-	-	-	-
	Tualatin Valley Fire & Rescue	-	1.9752	0.1411	2.1163
	Tualatin Valley Water District	-	-	-	-
	Urban Road Maintenance	-	0.2456	-	0.2456
	West Multnomah Soil & Water District	-	0.0750	-	0.0750
	Total Tax Rate	6.3796	6.8134	3.0532	16.2462
	Assessed Value	\$1,690,130			
51.05	Washington County	-	2.9384	0.0675	3.0059
	Beaverton School District	5.9430	-	2.0869	8.0299
	Clean Water Services	-	-	-	-
	Enhanced Sheriff Patrol	-	1.3165	-	1.3165
	Metro	-	0.1926	0.3774	0.5700
	NW Regional ESD	0.1538	-	-	0.1538
	Port of Portland	-	0.0701	-	0.0701
	Portland Community College Tri-Met	0.2828	-	0.3803	0.6631
	Tualatin Valley Fire & Rescue	-	1.9752	0.1411	2.1163
	Tualatin Valley Water District	-	-	-	-
	Urban Road Maintenance	-	0.2456	-	0.2456
	West Multnomah Soil & Water District	-	0.0750	-	0.0750
	Total Tax Rate	6.3796	6.8134	3.0532	16.2462

x Code	District	School	Government	Unlimited	Total				
51.06	Washington County	_	2.9384	0.0675	3.0059				
031.00	Beaverton School District	5.9430	-	2.0869	8.0299				
	Clean Water Services	_	-	-	-				
	Enhanced Sheriff Patrol	_	1.3165	-	1.3165				
	Metro	_	0.1926	0.3774	0.5700				
	NW Regional ESD	0.1538	-	-	0.1538				
	Port of Portland	-	0.0701	-	0.0701				
	Portland Community College	0.2828	-	0.3803	0.6631				
	Tri-Met	-	-	-	-				
	Tualatin Hills Park & Recreation	_	1.3073	0.2905	1.5978				
	Tualatin Valley Fire & Rescue	_	1.9752	0.1411	2.1163				
	Tualatin Valley Water District	_	-	-	-				
	Urban Road Maintenance	_	0.2456	-	0.2456				
	West Multnomah Soil & Water District	_	0.0750	-	0.0750				
					0.0700				
	Total Tax Rate	6.3796	8.1207	3.3437	17.8440				
	Assessed Value \$131,104,878								
51.08	Washington County	-	2.9384	0.0675	3.0059				
	Beaverton School District	5.9430	-	2.0869	8.0299				
	Clean Water Services	-	-	-	-				
	Enhanced Sheriff Patrol	_	1.3165	-	1.3165				
	Metro	_	0.1926	0.3774	0.5700				
	NW Regional ESD	0.1538	-	-	0.1538				
	Port of Portland	-	0.0701	-	0.0701				
	Portland Community College	0.2828	-	0.3803	0.6631				
	Tri-Met	-	-	-	-				
	Tualatin Hills Park & Recreation	_	-	-	-				
	Tualatin Valley Fire & Rescue		1.9752	0.1411	2.1163				
	Tualatin Valley Water District		-	-	2.1105				
	Urban Road Maintenance	_	0.2456	-	0.2456				
	West Multhomah Soil & Water District		0.0750	-	0.0750				
	Total Tax Rate	6.3796	6.8134	3.0532	16.2462				
	Assessed Value	\$1,779,020							
			2 0204	0.0075	2 0050				
51.11	Washington County	-	2.9384	0.0675	3.0059				
	Clean Water Services	-	-	-	-				
	Enhanced Sheriff Patrol	-	1.3165	-	1.3165				
	Metro	-	0.1926	0.3774	0.5700				
	Multnomah ESD	0.4576	-	-	0.4576				
	Port of Portland	-	0.0701	-	0.0701				
	Portland Community College	0.2828	-	0.3803	0.6631				
	Portland School District	7.2681	-	2.3335	9.6016				
	Tri-Met	-	-	-	-				
	Tualatin Hills Park & Recreation	-	1.3073	0.2905	1.5978				
	Tualatin Valley Fire & Rescue	-	1.9752	0.1411	2.1163				
	Tualatin Valley Water District	-	-	-	-				
	Urban Road Maintenance	-	0.2456	-	0.2456				
	West Multnomah Soil & Water District	-	0.0750	-	0.0750				
	Total Tax Rate	8.0085	8.1207	3.5903	19.7195				

ax Code	District	School	Government	Unlimited	Total
051.34	Washington County	-	2.8943	0.0675	2.9618
051.54	Beaverton School District	5.9430		2.0869	8.0299
	City of Tigard	-	2.7538	0.3429	3.0967
	Clean Water Services	_	-	-	-
	Metro	-	0.1908	0.3774	0.5682
	NW Regional ESD	0.1509	-	-	0.1509
	Port of Portland	0.1309	0.0688	-	0.0688
	Portland Community College	0.2773	0.0088	0.3803	0.6576
		-	-		-
	Tri-Met	-		-	
	Tualatin Soil & Water District	-	0.0810	-	0.0810
	Tualatin Valley Fire & Rescue	-	1.9453	0.1411	2.0864
	Urban Renewal - Tigard	-	0.1363	-	0.1363
	Total Tax Rate	6.3712	8.0703	3.3961	17.8376
	Assessed Value	\$112,460,235			
051.36	Washington County	-	2.8943	0.0675	2.9618
	Beaverton School District	5.9430	-	2.0869	8.0299
	City of Tigard	-	2.7538	0.3429	3.0967
	NW Regional ESD	0.1509	-	-	0.1509
	Port of Portland	-	0.0688	-	0.0688
	Portland Community College	0.2773	-	0.3803	0.6576
	Tri-Met	-	-	-	-
	Tualatin Soil & Water District	-	0.0810	-	0.0810
	Tualatin Valley Fire & Rescue	-	1.9453	0.1411	2.0864
	Urban Renewal - Tigard	-	0.1345	-	0.1345
	Total Tax Rate	6.3712	7.8777	3.0187	17.2676
	Assessed Value	\$1,679,000			
051.41	Washington County	-	2.9384	0.0675	3.0059
	Beaverton School District	5.9430	-	2.0869	8.0299
	Clean Water Services	-	-	-	-
	Metro	-	0.1926	0.3774	0.5700
	NW Regional ESD	0.1538	-	-	0.1538
	Port of Portland	-	0.0701	-	0.0701
	Portland Community College	0.2828	-	0.3803	0.6631
	Tri-Met	-	-	-	-
	Tualatin Hills Park & Recreation	-	1.3073	0.2905	1.5978
	Tualatin Soil & Water District	-	0.0825	-	0.0825
	Tualatin Valley Fire & Rescue	-	1.9752	0.1411	2.1163
	Total Tax Rate	6.3796	6.5661	3.3437	16.2894
		0.3730	0.3001	3.3437	10.2034

x Code	District	School	Government	Unlimited	Total
051.42	Washington County	-	2.9384	0.0675	3.0059
	Beaverton School District	5.9430	-	2.0869	8.0299
	Clean Water Services	-	-	-	-
	Metro	_	0.1926	0.3774	0.5700
	NW Regional ESD	0.1538	-	-	0.1538
	Port of Portland	-	0.0701	-	0.0701
	Portland Community College	0.2828	-	0.3803	0.6631
	Tri-Met	-	-	-	-
	Tualatin Hills Park & Recreation	-	1.3073	0.2905	1.5978
	Tualatin Soil & Water District	-	0.0825	-	0.0825
	Tualatin Valley Fire & Rescue	-	1.9752	0.1411	2.1163
	Tualatin Valley Water District	-	-	-	-
	Total Tax Rate	6.3796	6.5661	3.3437	16.2894
	Assessed Value	\$8,808,766			
51.44	Washington County	-	2.8943	0.0675	2.9618
	Beaverton School District	5.9430	-	2.0869	8.0299
	City of Tigard	-	2.7538	0.3429	3.0967
	Clean Water Services	-	-	-	-
	Metro	-	0.1908	0.3774	0.5682
	NW Regional ESD	0.1509	-	-	0.1509
	Port of Portland	-	0.0688	-	0.0688
	Portland Community College	0.2773	-	0.3803	0.6576
	Tualatin Soil & Water District	-	0.0810	-	0.0810
	Tualatin Valley Fire & Rescue	-	1.9453	0.1411	2.0864
	Urban Renewal - Tigard	-	0.1363	-	0.1363
	Total Tax Rate	6.3712 \$67,594,800	8.0703	3.3961	17.8376
	Assessed Value	Ş67,394,800			
51.47	Washington County	-	2.8448	0.0675	2.9123
	Beaverton School District	5.9430	-	2.0869	8.0299
	City of Hillsboro	-	5.2338	-	5.2338
	Clean Water Services	-	-	-	-
	Metro	-	0.1886	0.3774	0.5660
	NW Regional ESD	0.1475	-	-	0.1475
	Port of Portland	-	0.0673	-	0.0673
	Portland Community College	0.2711	-	0.3803	0.6514
	Tri-Met	-	-	-	-
	Tualatin Hills Park & Recreation	-	1.3073	0.2905	1.5978
	Tualatin Soil & Water District	-	0.0792	-	0.0792
	Tualatin Valley Water District	-	-	-	-
	Urban Renewal - Hillsboro	-	0.2744	-	0.2744
	Total Tax Rate	6.3616	9.9954	3.2026	19.5596
l	Assessed Value	\$137,900			

Code	District	School	Government	Unlimited	Total
51.50	Washington County	-	2.9384	0.0675	3.0059
	Beaverton School District	5.9430	-	2.0869	8.0299
	Clean Water Services	-	-	-	-
	Enhanced Sheriff Patrol	-	1.3165	-	1.3165
	Metro	_	0.1926	0.3774	0.5700
	NW Regional ESD	0.1538	-	-	0.1538
	Port of Portland	0.1550	0.0701	-	0.0701
	Portland Community College	0.2828	0.0701	0.3803	0.6631
		0.2020		-	-
	Tri-Met Tualatin Hills Park & Recreation	-	-		
			1.3073	0.2905	1.5978
	Tualatin Soil & Water District	-	0.0825		0.0825
	Tualatin Valley Fire & Rescue	-	1.9752	0.1411	2.1163
	Tualatin Valley Water District	-	-	-	-
	Urban Road Maintenance	-	0.2456	-	0.2456
	Total Tax Rate	6.3796	8.1282	3.3437	17.8515
	Assessed Value	\$14,728,000,102			
51.51	Washington County	-	2.8644	0.0675	2.9319
	Beaverton School District	5.7861	-	2.0827	7.8688
	City of Beaverton	-	4.0869	0.1906	4.2775
	Clean Water Services	_	-	-	-
	Metro	-	0.1895	0.3774	0.5669
	NW Regional ESD	0.1487	-	-	0.1487
		0.1407			0.0678
	Port of Portland	-	0.0678	-	
	Portland Community College	0.2735	-	0.3803	0.6538
	Tri-Met	-	-	-	-
	Tualatin Hills Park & Recreation	-	1.2638	0.2905	1.5543
	Tualatin Soil & Water District	-	0.0798	-	0.0798
	Tualatin Valley Fire & Rescue	-	1.9250	0.1411	2.0661
	Tualatin Valley Water District	-	-	-	-
	Urban Renewal - Beaverton	-	0.4904	-	0.4904
	Total Tax Rate	6.2083	10.9676	3.5301	20.7060
	Assessed Value	\$1,101,457,846			
51.52	Washington County	-	2.9384	0.0675	3.0059
	Beaverton School District	5.9430	-	2.0869	8.0299
	Metro	-	0.1926	0.3774	0.5700
	NW Regional ESD	0.1538	-	-	0.1538
	Port of Portland	-	0.0701	-	0.0701
	Portland Community College	0.2828	-	0.3803	0.6631
	Tri-Met	-	_	-	-
	Tualatin Hills Park & Recreation		1.3073	0.2905	1.5978
	Tualatin Soil & Water District	-	0.0825	-	0.0825
		-			
	Tualatin Valley Fire & Rescue		1.9752	0.1411	2.1163
	Tualatin Valley Water District			-	-
	Total Tax Rate	6.3796	6.5661	3.3437	16.2894
					10.2074

k Code	District	School	Government	Unlimited	Total
051.54	Washington County	-	2.9384	0.0675	3.0059
	Beaverton School District	5.9430		2.0869	8.0299
	Metro	-	0.1926	0.3774	0.5700
	NW Regional ESD	0.1538	-	-	0.1538
	Port of Portland	-	0.0701	-	0.0701
	Portland Community College	0.2828	-	0.3803	0.6631
	Tri-Met	-	-	-	-
	Tualatin Soil & Water District		0.0825	_	0.0825
	Tualatin Valley Fire & Rescue	_	1.9752	0.1411	2.1163
			1.9732	0.1411	2.1105
	Total Tax Rate	6.3796	5.2588	3.0532	14.6916
	Assessed Value	\$7,381,320			
51.56	Washington County	-	2.9384	0.0675	3.0059
	Beaverton School District	5.9430	-	2.0869	8.0299
	Metro	-	0.1926	0.3774	0.5700
	NW Regional ESD	0.1538	-	-	0.1538
	Port of Portland	-	0.0701	-	0.0701
	Portland Community College	0.2828	-	0.3803	0.6631
	Tri-Met	-	-	-	-
	Tualatin Soil & Water District	-	0.0825	-	0.0825
	Tualatin Valley Fire & Rescue	-	1.9752	0.1411	2.1163
	Tualatin Valley Water District	-	-	-	-
	Total Tax Rate	6.3796	5.2588	3.0532	14.6916
	Assessed Value	\$102,402,681			
51.57	Washington County	-	2.9384	0.0675	3.0059
	Beaverton School District	5.9430	-	2.0869	8.0299
	Metro	-	0.1926	0.3774	0.5700
	NW Regional ESD	0.1538	-	-	0.1538
	Port of Portland	-	0.0701	-	0.0701
	Portland Community College	0.2828	-	0.3803	0.6631
	Tri-Met	-	-	-	-
	Tualatin Hills Park & Recreation	-	1.3073	0.2905	1.5978
				-	
	Tualatin Soil & Water District	-	0.0825		0.0825
	Tualatin Valley Fire & Rescue	-	1.9752	0.1411	2.1103
	Total Tax Rate	6.3796	6.5661	3.3437	16.2894
	Total Tux hute	0.37.50	0.0001	5.5457	10.2004

Ba Ci Ci M N' Pc Pc Tr Tu	Vashington County eaverton School District ity of Beaverton lean Water Services Metro IW Regional ESD ort of Portland ortland Community College ri-Met ualatin Hills Park & Recreation ualatin Soil & Water District ualatin Valley Fire & Rescue Irban Renewal - Beaverton otal Tax Rate ssessed Value Vashington County eaverton School District ity of Beaverton lean Water Services IW Regional ESD	- 5.7861 -	2.8644 - 4.0869 - 0.1895 - 0.0678 - 1.2638 0.0798 1.9250 0.4904 - 10.9676	0.0675 2.0827 0.1906 - - 0.3774 - - 0.3803 - 0.2905 - 0.1411 - 3.5301	2.9319 7.8688 4.2775 - 0.5669 0.1487 0.0678 0.6538 - 1.5543 0.0798 2.0661 0.4904 20.7060
Ba Ci Ci Ci M Ni Pa Tri Tu Tu	eaverton School District ity of Beaverton lean Water Services Metro W Regional ESD ort of Portland ortland Community College ri-Met ualatin Hills Park & Recreation ualatin Soil & Water District ualatin Valley Fire & Rescue Irban Renewal - Beaverton otal Tax Rate ssessed Value Vashington County eaverton School District ity of Beaverton lean Water Services		- 4.0869 - 0.1895 - 0.0678 - - 1.2638 0.0798 1.9250 0.4904 - 10.9676	2.0827 0.1906 - 0.3774 - 0.3803 - 0.2905 - 0.1411 - 3.5301	7.8688 4.2775 - 0.5669 0.1487 0.0678 0.6538 - 1.5543 0.0798 2.0661 0.4904 20.7060
Ci Cl M Pc Pc Tr Tu Tu Tu Tu S S S S S S S S S S S S S S	ity of Beaverton lean Water Services Metro W Regional ESD ort of Portland ortland Community College ri-Met ualatin Hills Park & Recreation ualatin Soil & Water District ualatin Valley Fire & Rescue Irban Renewal - Beaverton otal Tax Rate ssessed Value Vashington County eaverton School District ity of Beaverton lean Water Services		4.0869 - 0.1895 - 0.0678 - 1.2638 0.0798 1.9250 0.4904 - 10.9676	0.1906 - 0.3774 - - 0.3803 - 0.2905 - 0.1411 - 3.5301	4.2775 - 0.5669 0.1487 0.0678 0.6538 - 1.5543 0.0798 2.0661 0.4904 20.7060
CCI M Pr Pr Tr Tr Tr Tr U U U S51.59 W B CCI CCI N N Pr C	lean Water Services Aetro W Regional ESD ort of Portland ortland Community College ri-Met ualatin Hills Park & Recreation ualatin Soil & Water District ualatin Valley Fire & Rescue Irban Renewal - Beaverton otal Tax Rate ssessed Value Vashington County eaverton School District ity of Beaverton lean Water Services		- 0.1895 - 0.0678 - 1.2638 0.0798 1.9250 0.4904 10.9676 2.8644	- 0.3774 0.3803 - 0.2905 - 0.1411 - 3.5301	- 0.5669 0.1487 0.0678 0.6538 - 1.5543 0.0798 2.0661 0.4904 20.7060
951.59 W Ba Ci Ci NY PC	Aetro W Regional ESD ort of Portland ortland Community College ri-Met ualatin Hills Park & Recreation ualatin Soil & Water District ualatin Valley Fire & Rescue Irban Renewal - Beaverton otal Tax Rate ssessed Value Vashington County eaverton School District ity of Beaverton lean Water Services		0.1895 - 0.0678 - 1.2638 0.0798 1.9250 0.4904 10.9676	0.3774 - - 0.3803 - 0.2905 - 0.1411 - 3.5301	0.5669 0.1487 0.0678 0.6538 - 1.5543 0.0798 2.0661 0.4904 20.7060
N PC PC Tr Tu Tu Tu Tu Tu Tu Tu D 51.59 W BC CC CC N N PC	W Regional ESD ort of Portland ortland Community College ri-Met ualatin Hills Park & Recreation ualatin Soil & Water District ualatin Valley Fire & Rescue Irban Renewal - Beaverton otal Tax Rate ssessed Value Vashington County eaverton School District ity of Beaverton lean Water Services	0.1487 - 0.2735 - - - - - - - - - - - - -	- 0.0678 - 1.2638 0.0798 1.9250 0.4904 10.9676 2.8644	- - 0.3803 - 0.2905 - 0.1411 - 3.5301	0.1487 0.0678 0.6538 - 1.5543 0.0798 2.0661 0.4904 20.7060
Pec Pec Tr Tu Tu Tu Tu Tu Tu S S S S S S S S S S S	ort of Portland ortland Community College ri-Met ualatin Hills Park & Recreation ualatin Soil & Water District ualatin Valley Fire & Rescue Irban Renewal - Beaverton otal Tax Rate ssessed Value Vashington County eaverton School District ity of Beaverton lean Water Services	- 0.2735	0.0678 1.2638 0.0798 1.9250 0.4904	- 0.3803 - 0.2905 - 0.1411 - 3.5301	0.0678 0.6538 - 1.5543 0.0798 2.0661 0.4904 20.7060
951.59 V 151.59 V P P P P P P P P P P P P P	ortland Community College ri-Met ualatin Hills Park & Recreation ualatin Soil & Water District ualatin Valley Fire & Rescue Irban Renewal - Beaverton otal Tax Rate ssessed Value Vashington County eaverton School District ity of Beaverton lean Water Services		- 1.2638 0.0798 1.9250 0.4904 10.9676 2.8644	0.3803 - 0.2905 - 0.1411 - 3.5301	0.6538 - 1.5543 0.0798 2.0661 0.4904 20.7060
7 Tr Tu Tu UU 7 Tu D 51.59 W Ba Ci Cl N ¹ Po	ri-Met ualatin Hills Park & Recreation ualatin Soil & Water District ualatin Valley Fire & Rescue Irban Renewal - Beaverton otal Tax Rate ssessed Value Vashington County eaverton School District ity of Beaverton lean Water Services		- 1.2638 0.0798 1.9250 0.4904 10.9676 2.8644	- 0.2905 - 0.1411 - 3.5301	- 1.5543 0.0798 2.0661 0.4904 20.7060
7 Tu Tu Tu UU 51.59 W Ba Ci Cl NY Po	ualatin Hills Park & Recreation ualatin Soil & Water District ualatin Valley Fire & Rescue Irban Renewal - Beaverton otal Tax Rate ssessed Value Vashington County eaverton School District ity of Beaverton lean Water Services		1.2638 0.0798 1.9250 0.4904 10.9676	0.2905 - 0.1411 - 3.5301	1.5543 0.0798 2.0661 0.4904 20.7060
7 Tu Tu UU 7 Tu As 951.59 W Be Ci Cl N N Pc	ualatin Soil & Water District ualatin Valley Fire & Rescue Irban Renewal - Beaverton otal Tax Rate ssessed Value Vashington County eaverton School District ity of Beaverton lean Water Services		0.0798 1.9250 0.4904 10.9676 2.8644	0.1411 - 3.5301	0.0798 2.0661 0.4904 20.7060
710 01 710 710 710 710 710 710 710 710 7	ualatin Valley Fire & Rescue Irban Renewal - Beaverton otal Tax Rate ssessed Value Vashington County eaverton School District ity of Beaverton lean Water Services	- - - - - - \$ <i>8,557,951,279</i> - 5.7861	1.9250 0.4904 10.9676 2.8644	0.1411	2.0661 0.4904 20.7060
951.59 W Ba Cli Cli N Pa	rban Renewal - Beaverton otal Tax Rate ssessed Value Vashington County eaverton School District ity of Beaverton lean Water Services	- 6.2083 \$8,557,951,279 - 5.7861	0.4904 10.9676 2.8644	- 3.5301	0.4904 20.7060
951.59 W Ba Ci Cl N Pc	otal Tax Rate ssessed Value Vashington County eaverton School District ity of Beaverton lean Water Services	\$8,557,951,279 - 5.7861	10.9676 2.8644	3.5301	20.7060
As 151.59 W Ba Ci Ci N Pa	ssessed Value Vashington County eaverton School District ity of Beaverton lean Water Services	\$8,557,951,279 - 5.7861	2.8644		
As 151.59 W Ba Ci Ci N Pa	ssessed Value Vashington County eaverton School District ity of Beaverton lean Water Services	\$8,557,951,279 - 5.7861	2.8644		
9 51.59 W Bo Ci Cl NN Po	Vashington County eaverton School District ity of Beaverton lean Water Services	5.7861		0.0675	2 0210
Be Ci Cl N' Pe	eaverton School District ity of Beaverton lean Water Services	5.7861		0.0675	2 0210
Be Ci Cl N' Pe	eaverton School District ity of Beaverton lean Water Services	5.7861		0.0675	2 0210
Ci Cl N' Po	ity of Beaverton Iean Water Services				
CI N' Po	lean Water Services	-	-	2.0827	7.8688
N' Po			4.0869	0.1906	4.2775
Po	W Regional ESD	-	-	-	-
	-0	0.1487	-	-	0.1487
Po	ort of Portland	-	0.0678	-	0.0678
	ortland Community College	0.2735	-	0.3803	0.6538
Tr	ri-Met	-	-	-	-
Τι	ualatin Hills Park & Recreation	-	1.2638	0.2905	1.5543
Τι	ualatin Soil & Water District	-	0.0798	-	0.0798
Т	ualatin Valley Fire & Rescue	-	1.9250	0.1411	2.0661
U	Irban Renewal - Beaverton	-	0.4873	-	0.4873
Т	otal Tax Rate	6.2083	10.7750	3.1527	20.1360
	ssessed Value	\$16,391,040	10.7750	5.1327	20.1300
51.60 W	Vashington County	-	2.8644	0.0675	2.9319
	eaverton School District	5.7861	-	2.0827	7.8688
	ity of Beaverton	-	4.0869	0.1906	4.2775
	lean Water Services	-	-	-	-
	letro	-	0.1895	0.3774	0.5669
	W Regional ESD	0.1487	-	-	0.1487
	ort of Portland	-	0.0678	-	0.0678
	ortland Community College	0.2735	-	0.3803	0.6538
	ri-Met	-	-	-	-
	ualatin Soil & Water District	-	0.0798	-	0.0798
	ualatin Valley Fire & Rescue	_	1.9250	0.1411	2.0661
	ualatin Valley Water District	_	-	-	-
	irban Renewal - Beaverton	-	0.4469	-	0.4469
Т	otal Tax Rate	6.2083	9.6603	3.2396	19.1082

k Code	District	School	Government	Unlimited	Total
051.61	Washington County	-	2.8644	0.0675	2.9319
	Beaverton School District	5.7861	_	2.0827	7.8688
	City of Beaverton	-	4.0869	0.1906	4.2775
	Clean Water Services	_	-	-	-
	Metro	_	0.1895	0.3774	0.5669
	NW Regional ESD	0.1487	-	-	0.1487
	Port of Portland	0.1407	0.0678	-	0.0678
	Portland Community College	0.2735	0.0078	0.3803	0.6538
		0.2755	-	-	-
	Tri-Met Tualatin Soil & Water District	-		-	
		-	0.0798		0.0798
	Tualatin Valley Fire & Rescue		1.9250 0.4469	0.1411	2.0661 0.4469
	Urban Renewal - Beaverton	-	0.4469	-	0.4469
	Total Tax Rate	6.2083	9.6603	3.2396	19.1082
	Assessed Value	\$104,366,407		· · · · · ·	
51.62	Washington County	-	2.8644	0.0675	2.9319
	Beaverton School District	5.7861	-	2.0827	7.8688
	City of Beaverton	-	4.0869	0.1906	4.2775
	Clean Water Services	-	-	-	-
	Metro	-	0.1895	0.3774	0.5669
	NW Regional ESD	0.1487	-	-	0.1487
	Port of Portland	-	0.0678	_	0.0678
	Portland Community College	0.2735	-	0.3803	0.6538
	Tri-Met	-	-	-	-
	Tualatin Hills Park & Recreation	-			
		-	1.2638	0.2905 -	1.5543
	Tualatin Soil & Water District		0.0798	0.1411	0.0798
	Tualatin Valley Fire & Rescue	-	-	0.1411	2.0661
	West Slope Water District	-	0.4904		0.4904
	Urban Renewal - Beaverton	-	0.4904	-	0.4904
	Total Tax Rate	6.2083	10.9676	3.5301	20.7060
	Assessed Value	\$200,572,935			
		Ι		I	
51.63	Washington County	-	2.9384	0.0675	3.0059
	Beaverton School District	5.9430	-	2.0869	8.0299
	Metro	-	0.1926	0.3774	0.5700
	NW Regional ESD	0.1538	-	-	0.1538
	Port of Portland	-	0.0701	-	0.0701
	Portland Community College	0.2828	-	0.3803	0.6631
	Tri-Met	-	-	-	-
	Tualatin Hills Park & Recreation	-	1.3073	0.2905	1.5978
	Tualatin Soil & Water District	-	0.0825	-	0.0825
	Tualatin Valley Fire & Rescue	-	1.9752	0.1411	2.1163
	Tualatin Valley Water District	-	-	-	-
	Total Tax Rate	6.3796	6.5661	3.3437	16.2894
		0.07.50	0.0001	0.0 /0/	10.2034

x Code	District	School	Government	Unlimited	Total
051.64	Washington County	-	2.9384	0.0675	3.0059
	Beaverton School District	5.9430	-	2.0869	8.0299
	Clean Water Services	-	-	-	-
	Enhanced Sheriff Patrol	-	1.3165	-	1.3165
	Metro	-	0.1926	0.3774	0.5700
	NW Regional ESD	0.1538	-	-	0.1538
	Port of Portland	-	0.0701	-	0.0701
	Portland Community College	0.2828	-	0.3803	0.6631
	Raleigh Water District	-	-	-	-
	Tri-Met	-	-	-	-
	Tualatin Hills Park & Recreation	-	1.3073	0.2905	1.5978
	Tualatin Soil & Water District	-	0.0825	-	0.0825
	Tualatin Valley Fire & Rescue	_	1.9752	0.1411	2.1163
	Urban Road Maintenance	_	0.2456	-	0.2456
			0.2450		0.2430
	Total Tax Rate	6.3796	8.1282	3.3437	17.8515
	Assessed Value	\$566,437,723	•	•	
)51.69	Washington County		2.8448	0.0675	2.9123
	Beaverton School District	5.9430	-	2.0869	8.0299
	City of Hillsboro	5.5450	5.2338	-	5.2338
	Clean Water Services	-	-	-	J.2336
		-	0.1886	0.3774	0.5660
	Metro		-	-	
	NW Regional ESD	0.1475			0.1475
	Port of Portland	- 0.2711	0.0673	-	0.0673
	Portland Community College	0.2711		0.3803	0.6514
	Tri-Met	-	-	-	-
	Tualatin Soil & Water District	-	0.0792	-	0.0792
	Tualatin Valley Water District	-	-	-	-
	Urban Renewal - Hillsboro	-	0.2744	-	0.2744
	Total Tax Rate	6.3616	8.6881	2.9121	17.9618
	Assessed Value	\$1,442,816,434	1000.0	2.9121	17.9010
		., ,, -			
		1	0.0004	0.0575	2 2252
)51.71	Washington County	-	2.9384	0.0675	3.0059
	Beaverton School District	5.9430	-	2.0869	8.0299
	Clean Water Services	-	-	-	-
	Enhanced Sheriff Patrol		1.3165	-	1.3165
	Metro	-	0.1926	0.3774	0.5700
	NW Regional ESD	0.1538	-	-	0.1538
	Port of Portland	-	0.0701	-	0.0701
	Portland Community College	0.2828	-	0.3803	0.6631
	Tri-Met	-	-	-	-
	Tualatin Hills Park & Recreation	-	1.3073	0.2905	1.5978
	Tualatin Soil & Water District	-	0.0825	-	0.0825
	Tualatin Valley Fire & Beccus	-	1.9752	0.1411	2.1163
	Tualatin Valley Fire & Rescue		0.2456	-	0.2456
	Urban Road Maintenance	-	0.2430		
		6.3796	8.1282	3.3437	17.8515

ax Code	District	School	Government	Unlimited	Total
051.73	Washington County	-	2.8943	0.0675	2.9618
051.73	Beaverton School District	5.9430	-	2.0869	8.0299
	City of Tigard	-	2.7538	0.3429	3.0967
	Metro	-	0.1908	0.3774	0.5682
	NW Regional ESD	0.1509	-	-	0.1509
	Port of Portland	-	0.0688	-	0.0688
	Portland Community College	0.2773	-	0.3803	0.6576
	Tri-Met	-	_	-	-
	Tualatin Soil & Water District	-	0.0810	-	0.0810
	Tualatin Valley Fire & Rescue		1.9453	0.1411	2.0864
	Urban Renewal - Tigard	-	0.1363	-	0.1363
					0.1000
	Total Tax Rate	6.3712	8.0703	3.3961	17.8376
	Assessed Value	\$21,617,570	0.0705	0.0001	17.0370
		<i>~,01,,0,0</i>			
051.76	Washington County	-	2.9384	0.0675	3.0059
	Beaverton School District	5.9430	_	2.0869	8.0299
	Metro	-	0.1926	0.3774	0.5700
	NW Regional ESD	0.1538	-	-	0.1538
	Port of Portland	-	0.0701	-	0.0701
	Portland Community College	0.2828	-	0.3803	0.6631
	Tri-Met	-	_	-	-
	Tualatin Soil & Water District	-	0.0825	-	0.0825
	Tualatin Valley Fire & Rescue	-	1.9752	0.1411	2.1163
	Tualatin Valley Water District		-	-	-
				_	
	Total Tax Rate	6.3796	5.2588	3.0532	14.6916
	Assessed Value	\$137,690	5.2500	5.0552	14.0910
	Assessed value	\$137,090			
051.78	Washington County	-	2.9384	0.0675	3.0059
	Beaverton School District	5.9430	-	2.0869	8.0299
	Clean Water Services	-	-	-	-
	Enhanced Sheriff Patrol	-	1.3165	-	1.3165
	Metro	-	0.1926	0.3774	0.5700
	NW Regional ESD	0.1538	-	-	0.1538
	Port of Portland	-	0.0701	-	0.0701
	Portland Community College	0.2828	-	0.3803	0.6631
	Tri-Met	-	-	-	-
	Tualatin Soil & Water District	-	0.0825	-	0.0825
	Tualatin Valley Fire & Rescue	-	1.9752	0.1411	2.1163
	Urban Road Maintenance	-	0.2456	-	0.2456

x Code	District	School	Government	Unlimited	Total
51.81	Washington County	-	2.8448	0.0675	2.9123
	Beaverton School District	5.9430		2.0869	8.0299
	City of Hillsboro	-	5.2338	-	5.2338
	Clean Water Services	_	-	-	-
	Metro	_	0.1886	0.3774	0.5660
	NW Regional ESD	0.1475	-	-	0.1475
	Port of Portland	-	0.0673	_	0.0673
	Portland Community College	0.2711	-	0.3803	0.6514
	Tri-Met	-	_	-	-
	Tualatin Soil & Water District	_	0.0792	-	0.0792
	Urban Renewal - Hillsboro	-	0.2744	-	0.2744
		6.2646	0.0004	2.0424	47.0040
	Total Tax Rate	6.3616	8.6881	2.9121	17.9618
	Assessed Value	\$5,886,200			
51.82	Washington County	-	2.8644	0.0675	2.9319
	Beaverton School District	5.7861	-	2.0827	7.8688
	City of Beaverton	-	4.0869	0.1906	4.2775
	Hillsboro School District	-	-	1.3428	1.3428
	Metro	-	0.1895	0.3774	0.5669
	NW Regional ESD	0.1487	-	-	0.1487
	Port of Portland	-	0.0678	-	0.0678
	Portland Community College	0.2735	-	0.3803	0.6538
	Tri-Met	-	-	-	-
	Tualatin Soil & Water District	-	0.0798	-	0.0798
	Tualatin Valley Fire & Rescue	-	1.9250	0.1411	2.0661
	Urban Renewal - Beaverton	-	0.4469	-	0.4469
	Total Tax Rate	6.2083	9.6603	4.5824	20.4510
	Assessed Value	\$400,650	5.0003	4.3024	20.4310
		<i>\$</i> +00,000			
51.83	Washington County		2.9384	0.0675	3.0059
-1.0J	Beaverton School District	5.9430	-	2.0869	8.0299
	Hillsboro School District	-	-	1.3428	1.3428
	Metro	-	0.1926	0.3774	0.5700
	NW Regional ESD	0.1538	-	-	0.1538
	Port of Portland	0.1538	0.0701		0.1538
	Port of Portland Portland Community College	0.2828	0.0701	- 0.3803	0.6631
	· · · · ·		-	-	-
	Tri-Met Tualatin Soil & Water District	-	0.0825	-	- 0.0825
	Tualatin Valley Fire & Rescue	-	1.9752	0.1411	2.1163
		-	1.9752	0.1411	2.1105
	Total Tax Rate	6.3796	5.2588	4.3960	16.0344
		0.07.50	5.2555		10.0344

x Code	District	School	Government	Unlimited	Total
051.84	Washington County	-	2.8644	0.0675	2.9319
	Beaverton School District	5.7861	-	2.0827	7.8688
	City of Beaverton	-	4.0869	0.1906	4.2775
	Hillsboro School District	_	-	1.3428	1.3428
	Metro	_	0.1895	0.3774	0.5669
	NW Regional ESD	0.1487	-	-	0.1487
	Port of Portland	0.1407	0.0678	-	0.0678
	Portland Community College	0.2735	0.0070	0.3803	0.6538
	Tri-Met	0.2755	-	-	-
	Tualatin Soil & Water District		0.0798	-	0.0798
	Tualatin Valley Fire & Rescue		1.9250	0.1411	2.0661
	Urban Renewal - Beaverton	-	0.4469	-	0.4469
			0.4409		0.4409
	Total Tax Rate	6.2083	9.6603	4.5824	20.4510
	Assessed Value	\$9,105,390	1 1		
051.85	Washington County	_	2.8943	0.0675	2.9618
51.85	Beaverton School District	5.9430	-	2.0869	8.0299
		5.9450	2.7538	0.3429	3.0967
	City of Tigard	-	-	- 0.3429	3.0967
	Clean Water Services	-			
	Metro	-	0.1908	0.3774	0.5682
	NW Regional ESD	0.1509	-	-	0.1509
	Port of Portland	-	0.0688	-	0.0688
	Portland Community College	0.2773	-	0.3803	0.6576
	Tri-Met	-	-	-	-
	Tualatin Soil & Water District	-	0.0810	-	0.0810
	Tualatin Valley Fire & Rescue	-	1.9453	0.1411	2.0864
	Urban Renewal - Tigard	-	0.1363	-	0.1363
	Total Tax Rate	6.3712	8.0703	3.3961	17.8376
	Assessed Value	\$826,032,182	0.0703	3.3301	17.0570
051.90	Washington County	-	2.8644	0.0675	2.9319
	Beaverton School District	5.7861	-	2.0827	7.8688
	City of Beaverton	-	4.0869	0.1906	4.2775
	Clean Water Services	_	-	-	-
	Metro	_	0.1895	0.3774	0.5669
	NW Regional ESD	0.1487	-	-	0.1487
	Port of Portland	-	0.0678	-	0.0678
	Portland Community College	0.2735	-	0.3803	0.6538
	Tri-Met	-	-	-	-
	Tualatin Hills Park & Recreation		1.2638	0.2905	1.5543
	Tualatin Soil & Water District		0.0798	-	0.0798
	Tualatin Valley Fire & Rescue	-	1.9250	0.1411	2.0661
	Tualatin Valley Water District Urban Renewal - Beaverton	-	0.4904	-	0.4904
	Total Tax Rate	6.2083	10.9676	3.5301	20.7060

x Code	District	School	Government	Unlimited	Total
051.91	Washington County	-	2.8644	0.0675	2.9319
	Beaverton School District	5.7861		2.0827	7.8688
	City of Beaverton	-	4.0869	0.1906	4.2775
	Clean Water Services	_	-	-	-
	Metro		0.1895	0.3774	0.5669
	NW Regional ESD	0.1487	-	-	0.1487
		0.1487		-	
	Port of Portland		0.0678		0.0678
	Portland Community College	0.2735	-	0.3803	0.6538
	Tri-Met	-	-	-	-
	Tualatin Hills Park & Recreation	-	1.2638	0.2905	1.5543
	Tualatin Soil & Water District	-	0.0798	-	0.0798
	Tualatin Valley Fire & Rescue	-	1.9250	0.1411	2.0661
	Urban Renewal - Beaverton	-	0.4904	-	0.4904
	Total Tax Rate	6.2083	10.9676	3.5301	20.7060
	Assessed Value	\$1,135,386,145			
		1			
51.92	Washington County	-	2.8644	0.0675	2.9319
	Beaverton School District	5.7861	-	2.0827	7.8688
	City of Beaverton	-	4.0869	0.1906	4.2775
	Clean Water Services	-	-	-	-
	Metro	-	0.1895	0.3774	0.5669
	NW Regional ESD	0.1487	-	-	0.1487
	Port of Portland	-	0.0678	-	0.0678
	Portland Community College	0.2735	-	0.3803	0.6538
	Tri-Met	-	-	-	-
	Tualatin Hills Park & Recreation	-	1.2638	0.2905	1.5543
	Tualatin Soil & Water District	-	0.0798	-	0.0798
	Tualatin Valley Fire & Rescue	-	1.9250	0.1411	2.0661
	West Slope Water District	-	-	-	_
	Urban Renewal - Beaverton	-	0.4904	-	0.4904
			0.1501		0.1501
	Total Tax Rate	6.2083	10.9676	3.5301	20.7060
	Assessed Value	\$184,000			
51.93	Washington County	-	2.8644	0.0675	2.9319
LROAD	Beaverton School District	5.7861	-	2.0827	7.8688
	City of Beaverton	-	4.0869	0.1906	4.2775
	Clean Water Services	-	-	-	-
	Metro	-	0.1895	0.3774	0.5669
	NW Regional ESD	0.1487	-	-	0.1487
	Port of Portland	-	0.0678	-	0.0678
	Portland Community College	0.2735	-	0.3803	0.6538
	Tri-Met	-	-	-	-
	Tualatin Hills Park & Recreation	-	1.2638	0.2905	1.5543
	Tualatin Soil & Water District		0.0798		0.0798
		-	- i i i	-	
	Urban Renewal - Beaverton	-	0.4402	-	0.4402
	Total Tax Rate	6.2083	8.9924	3.3890	18.5897

Tax Code	District	School	Government	Unlimited	Total
052.00	Washington County	-	2.9384	0.0675	3.0059
RAILROAD	Beaverton School District	5.9430	-	2.0869	8.0299
	Clean Water Services	-	-	-	-
	Enhanced Sheriff Patrol	_	1.3165	-	1.3165
	Metro	_	0.1926	0.3774	0.5700
	NW Regional ESD	0.1538	-	-	0.1538
	Port of Portland	-	0.0701	-	0.0701
					0.6631
	Portland Community College	0.2828	-	0.3803	
	Tri-Met	-	-	-	-
	Tualatin Hills Park & Recreation	-	1.3073	0.2905	1.5978
	Tualatin Soil & Water District	-	0.0825	-	0.0825
	Tualatin Valley Water District	-	-	-	-
	Urban Road Maintenance	-	0.2456	-	0.2456
	Total Tax Pata	6.3796	6.1530	3.2026	15.7352
	Total Tax Rate Assessed Value	\$2,297,800	0.1220	5.2020	13./352
052.01	Washington County	-	2.9384	0.0675	3.0059
RAILROAD	Beaverton School District	5.9430	-	2.0869	8.0299
	Clean Water Services	-	-	-	-
	Enhanced Sheriff Patrol	-	1.3165	-	1.3165
	Metro	-	0.1926	0.3774	0.5700
	NW Regional ESD	0.1538	-	-	0.1538
	Port of Portland	-	0.0701	-	0.0701
	Portland Community College	0.2828	-	0.3803	0.6631
	Tri-Met	-	<u> </u>	-	-
	Tualatin Hills Park & Recreation		1.3073	0.2905	1.5978
	Tualatin Soil & Water District	-	0.0825	-	0.0825
	Urban Road Maintenance	-	0.2456	-	0.2456
	Total Tax Rate	6.3796	6.1530	3.2026	15.7352
	Assessed Value	\$112,000			
052.13	Washington County	-	2.9384	0.0675	3.0059
	Beaverton School District	5.9430		2.0869	8.0299
	Clean Water Services	-	-	-	-
	Metro	-	0.1926	0.3774	0.5700
		0.1538	-	-	0.1538
	NW Regional ESD Port of Portland	-		-	
			0.0701		0.0701
	Portland Community College	0.2828	-	0.3803	0.6631
	Tri-Met	-	-	-	-
	Tualatin Soil & Water District	-	0.0825	-	0.0825
	Tualatin Valley Fire & Rescue	-	1.9752	0.1411	2.1163
	Tualatin Valley Water District	-	-	-	-
	Total Tax Rate	6.3796	5.2588	3.0532	14.6916

x Code	District	School	Government	Unlimited	Total
052.18	Washington County	-	2.9384	0.0675	3.0059
	Beaverton School District	5.9430	-	2.0869	8.0299
	Clean Water Services	-	-	-	-
	Enhanced Sheriff Patrol	-	1.3165	-	1.3165
	Metro	-	0.1926	0.3774	0.5700
	NW Regional ESD	0.1538	-	-	0.1538
	Port of Portland	-	0.0701	-	0.0701
	Portland Community College	0.2828	-	0.3803	0.6631
	Tri-Met	-	-	-	-
	Tualatin Soil & Water District	-	0.0825	-	0.0825
	Tualatin Valley Fire & Rescue	-	1.9752	0.1411	2.1163
	Tualatin Valley Water District	-	-	-	-
	Urban Road Maintenance	-	0.2456	-	0.2456
					0.2100
	Total Tax Rate	6.3796	6.8209	3.0532	16.2537
	Assessed Value	\$2,417,358,912			
52.26	Washington County	-	2.8644	0.0675	2.9319
J2.20	Beaverton School District	5.7861	-	2.0827	7.8688
	City of Beaverton	-	4.0869	0.1906	4.2775
	Clean Water Services	-	-	-	4.2773
		-	0.1895	0.3774	0.5669
	Metro		-	-	
	NW Regional ESD	0.1487			0.1487
	Port of Portland	-	0.0678	-	0.0678
	Portland Community College	0.2735	-	0.3803	0.6538
	Tri-Met	-			
	Tualatin Hills Park & Recreation	-	1.2638	0.2905	1.5543
	Tualatin Soil & Water District	-	0.0798	-	0.0798
	Tualatin Valley Fire & Rescue	-	1.9250	0.1411	2.0661
	Tualatin Valley Water District	-	-	-	-
	Urban Renewal - Beaverton	-	0.4904	-	0.4904
	Total Tax Rate	6.2083	10.9676	3.5301	20.7060
	Assessed Value	\$5,698,118			
52.28	Washington County	-	2.9384	0.0675	3.0059
	Beaverton School District	5.9430	-	2.0869	8.0299
	City of Portland	-	8.1234	0.3637	8.4871
	Metro	-	0.1844	0.3592	0.5436
	NW Regional ESD	0.1538	-	-	0.1538
	Port of Portland	-	0.0642	-	0.0642
	Portland Community College	0.2566	-	0.3622	0.6188
	Portland Special Levy	-	-	0.1961	0.1961
	Tri-Met	-	-	-	-
	Tualatin Soil & Water District	_	0.0825	-	0.0825
	Urban Renewal - Portland	-	0.7600	-	0.7600
	Total Tax Rate	6.3534	12.1529	3.4356	21.9419

ax Code	District	School	Government	Unlimited	Total
052.31	Washington County	-	2.8943	0.0675	2.9618
052.31 AILROAD	Beaverton School District	5.9430	-	2.0869	8.0299
	City of Tigard	-	2.7538	0.3429	3.0967
	Clean Water Services	_	-	-	-
	Metro	_	0.1908	0.3774	0.5682
	NW Regional ESD	0.1509	-	-	0.1509
	Port of Portland	-	0.0688	_	0.0688
	Portland Community College	0.2773	-	0.3803	0.6576
	Tri-Met	-	-	-	-
	Tualatin Soil & Water District	_	0.0810	-	0.0810
	Urban Renewal - Tigard	-	0.1064	-	0.1064
	Total Tax Rate	6.3712	6.0951	3.2550	15.7213
	Assessed Value	\$8,000			
052.35	Washington County	-	2.9384	0.0675	3.0059
	Beaverton School District	5.9430	-	2.0869	8.0299
	City of Portland	-	8.1234	0.3637	8.4871
	Metro	-	0.1844	0.3592	0.5436
	NW Regional ESD	0.1538	-	-	0.1538
	Port of Portland	-	0.0642	-	0.0642
	Portland Community College	0.2566	-	0.3622	0.6188
	Portland Special Levy	-	-	0.1961	0.1961
	Tri-Met	-	-	-	-
	Tualatin Hills Park & Recreation	-	1.3073	0.2905	1.5978
	Tualatin Soil & Water District	-	0.0825	-	0.0825
	Tualatin Valley Water District	-	-	-	-
	Urban Renewal - Portland	-	0.7600	-	0.7600
	Total Tay Data	6 2524	12 4602	2 7261	22 5207
	Total Tax Rate	6.3534	13.4602	3.7261	23.5397
	Assessed Value	\$12,479,706			
052.36	Washington County	_	2.9384	0.0675	3.0059
	Beaverton School District	5.9430	-	2.0869	8.0299
	City of Portland	-	8.1234	0.3637	8.4871
	Metro	-	0.1844	0.3592	0.5436
	NW Regional ESD	0.1538	-	-	0.1538
	Port of Portland	-	0.0642	-	0.0642
	Portland Community College	0.2566	-	0.3622	0.6188
	Portland Special Levy	-	-	0.1961	0.1961
	Raleigh Water District	_	-	-	-
	Tri-Met		-	-	-
	Tualatin Hills Park & Recreation	-	1.3073	0.2905	1.5978
	Tualatin Soil & Water District		0.0825	-	0.0825
	Urban Renewal - Portland	-	0.7600	-	0.7600
	Total Tax Rate	6.3534	13.4602	3.7261	23.5397
L. L	Assessed Value	\$5,431,879			

x Code	District	School	Government	Unlimited	Total
052.40	Washington County	-	2.9384	0.0675	3.0059
	Beaverton School District	5.9430	-	2.0869	8.0299
	City of Portland	-	8.1234	0.3637	8.4871
	Metro	_	0.1844	0.3592	0.5436
	NW Regional ESD	0.1538	-	-	0.1538
	Port of Portland	-	0.0642	-	0.0642
	Portland Community College	0.2566	-	0.3622	0.6188
	Portland Special Levy	-	-	0.1961	0.1961
	Tri-Met		-	0.1901	-
	Tualatin Soil & Water District		0.0825	-	0.0825
	Tualatin Valley Water District		-	-	0.0825
	Urban Renewal - Portland	-	0.7600	-	0.7600
		-	0.7600	-	0.7600
	Total Tax Rate	6.3534	12.1529	3.4356	21.9419
	Assessed Value	\$14,897,790	12.1323	5.4350	21.9413
		,0 <i>37,73</i> 0			
		1			
052.43	Washington County	-	2.8644	0.0675	2.9319
	Beaverton School District	5.7861	-	2.0827	7.8688
	City of Beaverton	-	4.0869	0.1906	4.2775
	Clean Water Services	-	-	-	-
	Metro	-	0.1895	0.3774	0.5669
	NW Regional ESD	0.1487	-	-	0.1487
	Port of Portland	-	0.0678	-	0.0678
	Portland Community College	0.2735	-	0.3803	0.6538
	Raleigh Water District	-	-	-	-
	Tri-Met	-	-	-	-
	Tualatin Hills Park & Recreation	-	1.2638	0.2905	1.5543
	Tualatin Soil & Water District	-	0.0798	-	0.0798
	Tualatin Valley Fire & Rescue	-	1.9250	0.1411	2.0661
	Urban Renewal - Beaverton	_	0.4904	-	0.4904
	Total Tax Rate	6.2083	10.9676	3.5301	20.7060
	Assessed Value	\$63,184,133			
		+			
	Weshington County		2.0294	0.0675	2.0050
052.44	Washington County	-	2.9384	0.0675	3.0059
	Beaverton School District	5.9430	-	2.0869	8.0299
	NW Regional ESD	0.1538	-	-	0.1538
	Port of Portland	-	0.0701		0.0701
	Portland Community College	0.2828	-	0.3803	0.6631
	Tri-Met	-	-	-	-
	Tualatin Hills Park & Recreation	-	1.3073	0.2905	1.5978
	Tualatin Soil & Water District	-	0.0825	-	0.0825
	Tualatin Valley Fire & Rescue	-	1.9752	0.1411	2.1163
	Total Tax Rate	6.3796	6.3735	2.9663	15.7194
l					

x Code	District	School	Government	Unlimited	Total
)52.45	Washington County	-	2.9384	0.0675	3.0059
	Beaverton School District	5.9430	_	2.0869	8.0299
	NW Regional ESD	0.1538	-	-	0.1538
	Port of Portland	-	0.0701	-	0.0701
	Portland Community College	0.2828	-	0.3803	0.6631
	Tri-Met	-	-	-	-
	Tualatin Soil & Water District	-	0.0825	-	0.0825
	Tualatin Valley Fire & Rescue	-	1.9752	0.1411	2.1163
	Total Tax Rate	6.3796	5.0662	2.6758	14.1216
	Assessed Value	\$2,852,140	5.0002	2.0756	14.1210
		<i>\$2,032,140</i>			
52.46	Washington County	-	2.9384	0.0675	3.0059
	Beaverton School District	5.9430	-	2.0869	8.0299
	NW Regional ESD	0.1538	-	-	0.1538
	Port of Portland	-	0.0701	-	0.0701
	Portland Community College	0.2828	-	0.3803	0.6631
	Tri-Met	-	-	-	-
	Tualatin Soil & Water District	-	0.0825	-	0.0825
	Tualatin Valley Fire & Rescue	-	1.9752	0.1411	2.1163
	Tualatin Valley Water District	-	-	-	-
	Total Tax Rate	6.3796	5.0662	2.6758	14.1216
	Assessed Value	\$28,256			
52.48	Washington County		2.9384	0.0675	3.0059
	Beaverton School District	5.9430	-	2.0869	8.0299
	NW Regional ESD	0.1538		-	0.1538
	Port of Portland	-	0.0701	-	0.0701
	Portland Community College	0.2828	-	0.3803	0.6631
	Tualatin Soil & Water District	-	0.0825	-	0.0825
	Tualatin Valley Fire & Rescue	-	1.9752	0.1411	2.1163
	Total Tax Rate	6.3796	5.0662	2.6758	14.1216

< Code	District	School	Government	Unlimited	Total
052.54	Washington County	-	2.9384	0.0675	3.0059
	Beaverton School District	5.9430	-	2.0869	8.0299
	Clean Water Services	-	-	-	-
	Enhanced Sheriff Patrol	-	1.3165	-	1.3165
	Metro	-	0.1926	0.3774	0.5700
	North Bethany Service District	-	1.2500	-	1.2500
	NW Regional ESD	0.1538	-	-	0.1538
	Port of Portland	-	0.0701	-	0.0701
	Portland Community College	0.2828	-	0.3803	0.6631
	Tri-Met	-	-	-	-
	Tualatin Hills Park & Recreation	-	1.3073	0.2905	1.5978
	Tualatin Soil & Water District	-	0.0825	-	0.0825
	Tualatin Valley Fire & Rescue	-	1.9752	0.1411	2.1163
	Tualatin Valley Water District	-	-	-	-
	Urban Road Maintenance	-	0.2456	-	0.2456
	Total Tax Rate	6.3796	9.3782	3.3437	19.1015
	Assessed Value	\$776,212,965	· · · · ·		
52.55	Washington County	-	2.9384	0.0675	3.0059
	Beaverton School District	5.9430	-	2.0869	8.0299
	Clean Water Services	-	-	-	-
	Enhanced Sheriff Patrol	-	1.3165	-	1.3165
	Metro	-	0.1926	0.3774	0.5700
	North Bethany Service District	-	1.2500	-	1.2500
	NW Regional ESD	0.1538	-	-	0.1538
	Port of Portland	-	0.0701	-	0.0701
	Portland Community College	0.2828	-	0.3803	0.6631
	Tri-Met	-	-	-	-
	Tualatin Soil & Water District	-	0.0825	-	0.0825
	Tualatin Valley Fire & Rescue	-	1.9752	0.1411	2.1163
	Tualatin Valley Water District	-	-	-	-
	Urban Road Maintenance	-	0.2456	-	0.2456
	Total Tax Rate	6.3796	8.0709	3.0532	17.5037
	Assessed Value	\$4,650		010002	1,10007
52.56	Washington County	-	2.9384	0.0675	3.0059
	Beaverton School District	5.9430	-	2.0869	8.0299
	North Bethany Service District	-	1.2500	-	1.2500
	NW Regional ESD	0.1538	-	-	0.1538
	Port of Portland	-	0.0701	-	0.0701
	Portland Community College	0.2828	-	0.3803	0.6631
	Tri-Met	-	-	-	-
	Tualatin Hills Park & Recreation	_	1.3073	0.2905	1.5978
	Tualatin Soil & Water District	_	0.0825	-	0.0825
	Tualatin Valley Fire & Rescue	_	1.9752	0.1411	2.1163
			1.5752	0.1411	2.1105
	Total Tax Rate	6.3796	7.6235	2.9663	16.9694
		0.07.50	7.0203		10.0004

k Code	District	School	Government	Unlimited	Total
)52.57	Washington County	-	2.9384	0.0675	3.0059
	Beaverton School District	5.9430	-	2.0869	8.0299
	North Bethany Service District	-	1.2500	-	1.2500
	NW Regional ESD	0.1538	-	-	0.1538
	Port of Portland	_	0.0701	-	0.0701
	Portland Community College	0.2828	-	0.3803	0.6631
	Tri-Met	_	-	-	-
	Tualatin Soil & Water District	-	0.0825	-	0.0825
	Tualatin Valley Fire & Rescue	-	1.9752	0.1411	2.1163
	Total Tax Rate Assessed Value	6.3796 \$4,070,620	6.3162	2.6758	15.3716
52.58	Washington County	_	2.9384	0.0675	3.0059
52.50	Beaverton School District	5.9430	2.3304	2.0869	8.0299
	North Bethany Service District	5.9430	- 1.2500	2.0869	1.2500
	NW Regional ESD	0.1538	-	-	0.1538
	Port of Portland	-	0.0701	-	0.0701
			-		
	Portland Community College	0.2828	-	0.3803	0.6631
	Tri-Met	-		-	
	Tualatin Soil & Water District	-	0.0825		0.0825
	Tualatin Valley Fire & Rescue Tualatin Valley Water District	-	1.9752	0.1411	2.1163
	Total Tax Rate	6.3796	6.3162	2.6758	15.3716
	Assessed Value	\$1,675,610			
52.66	Washington County	-	2.9384	0.0675	3.0059
	Beaverton School District	5.9430	-	2.0869	8.0299
	Enhanced Sheriff Patrol	-	1.3165	-	1.3165
	North Bethany Service District	-	1.2500	-	1.2500
	NW Regional ESD	0.1538	-	-	0.1538
	Port of Portland	-	0.0701	-	0.0701
	Portland Community College	0.2828	-	0.3803	0.6631
	Tri-Met	-	-	-	-
	Tualatin Hills Park & Recreation	-	1.3073	0.2905	1.5978
	Tualatin Soil & Water District	-	0.0825	-	0.0825
	Tualatin Valley Fire & Rescue	-	1.9752	0.1411	2.1163
	Tualatin Valley Water District	-	-	-	-
	Urban Road Maintenance	-	0.2456	-	0.2456
	Total Tax Rate	6.3796	9.1856	2.9663	18.5315

x Code	District	School	Government	Unlimited	Total
052.71	Washington County	-	2.8644	0.0675	2.9319
	Beaverton School District	5.7861	-	2.0827	7.8688
	City of Beaverton	-	4.0869	0.1906	4.2775
	Metro	_	0.1895	0.3774	0.5669
	NW Regional ESD	0.1487	-	-	0.1487
	Port of Portland	-	0.0678	_	0.0678
	Portland Community College	0.2735	-	0.3803	0.6538
	Tualatin Soil & Water District	-	0.0798	-	0.0798
	Tualatin Valley Fire & Rescue	-	1.9250	0.1411	2.0661
	Urban Renewal - Beaverton	-	0.4469	-	0.4469
	Total Tax Rate	6.2083	9.6603	3.2396	19.1082
	Assessed Value	\$5,411,330			
52.72	Washington County	-	2.8644	0.0675	2.9319
32.72	Washington County		2.8644		
	Beaverton School District	5.7861		2.0827	7.8688
	City of Beaverton	-	4.0869	0.1906	4.2775
	Hillsboro School District	-	-	1.3428	1.3428
	Metro	-	0.1895	0.3774	0.5669
	NW Regional ESD	0.1487	-	-	0.1487
	Port of Portland	-	0.0678	-	0.0678
	Portland Community College	0.2735	-	0.3803	0.6538
	Tualatin Soil & Water District	-	0.0798	-	0.0798
	Tualatin Valley Fire & Rescue	-	1.9250	0.1411	2.0661
	Urban Renewal - Beaverton	-	0.4469	-	0.4469
	Total Tax Rate	6.2083	9.6603	4.5824	20.4510
	Assessed Value	\$21,080			
52.73	Washington County	-	2.8644	0.0675	2.9319
	Beaverton School District	5.7861	-	2.0827	7.8688
	City of Beaverton	-	4.0869	0.1906	4.2775
	Clean Water Services	-	-	-	-
	Metro	-	0.1895	0.3774	0.5669
	NW Regional ESD	0.1487	-	-	0.1487
	Port of Portland	-	0.0678	-	0.0678
	Portland Community College	0.2735	-	0.3803	0.6538
	Tualatin Soil & Water District	-	0.0798	-	0.0798
	Tualatin Valley Fire & Rescue	-	1.9250	0.1411	2.0661
	Urban Renewal - Beaverton	-	0.4469	-	0.4469
	Total Tax Rate	6.2083	9.6603	3.2396	19.1082
		0.2000			

Code	District	School	Government	Unlimited	Total
)52.75	Washington County	-	2.8644	0.0675	2.9319
	Beaverton School District	5.7861	-	2.0827	7.8688
	City of Beaverton	-	4.0869	0.1906	4.2775
	Clean Water Services	-	-	-	-
	Metro	-	0.1895	0.3774	0.5669
	NW Regional ESD	0.1487	-	-	0.1487
	Port of Portland	-	0.0678	-	0.0678
	Portland Community College	0.2735	-	0.3803	0.6538
	Tualatin Hills Park & Recreation	-	1.2638	0.2905	1.5543
	Tualatin Soil & Water District	-	0.0798	-	0.0798
	Tualatin Valley Fire & Rescue	-	1.9250	0.1411	2.0661
	Urban Renewal - Beaverton	-	0.4904	-	0.4904
	Total Tax Rate	6.2083	10.9676	3.5301	20.7060
	Assessed Value	\$56,298,820		I	
52.76	Washington County	-	2.8644	0.0675	2.9319
	Beaverton School District	5.7861	-	2.0827	7.8688
	City of Beaverton	-	4.0869	0.1906	4.2775
	Hillsboro School District	-	-	1.3428	1.3428
	Metro	-	0.1895	0.3774	0.5669
	NW Regional ESD	0.1487	-	-	0.1487
	Port of Portland	-	0.0678	-	0.0678
	Portland Community College	0.2735	-	0.3803	0.6538
	Tualatin Hills Park & Recreation	-	1.2638	0.2905	1.5543
	Tualatin Soil & Water District	-	0.0798	-	0.0798
	Tualatin Valley Fire & Rescue	-	1.9250	0.1411	2.0661
	Urban Renewal - Beaverton	-	0.4904	-	0.4904
	Total Tax Rate	6.2083	10.9676	4.8729	22.0488
	Assessed Value	\$7,000	1015070	110725	2210100
52.77	Washington County	-	2.8644	0.0675	2.9319
	Beaverton School District	5.7861	-	2.0827	7.8688
	City of Beaverton	-	4.0869	0.1906	4.2775
	Hillsboro School District Bond	-	-	1.3428	1.3428
	Metro	-	0.1895	0.3774	0.5669
	NW Regional ESD	0.1487	-	-	0.1487
	Port of Portland	-	0.0678	-	0.0678
	Portland Community College	0.2735	-	0.3803	0.6538
	Tualatin Hills Park & Recreation	-	-	-	-
	Tualatin Soil & Water District	-	0.0798	-	0.0798
	Tualatin Valley Fire & Rescue	-	1.9250	0.1411	2.0661
	Urban Renewal - Beaverton	-	0.4469	-	0.4469
	Total Tax Rate	6.2083	9.6603	4.5824	20.4510
		012000	510003		201.010

x Code	District	School	Government	Unlimited	Total
052.78	Washington County	-	2.9384	0.0675	3.0059
	Beaverton School District	5.9430	-	2.0869	8.0299
	Clean Water Services	-	-	-	-
	Enhanced Sheriff Patrol	-	1.3165	-	1.3165
	NW Regional ESD	0.1538	-	-	0.1538
	Port of Portland	-	0.0701	-	0.0701
	Portland Community College	0.2828	-	0.3803	0.6631
	Tri-Met	-	-	-	-
	Tualatin Hills Park & Recreation	_	1.3073	0.2905	1.5978
	Tualatin Soil & Water District	-	0.0825	0.2505	0.0825
	Tualatin Valley Fire & Rescue		1.9752	0.1411	2.1163
	Tualatin Valley Water District		-	-	-
	Urban Road Maintenance			-	0.2456
		-	0.2456	-	0.2450
	Total Tax Rate	6.3796	7.9356	2.9663	17.2815
	Assessed Value	\$1,000	7.5550	2.5005	17.2015
		\$1,000			
	Westington Court		2.0201	0.0075	2.0050
58.02	Washington County	-	2.9384	0.0675	3.0059
	Cornelius Rural Fire District	-	1.0882	-	1.0882
	Hillsboro School District	4.9749	-	2.1321	7.1070
	NW Regional ESD	0.1538	-	-	0.1538
	Port of Portland	-	0.0701	-	0.0701
	Portland Community College	0.2828	-	0.3803	0.6631
	Tualatin Soil & Water District	-	0.0825	-	0.0825
	Total Tax Rate	5.4115	4.1792	2.5799	12.1706
	Assessed Value	\$15,857,810			
		1		I	
58.03	Washington County	-	2.9384	0.0675	3.0059
	Hillsboro School District	4.9749	-	2.1321	7.1070
	NW Regional ESD	0.1538	-	-	0.1538
	Port of Portland	-	0.0701	-	0.0701
	Portland Community College	0.2828	-	0.3803	0.6631
	Tualatin Soil & Water District	-	0.0825	-	0.0825
	Tualatin Valley Fire & Rescue	-	1.9752	0.1411	2.1163
	Total Tax Rate	5.4115	5.0662	2.7210	13.1987
	iotui rux nute	3.4113	5.0002	2.7210	13.130/

x Code	District	School	Government	Unlimited	Total
058.04	Washington County	-	2.9384	0.0675	3.0059
	Gaston Rural Fire District	-	1.7621	-	1.7621
	Hillsboro School District	4.9749	-	2.1321	7.1070
	NW Regional ESD	0.1538	_	-	0.1538
	Port of Portland	-	0.0701	-	0.0701
	Portland Community College	0.2828	_	0.3803	0.6631
	Tualatin Soil & Water District	-	0.0825	-	0.0825
	Total Tax Rate Assessed Value	5.4115 \$16,529,750	4.8531	2.5799	12.8445
58.05	Washington County		2.9384	0.0675	3.0059
-0.05	Hillsboro School District	4.9749	2.9564	2.1321	7.1070
	NW Regional ESD	0.1538	-	-	0.1538
	Port of Portland	-	0.0701	-	0.0701
	Portland Community College	0.2828	-	0.3803	0.6631
	Tri-Met	-	-	-	-
	Tualatin Soil & Water District	-	0.0825	-	0.0825
	Tualatin Valley Fire & Rescue	-	1.9752	0.1411	2.1163
	Tatal Tay Data	E 411E	E 0002	2 7210	12 1007
	Total Tax Rate Assessed Value	5.4115 \$18,080,235	5.0662	2.7210	13.1987
58.06	Washington County	-	2.8448	0.0675	2.9123
	City of Hillsboro	_	5.2338	-	5.2338
	Clean Water Services	-	-	-	-
	Hillsboro School District	4.7458	_	2.1321	6.8779
	Metro	-	0.1886	0.3774	0.5660
	NW Regional ESD	0.1475	-	-	0.1475
	Port of Portland	-	0.0673	-	0.0673
	Portland Community College	0.2711	-	0.3803	0.6514
	Tri-Met	-	-	-	-
	Tualatin Soil & Water District	-	0.0792	-	0.0792
	Urban Renewal - Hillsboro	-	0.5035	-	0.5035
	Total Tax Rate	5.1644	8.9172	2.9573	17.0389
	Assessed Value	\$37,680	0.5172	2.3373	17.0303

x Code	District	School	Government	Unlimited	Total
)58.07	Washington County	-	2.9384	0.0675	3.0059
	Cornelius Rural Fire District	-	1.0882	-	1.0882
	Hillsboro School District	4.9749	-	2.1321	7.1070
	NW Regional ESD	0.1538	_	-	0.1538
	Port of Portland	-	0.0701	_	0.0701
	Portland Community College	0.2828	-	0.3803	0.6631
	Tri-Met	-	-	-	-
	Tualatin Soil & Water District	-	0.0825	-	0.0825
			0.0825	-	0.0825
	Total Tax Rate	5.4115	4 1703	2 5700	12.1706
			4.1792	2.5799	12.1706
	Assessed Value	\$211,130			
58.08	Washington County	-	2.8448	0.0675	2.9123
	City of Hillsboro	-	5.2338	-	5.2338
	Hillsboro School District	4.7458	-	2.1321	6.8779
	NW Regional ESD	0.1475	-	-	0.1475
	Port of Portland	-	0.0673	-	0.0673
	Portland Community College	0.2711	-	0.3803	0.6514
	Tri-Met	-	-	-	-
	Tualatin Soil & Water District	-	0.0792	-	0.0792
	Urban Renewal - Hillsboro	-	0.4995	-	0.4995
	Total Tax Rate	5.1644	8.7246	2.5799	16.4689
	Assessed Value	\$10,330			
70.02	Washington County	-	2.9384	0.0675	3.0059
	Hillsboro School District	4.9749	-	2.1321	7.1070
	NW Regional ESD	0.1538	-	-	0.1538
	Port of Portland	-	0.0701	-	0.0701
	Portland Community College	0.2828	-	0.3803	0.6631
	Tualatin Soil & Water District	-	0.0825	-	0.0825
	Total Tax Rate	5.4115	3.0910	2.5799	11.0824
		\$22,145,299			

x Code	District	School	Government	Unlimited	Total
070.03	Washington County	-	2.9384	0.0675	3.0059
	Hillsboro School District	4.9749		2.1321	7.1070
	NW Regional ESD	0.1538	-	-	0.1538
	Port of Portland	-	0.0701	-	0.0701
	Portland Community College	0.2828	_	0.3803	0.6631
	Tualatin Soil & Water District	-	0.0825	-	0.0825
	Tualatin Valley Fire & Rescue	-	1.9752	0.1411	2.1163
	Total Tax Rate	5.4115	5.0662	2.7210	13.1987
	Assessed Value	\$130,759,396			
070.04	Washington County	-	2.9384	0.0675	3.0059
	Hillsboro School District	4.9749	-	2.1321	7.1070
	NW Regional ESD	0.1538	-	-	0.1538
	Port of Portland	-	0.0701	-	0.0701
	Portland Community College	0.2828	-	0.3803	0.6631
	Tualatin Soil & Water District	-	0.0825	-	0.0825
	Total Tax Rate	5.4115	3.0910	2.5799	11.0824
L	Assessed Value	\$39,040,487	3.0910	2.3735	11.0024
		<i>\$55,646,467</i>			
070.05	Washington County	-	2.9384	0.0675	3.0059
	Hillsboro School District	4.9749	-	2.1321	7.1070
	NW Regional ESD	0.1538	-	-	0.1538
	Port of Portland	-	0.0701	-	0.0701
	Portland Community College	0.2828	-	0.3803	0.6631
	Tualatin Soil & Water District	-	0.0825	-	0.0825
	Tualatin Valley Fire & Rescue	-	1.9752	0.1411	2.1163
l		5.4115	5.0662	2.7210	13.1987

x Code	District	School	Government	Unlimited	Total
070.07	Washington County	-	2.9384	0.0675	3.0059
	Clean Water Services	-	-	-	-
	Hillsboro School District	4.9749	_	2.1321	7.1070
	NW Regional ESD	0.1538	-	-	0.1538
	Port of Portland	-	0.0701	-	0.0701
	Portland Community College	0.2828	-	0.3803	0.6631
	Tualatin Soil & Water District	-	0.0825	-	0.0825
	Tualatin Valley Fire & Rescue	-	1.9752	0.1411	2.1163
	Total Tax Rate	5.4115	5.0662	2.7210	13.1987
	Assessed Value	\$184,670			
070.13	Washington County	-	2.9384	0.0675	3.0059
	Banks Rural Fire District	-	2.0531	0.4493	2.5024
	Hillsboro School District	4.9749	-	2.1321	7.1070
	NW Regional ESD	0.1538		-	0.1538
	Port of Portland	-	0.0701	-	0.0701
	Portland Community College	0.2828	-	0.3803	0.6631
	Tualatin Soil & Water District	-	0.0825	-	0.0825
	Total Tax Rate	5.4115	5.1441	3.0292	13.5848
	Assessed Value	\$14,369,100	3.141	3.0232	13.3040
		<i>\</i> 2.)000)200			
070.14	Washington County	-	2.5770	0.0675	2.6445
	City of North Plains	-	1.8222	-	1.8222
	Clean Water Services	-	-	-	-
	Hillsboro School District	4.1752	-	2.1321	6.3073
	NW Regional ESD	0.1291	-	-	0.1291
	Port of Portland	-	0.0589	-	0.0589
	Portland Community College	0.2374	-	0.3803	0.6177
	Tualatin Soil & Water District	-	0.0693	-	0.0693
	Tualatin Valley Fire & Rescue	-	1.7300	0.1411	1.8711
	Urban Renewal - North Plains	-	1.8498	-	1.8498
	Total Tax Rate	4.5417	8.1072	2.7210	15.3699
			512072		10.0000

ax Code	District	School	Government	Unlimited	Total
070.15	Washington County	-	2.5770	0.0675	2.6445
	City of North Plains	-	1.8222	-	1.8222
	Clean Water Services	-	-	-	-
	Hillsboro School District	4.1752	-	2.1321	6.3073
	NW Regional ESD	0.1291	-	_	0.1291
	Port of Portland	-	0.0589	-	0.0589
	Portland Community College	0.2374	-	0.3803	0.6177
	Tualatin Soil & Water District	-	0.0693	-	0.0693
	Tualatin Valley Fire & Rescue	-	1.7300	0.1411	1.8711
	Urban Renewal - North Plains	-	1.8498	-	1.8498
	Total Tax Rate	4.5417	8.1072	2.7210	15.3699
	Assessed Value	\$75,627,992			
070.17	Washington County	-	2.5770	0.0675	2.6445
RAILROAD	City of North Plains	-	1.8222	-	1.8222
	Clean Water Services	-	-	-	-
	Hillsboro School District	4.1752	-	2.1321	6.3073
	NW Regional ESD	0.1291	-	-	0.1291
	Port of Portland	-	0.0589	-	0.0589
	Portland Community College	0.2374	-	0.3803	0.6177
	Tualatin Soil & Water District	-	0.0693	-	0.0693
	Urban Renewal - North Plains	-	1.6046	-	1.6046
			6 1000	2 5700	40.0500
	Total Tax Rate	4.5417	6.1320	2.5799	13.2536
	Assessed Value	\$148,000			
070.22	Washington County	-	2.5770	0.0675	2.6445
J, J.L.L	City of North Plains	-	1.8222	-	1.8222
	Hillsboro School District	4.1752	-	2.1321	6.3073
	NW Regional ESD	0.1291	-	-	0.1291
	Port of Portland	-	0.0589	-	0.0589
	Portland Community College	0.2374	-	0.3803	0.6177
	Tualatin Soil & Water District	-	0.0693	-	0.0693
	Tualatin Valley Fire & Rescue	-	1.7300	0.1411	1.8711
	Urban Renewal - North Plains	-	1.8498	-	1.8498
	Total Tax Pata	A 5417	0 1072	2 7210	15 2600
	Total Tax Rate	4.5417	8.1072	2.7210	15.3699

x Code	District	School	Government	Unlimited	Total
070.23	Washington County	-	2.5770	0.0675	2.6445
	City of North Plains	-	1.8222	-	1.8222
	Hillsboro School District	4.1752	-	2.1321	6.3073
	NW Regional ESD	0.1291	-	-	0.1291
	Port of Portland	-	0.0589	-	0.0589
	Portland Community College	0.2374	-	0.3803	0.6177
	Tualatin Soil & Water District	_	0.0693	-	0.0693
	Tualatin Valley Fire & Rescue	-	1.7300	0.1411	1.8711
	Urban Renewal - North Plains	-	1.8498	-	1.8498
	Total Tax Rate	4.5417	8.1072	2.7210	15.3699
l	Assessed Value	\$42,940			
088.02	Washington County	-	2.9384	0.0675	3.0059
	NW Regional ESD	0.1538	-	-	0.1538
	Port of Portland	-	0.0701	-	0.0701
	Portland Community College	0.2828	-	0.3803	0.6631
	Sherwood School District	4.8123	-	3.7189	8.5312
	Tualatin Soil & Water District	-	0.0825	-	0.0825
	Tualatin Valley Fire & Rescue	-	1.9752	0.1411	2.1163
	Total Tax Rate	5.2489	5.0662	4.3078	14.6229
l	Assessed Value	\$381,024,441			
		1			
088.03	Washington County	-	2.9384	0.0675	3.0059
	NW Regional ESD	0.1538	-	-	0.1538
	Port of Portland	-	0.0701	-	0.0701
	Portland Community College	0.2828	-	0.3803	0.6631
	Sherwood School District	4.8123	-	3.7189	8.5312
	Tualatin Soil & Water District	-	0.0825	-	0.0825
	Tualatin Valley Fire & Rescue	-	1.9752	0.1411	2.1163
	Total Tax Rate	5.2489	5.0662	4.3078	14.6229
	Assessed Value	\$26,281,825			

Fax Code	District	School	Government	Unlimited	Total
088.04	Washington County	-	2.9384	0.0675	3.0059
088.04 Railroad	NW Regional ESD	0.1538	-	-	0.1538
	Port of Portland	-	0.0701	-	0.0701
	Portland Community College	0.2828	-	0.3803	0.6631
	Sherwood School District	4.8123	-	3.7189	8.5312
	Tualatin Soil & Water District	-	0.0825	-	0.0825
	Total Tax Rate	5.2489	3.0910	4.1667	12.5066
	Assessed Value	\$610,754	3.0910	4.1667	12.5066
	ABJEBSEN VAINE	<i>JUIU,134</i>			
088.08	Washington County	-	2.7677	0.0675	2.8352
	City of Wilsonville	-	2.0919	-	2.0919
	Metro	-	0.1763	0.3774	0.5537
	NW Regional ESD	0.1379	-	-	0.1379
	Port of Portland	-	0.0583	-	0.0583
	Portland Community College	0.2614	-	0.3803	0.6417
	Sherwood School District	4.3581		3.7189	8.0770
	Tualatin Soil & Water District	-	0.0763	-	0.0763
	Tualatin Valley Fire & Rescue	-	1.7144	0.1411	1.8555
	Urban Renewal - Wilsonville	-	1.3860	-	1.3860
	Total Tax Rate	4.7574	8.2709	4.6852	17.7135
	Assessed Value	\$152,413,753			
088.09	Washington County	-	2.9384	0.0675	3.0059
	Clean Water Services	-	-	-	-
	Enhanced Sheriff Patrol	-	1.3165	-	1.3165
	Metro	-	0.1926	0.3774	0.5700
	NW Regional ESD	0.1538	-	-	0.1538
	Port of Portland	-	0.0701	-	0.0701
	Portland Community College	0.2828	-	0.3803	0.6631
	Sherwood School District	4.8123	-	3.7189	8.5312
	Tri-Met	-	-	-	-
	Tualatin Soil & Water District	-	0.0825	-	0.0825
	Tualatin Valley Fire & Rescue	-	1.9752	0.1411	2.1163
	Urban Road Maintenance	-	0.2456	-	0.2456
		F 3490	C 9300	4 (952	16.7550
	Total Tax Rate	5.2489	6.8209	4.6852	10.7550

x Code	District	School	Government	Unlimited	Total
088.10	Washington County	-	2.7366	0.0615	2.7981
	City of Sherwood	-	3.0015	-	3.0015
	Clean Water Services	-	-	-	-
	Metro	-	0.1840	0.3435	0.5275
	NW Regional ESD	0.1400	_	-	0.1400
	Port of Portland	-	0.0639	-	0.0639
	Portland Community College	0.2575	-	0.3462	0.6037
	Sherwood School District	4.3803	_	3.3850	7.7653
	Tri-Met	-	_	-	-
	Tualatin Soil & Water District	-	0.0751	-	0.0751
	Tualatin Valley Fire & Rescue	_	1.8383	0.1285	1.9668
	Urban Renewal - Sherwood	-	1.5485	-	1.5485
					1.3403
	Total Tax Rate	4.7778	9.4479	4.2647	18.4904
	Assessed Value	\$2,048,060,324			
			1		
88.11	Washington County	-	2.9384	0.0675	3.0059
	Enhanced Sheriff Patrol	-	1.3165	-	1.3165
	Metro	-	0.1926	0.3774	0.5700
	NW Regional ESD	0.1538	-	-	0.1538
	Port of Portland	-	0.0701	-	0.0701
	Portland Community College	0.2828	-	0.3803	0.6631
	Sherwood School District	4.8123	-	3.7189	8.5312
	Tri-Met	-	-	-	-
	Tualatin Soil & Water District	-	0.0825	-	0.0825
	Tualatin Valley Fire & Rescue	-	1.9752	0.1411	2.1163
	Urban Road Maintenance	-	0.2456	-	0.2456
	Total Tax Rate	5.2489	6.8209	4.6852	16.7550
	Assessed Value	\$168,529	0.8209	4.0652	10.7550
88.12	Washington County	-	2.7366	0.0615	2.7981
LROAD	City of Sherwood	-	3.0015	-	3.0015
	Clean Water Services	-	-	-	-
	Metro	-	0.1840	0.3435	0.5275
	NW Regional ESD	0.1400	-	-	0.1400
	Port of Portland	-	0.0639	-	0.0639
	Portland Community College	0.2575	-	0.3462	0.6037
	Sherwood School District	4.3803	-	3.3850	7.7653
	Tri-Met	-	-	-	-
	Tualatin Soil & Water District	-	0.0751	-	0.0751
	Urban Renewal - Sherwood	-	1.3990	-	1.3990
	Total Tax Rate	4.7778	7.4601	4.1362	16.3741

x Code	District	School	Government	Unlimited	Total
088.13	Washington County	_	2.9384	0.0675	3.0059
	Metro	_	0.1926	0.3774	0.5700
	NW Regional ESD	0.1538	-	-	0.1538
	Port of Portland	-	0.0701	-	0.0701
	Portland Community College	0.2828	_	0.3803	0.6631
	Sherwood School District	4.8123	-	3.7189	8.5312
	Tri-Met	_	_	-	-
	Tualatin Soil & Water District	-	0.0825	-	0.0825
	Tualatin Valley Fire & Rescue	-	1.9752	0.1411	2.1163
	Total Tax Rate	5.2489	5.2588	4.6852	15.1929
	Assessed Value	\$139,455,388			
88.14	Washington County	-	2.9384	0.0675	3.0059
	NW Regional ESD	0.1538	-	-	0.1538
	Port of Portland	-	0.0701	-	0.0701
	Portland Community College	0.2828	-	0.3803	0.6631
	Sherwood School District	4.8123	-	3.7189	8.5312
	Tri-Met	-	-	-	-
	Tualatin Soil & Water District	-	0.0825	-	0.0825
	Tualatin Valley Fire & Rescue	-	1.9752	0.1411	2.1163
	Total Tax Rate	5.2489	5.0662	4.3078	14.6229
	Assessed Value	\$49,530,398	5.0002	4.3078	14.0225
88.15	Washington County	-	2.9384	0.0675	3.0059
-	City of Tualatin	-	2.2665	0.5980	2.8645
	Clean Water Services	-	-	-	-
	Metro	-	0.1926	0.3774	0.5700
	NW Regional ESD	0.1538	-	-	0.1538
	Port of Portland	-	0.0701	-	0.0701
	Portland Community College	0.2828	-	0.3803	0.6631
	Sherwood School District	4.8123	_	3.7189	8.5312
	Tri-Met	-	_	-	-
	Tualatin Soil & Water District	-	0.0825	-	0.0825
	Tualatin Valley Fire & Rescue	-	1.9752	0.1411	2.1163
		- F 2/00	7 5350	E 2022	40.0574
	Total Tax Rate	5.2489	7.5253	5.2832	18.0574

Tax Code	District	School	Government	Unlimited	Total
088.16	Washington County	_	2.9384	0.0675	3.0059
088.16 AILROAD	City of Tualatin	_	2.2665	0.5980	2.8645
	Clean Water Services	_	-	-	-
	Metro	_	0.1926	0.3774	0.5700
	NW Regional ESD	0.1538	-	-	0.1538
	Port of Portland	-	0.0701	_	0.0701
	Portland Community College	0.2828	-	0.3803	0.6631
	Sherwood School District	4.8123		3.7189	8.5312
	Tri-Met	-	-	5.7105	-
	Tualatin Soil & Water District		0.0825	-	0.0825
			0.0825	_	0.0825
	Total Tax Rate	5.2489	5.5501	5.1421	15.9411
	Assessed Value	\$190,000	· · · ·		
		- 1		,	
088.17	Washington County	-	2.9384	0.0675	3.0059
RAILROAD	Clean Water Services	-	-	-	-
	Enhanced Sheriff Patrol	-	1.3165	-	1.3165
	Metro	-	0.1926	0.3774	0.5700
	NW Regional ESD	0.1538	-	-	0.1538
	Port of Portland	-	0.0701	-	0.0701
	Portland Community College	0.2828	-	0.3803	0.6631
	Sherwood School District	4.8123	-	3.7189	8.5312
	Tri-Met	-	-	-	-
	Tualatin Soil & Water District	-	0.0825	-	0.0825
	Urban Road Maintenance	-	0.2456	-	0.2456
	Total Tax Rate	5.2489	4.8457	4.5441	14.6387
	Assessed Value	\$224,000			
088.18	Washington County	-	2.7677	0.0675	2.8352
	City of Wilsonville	-	2.0919	-	2.0919
	Metro	-	0.1763	0.3774	0.5537
	NW Regional ESD	0.1379	-	-	0.1379
	Port of Portland	-	0.0583	-	0.0583
	Portland Community College	0.2614	-	0.3803	0.6417
	Sherwood School District	4.3581	_	3.7189	8.0770
	Tri-Met	-	_	-	-
	Tualatin Soil & Water District	-	0.0763	-	0.0763
	Tualatin Valley Fire & Rescue	-	1.7144	0.1411	1.8555
	Urban Renewal - Wilsonville	-	1.3860	-	1.3860
	Total Tax Rate	4.7574	8.2709	4.6852	17.7135
l		4./3/4	0.4/07	9.0032	1/./133

x Code	District	School	Government	Unlimited	Total
088.20	Washington County	-	2.7366	0.0615	2.7981
	City of Sherwood	-	3.0015	-	3.0015
	Clean Water Services	-	_	-	-
	Metro	-	0.1840	0.3435	0.5275
	NW Regional ESD	0.1400	-	-	0.1400
	Port of Portland	-	0.0639	-	0.0639
	Portland Community College	0.2575	-	0.3462	0.6037
	Sherwood School District	4.3803	-	3.3850	7.7653
	Tri-Met	-	<u> </u>	-	-
	Tualatin Soil & Water District		0.0751	-	0.0751
	Tualatin Valley Fire & Rescue		1.8383	0.1285	1.9668
	Urban Renewal - Sherwood	-	1.5485	-	1.5485
		-	1.5465	-	1.5465
	Total Tax Rate	4.7778	9.4479	4.2647	18.4904
	Assessed Value	\$19,272,916	5.4475	4.2047	10.4504
		<i><i>J</i>1<i>J</i>,<i>Z</i>7<i>Z</i>,<i>J</i>10</i>			
88.21	Washington County	-	2.7366	0.0615	2.7981
	City of Sherwood	-	3.0015	-	3.0015
	NW Regional ESD	0.1400	-	-	0.1400
	Port of Portland	-	0.0639	-	0.0639
	Portland Community College	0.2575	-	0.3462	0.6037
	Sherwood School District	4.3803	-	3.3850	7.7653
	Tri-Met	-	-	-	-
	Tualatin Soil & Water District	-	0.0751	-	0.0751
	Tualatin Valley Fire & Rescue	-	1.8383	0.1285	1.9668
	Urban Renewal - Sherwood	-	1.5060	-	1.5060
	Total Tax Rate	4.7778	9.2214	3.9212	17.9204
	Assessed Value	\$731,660	5.2214	J.J	17.5204
		<i> </i>			
			0 7000	0.0015	2 7004
88.22	Washington County	-	2.7366	0.0615	2.7981
	City of Sherwood	-	3.0015	-	3.0015
	NW Regional ESD	0.1400	-	-	0.1400
	Port of Portland	-	0.0639	-	0.0639
	Portland Community College	0.2575	-	0.3462	0.6037
	Sherwood School District	4.3803	-	3.3850	7.7653
	Tualatin Soil & Water District	-	0.0751	-	0.0751
	Tualatin Valley Fire & Rescue	-	1.8383	0.1285	1.9668
	Urban Renewal - Sherwood	-	1.5060	-	1.5060
	Total Tax Rate	4.7778	9.2214	3.9212	17.9204
			VIEL 17	0.0212	1,17207

x Code	District	School	Government	Unlimited	Total
088.23	Washington County	-	2.7366	0.0615	2.7981
	City of Sherwood	_	3.0015	-	3.0015
	Metro	_	0.1840	0.3435	0.5275
	NW Regional ESD	0.1400	-	-	0.1400
	Port of Portland	-	0.0639	-	0.0639
	Portland Community College		0.2575	0.3462	0.6035
	Sherwood School District		4.3803	3.3850	7.7653
	Tri-Met		-	-	-
	Tualatin Soil & Water District		0.0751	-	0.0751
	Tualatin Valley Fire & Rescue		1.8383	0.1285	1.9668
	Urban Renewal - Sherwood	-	1.5485	-	1.5485
			1.3405		1.5405
	Total Tax Rate	0.1400	14.0857	4.2647	18.4904
	Assessed Value	\$1,046,820			
00.25	Mashington Count		2 7266	0.0015	2 7004
88.25	Washington County	-	2.7366	0.0615	2.7981
	City of Sherwood	-	3.0015	-	3.0015
	Metro	-	0.1840	0.3435	0.5275
	NW Regional ESD	0.1400	-	-	0.1400
	Port of Portland	-	0.0639	-	0.0639
	Portland Community College	0.2575	-	0.3462	0.6037
	Sherwood School District	4.3803	-	3.3850	7.7653
	Tri-Met	-	-	-	-
	Tualatin Soil & Water District	-	0.0751	-	0.0751
	Tualatin Valley Fire & Rescue	-	1.8383	0.1285	1.9668
	Urban Renewal - Sherwood	-	1.5485	-	1.5485
		_			
	Total Tax Rate	4.7778	9.4479	4.2647	18.4904
	Assessed Value	\$1,099,392			
88.26	Washington County		2.7366	0.0615	2.7981
	City of Sherwood		3.0015	-	3.0015
	NW Regional ESD	0.1400	-	-	0.1400
	Port of Portland	-	0.0639	_	0.0639
	Portland Community College	0.2575	-	0.3462	0.6037
	Sherwood School District	4.3803	-	3.3850	7.7653
	Tri-Met	-	-	-	-
	Tualatin Soil & Water District	-	0.0751	-	0.0751
	Tualatin Valley Fire & Rescue	-	1.8383	0.1285	1.9668
	Urban Renewal - Sherwood	-	1.5060	-	1.5060
			1.5000		1.5000
	Total Tax Rate	4.7778	9.2214	3.9212	17.9204

x Code	District	School	Government	Unlimited	Total
088.28	Washington County	-	2.9384	0.0675	3.0059
	City of Tualatin	-	2.2665	0.5980	2.8645
	Metro	_	0.1926	0.3774	0.5700
	NW Regional ESD	0.1538	-	-	0.1538
	Port of Portland	-	0.0701	-	0.0701
	Portland Community College	0.2828	-	0.3803	0.6631
	Sherwood School District	4.8123	-	3.7189	8.5312
	Tri-Met	4.8125	-		-
				-	
	Tualatin Soil & Water District	-	0.0825	-	0.0825
	Tualatin Valley Fire & Rescue	-	1.9752	0.1411	2.1163
	Total Tax Rate	5.2489	7.5253	5.2832	18.0574
	Assessed Value	\$101,820,000			
088.29	Washington County	-	2.9384	0.0675	3.0059
88.29	Clean Water Services	_	-	-	-
	Metro		0.1926	0.3774	0.5700
	NW Regional ESD	0.1538	-	-	0.1538
	Port of Portland	-		-	
			0.0701		0.0701
	Portland Community College	0.2828	-	0.3803	0.6631
	Sherwood School District	4.8123	-	3.7189	8.5312
	Tri-Met	-	-	-	-
	Tualatin Soil & Water District	-	0.0825	-	0.0825
	Tualatin Valley Fire & Rescue	-	1.9752	0.1411	2.1163
	Total Tax Rate	5.2489	5.2588	4.6852	15.1929
	Assessed Value	\$139,890	5.2500		13.1325
088.30	Washington County	-	2.7366	0.0615	2.7981
	City of Sherwood	-	3.0015	-	3.0015
	Clean Water Services	-	-	-	-
	Metro	-	0.1840	0.3435	0.5275
	NW Regional ESD	0.1400	-	-	0.1400
	Port of Portland	-	0.0639	-	0.0639
	Portland Community College	0.2575	-	0.3462	0.6037
	Sherwood School District	4.3803	-	3.3850	7.7653
	Tri-Met	-	_	-	-
	Tualatin Soil & Water District	_	0.0751	-	0.0751
	Tualatin Valley Fire & Rescue		1.8383	0.1285	1.9668
	Urban Renewal - Sherwood	-	1.5485	-	1.5485
			1.5465		1.5465
	Total Tax Rate	4.7778	9.4479	4.2647	18.4904

ax Code	District	School	Government	Unlimited	Total
088.31	Washington County	-	2.7366	0.0615	2.7981
RAILROAD	City of Sherwood	-	3.0015	-	3.0015
	Clean Water Services	-	-	-	-
	Metro	-	0.1840	0.3435	0.5275
	NW Regional ESD	0.1400	-	-	0.1400
	Port of Portland	-	0.0639	-	0.0639
	Portland Community College	0.2575	-	0.3462	0.6037
	Sherwood School District	4.3803	-	3.3850	7.7653
	Tri-Met	-	-	-	-
	Tualatin Soil & Water District	-	0.0751	-	0.0751
	Urban Renewal - Sherwood	-	1.3990	-	1.3990
	Total Tax Rate	4.7778	7.4601	4.1362	16.3741
	Assessed Value	\$89,700			
088 33	Washington County	-	2.7366	0.0615	2.7981
)88.32	Washington County City of Sherwood	-	3.0015	-	3.0015
	Clean Water Services	-	-	-	-
		-		-	
	Metro NW Regional ESD	0.1400	0.1840	0.3435	0.5275 0.1400
	Port of Portland	-		-	
			0.0639		0.0639
	Portland Community College	0.2575	-	0.3462	0.6037
	Sherwood School District	4.3803	-	3.3850 -	7.7653
	Tualatin Soil & Water District	-	0.0751		0.0751
	Tualatin Valley Fire & Rescue	-	1.8383	0.1285	1.9668
	Urban Renewal - Sherwood	-	1.5485	-	1.5485
	Tabel Tau Data	4 7770	0.4470	4 26 47	10 4004
	Total Tax Rate Assessed Value	4.7778 \$452,000	9.4479	4.2647	18.4904
	Assessed value	<i>\$432,000</i>			
ILROAD	Washington County	-	2.7366	0.0615	2.7981
-	City of Sherwood	-	3.0015	-	3.0015
	Clean Water Services	-	-	-	-
	NW Regional ESD	0.1400	-	-	0.1400
	Port of Portland	-	0.0639	-	0.0639
	Portland Community College	0.2575	-	0.3462	0.6037
	Sherwood School District	4.3803	_	3.3850	7.7653
	Tualatin Soil & Water District	-	0.0751	-	0.0751
	Tualatin Valley Fire & Rescue	_	1.8383	0.1285	1.9668
	Urban Renewal - Sherwood	-	1.5060	-	1.5060
	Total Tax Rate	4.7778	9.2214	3.9212	17.9204

x Code	District	School	Government	Unlimited	Total
88.34	Washington County	-	2.7677	0.0675	2.8352
	City of Wilsonville	_	2.0919	-	2.0919
	Metro	-	0.1763	0.3774	0.5537
	NW Regional ESD	0.1379		-	0.1379
	Port of Portland	_	0.0583	_	0.0583
	Portland Community College	0.2614	-	0.3803	0.6417
	Sherwood School District	4.3581	_	3.7189	8.0770
	Tri-Met	-	-	-	-
	Tualatin Soil & Water District	-	0.0763	-	0.0763
	Tualatin Valley Fire & Rescue	_	1.7144	0.1411	1.8555
	Urban Renewal - Wilsonville	-	1.3860	-	1.3860
	Total Tax Rate	4.7574	8.2709	4.6852	17.7135
	Assessed Value	\$662,903		I	
88.38	Washington County	-	2.7677	0.0675	2.8352
	City of Wilsonville	-	2.0919	-	2.0919
	Clackamas ESD	0.3043	-	-	0.3043
	Metro	-	0.1763	0.3774	0.5537
	Port of Portland	-	0.0583	-	0.0583
	Portland Community College	0.2614	-	0.3803	0.6417
	Sherwood School District	4.3581	-	3.7189	8.0770
	Tualatin Soil & Water District	-	0.0763	-	0.0763
	Tualatin Valley Fire & Rescue	-	1.7144	0.1411	1.8555
	Urban Renewal - Wilsonville	-	1.4345	-	1.4345
	Total Tax Rate	4.9238	8.3194	4.6852	17.9284
	Assessed Value	\$28,120,212			
88.39	Washington County	-	2.7677	0.0675	2.8352
	NW Regional ESD	0.1379	-	-	0.1379
	Port of Portland	-	0.0697	-	0.0697
	Portland Community College	0.2614	-	0.3803	0.6417
	Sherwood School District	4.3581	-	3.7189	8.0770
	Tualatin Soil & Water District	-	0.0763	-	0.0763
	Tualatin Valley Fire & Rescue	-	1.9651	0.1411	2.1062
	Urban Renewal - Wilsonville	-	0.6789	-	0.6789
			0.0705		0.0705
	Total Tax Rate	4.7574	5.5577	4.3078	14.6229
	Assessed Value	\$14,578,124			

x Code	District	School	Government	Unlimited	Total
88.40	Washington County	-	2.7677	0.0675	2.8352
088.40	City of Wilsonville	_	2.0919	-	2.0919
	Metro	_	0.1763	0.3774	0.5537
	NW Regional ESD	0.1379	-	-	0.1379
	Port of Portland	-	0.0583	-	0.0583
	Portland Community College	0.2614	-	0.3803	0.6417
	Sherwood School District	4.3581	_	3.7189	8.0770
	Tualatin Soil & Water District	-	0.0763	-	0.0763
	Tualatin Valley Fire & Rescue	-	1.7144	0.1411	1.8555
	Urban Renewal - Wilsonville	-	1.3860	-	1.3860
	Total Tax Rate	4.7574	8.2709	4.6852	17.7135
	Assessed Value	\$106,717,942			
88.43	Washington County	-	2.7677	0.0675	2.8352
	Metro	-	0.1921	0.3774	0.5695
	NW Regional ESD	0.1379	-	-	0.1379
	Port of Portland	-	0.0697	-	0.0697
	Portland Community College	0.2614	-	0.3803	0.6417
	Sherwood School District	4.3581	-	3.7189	8.0770
	Tualatin Soil & Water District	-	0.0763	-	0.0763
	Tualatin Valley Fire & Rescue Urban Renewal - Wilsonville	-	1.9651	0.1411	2.1062
	Total Tax Rate	4.7574	5.7503	4.6852	15.1929
	Assessed Value	\$4,856,695	5.7503	4.0852	15.1929
		<i>ϕ</i> 1,000,000			
88.44	Washington County	-	2.7677	0.0675	2.8352
	City of Wilsonville	-	2.0919	-	2.0919
	Metro	-	0.1763	0.3774	0.5537
	NW Regional ESD	0.1379	-	-	0.1379
	Port of Portland	-	0.0583	-	0.0583
	Portland Community College	0.2614	-	0.3803	0.6417
	Sherwood School District	4.3581	-	3.7189	8.0770
	Tri-Met	-	-	-	-
	Tualatin Soil & Water District	-	0.0763	-	0.0763
	Tualatin Valley Fire & Rescue	-	1.7144	0.1411	1.8555
	Urban Renewal - Wilsonville	-	1.3860	-	1.3860
	Total Tax Rate	4.7574	8.2709	4.6852	17.7135
	TOLATTAX RALE	4./3/4	0.2703	7.0032	17.7133

x Code	District	School	Government	Unlimited	Total
088.45	Washington County	-	2.7677	0.0675	2.8352
	City of Wilsonville	_	2.0919	-	2.0919
	Metro	-	0.1763	0.3774	0.5537
	NW Regional ESD	0.1379	-	-	0.1379
	Port of Portland	-	0.0583	-	0.0583
	Portland Community College	0.2614	-	0.3803	0.6417
	Sherwood School District	4.3581	-	3.7189	8.0770
	Tualatin Soil & Water District	-	0.0763	-	0.0763
	Tualatin Valley Fire & Rescue	-	1.7144	0.1411	1.8555
	Urban Renewal - Wilsonville	-	1.3860	-	1.3860
	Total Tax Rate	4.7574	8.2709	4.6852	17.7135
	Assessed Value	\$2,022,660			
			1	1	
88.46	Washington County	-	2.7677	0.0675	2.8352
	City of Wilsonville	-	2.0919	-	2.0919
	NW Regional ESD	0.1379	-	-	0.1379
	Port of Portland	-	0.0583	-	0.0583
	Portland Community College	0.2614	-	0.3803	0.6417
	Sherwood School District	4.3581	-	3.7189	8.0770
	Tualatin Soil & Water District	-	0.0763	-	0.0763
	Tualatin Valley Fire & Rescue	-	1.7144	0.1411	1.8555
	Urban Renewal - Wilsonville		1.3697		1.3697
	Total Tay Poto	A 7574	8.0783	4.3078	17 1/25
	Total Tax Rate Assessed Value	4.7574 \$100,000	8.0783	4.3078	17.1435
88.47	Washington County	-	2.7366	0.0615	2.7981
	City of Sherwood	-	3.0015	-	3.0015
	Clean Water Services	-	-	-	-
	Metro	-	0.1840	0.3435	0.5275
	NW Regional ESD	0.1400	-	-	0.1400
	Port of Portland	-	0.0639	-	0.0639
	Portland Community College	0.2575	-	0.3462	0.6037
	Sherwood School District	4.3803	-	3.3850	7.7653
	Tri-Met	-	-	-	-
	Tualatin Soil & Water District	-	0.0751	-	0.0751
	Tualatin Valley Fire & Rescue	-	1.8383	0.1285	1.9668
	Urban Renewal - Sherwood	-	1.5485	-	1.5485
	Urban Road Maintenance	-	0.2456	-	0.2456
	Total Tax Rate	4.7778	9.6935	4.2647	18.7360

k Code	District	School	Government	Unlimited	Total
01.01	Washington County	-	2.7677	0.0675	2.8352
	City of Wilsonville	-	2.0919	-	2.0919
	Metro	-	0.1763	0.3774	0.5537
	NW Regional ESD	0.1379	-	-	0.1379
	Port of Portland	-	0.0583	-	0.0583
	Portland Community College	0.2614	-	0.3803	0.6417
	Tualatin Soil & Water District	-	0.0763	-	0.0763
	Tualatin Valley Fire & Rescue	-	1.7144	0.1411	1.8555
	West Linn School District	5.3786	-	2.6782	8.0568
	Urban Renewal - Wilsonville	-	1.9216	-	1.9216
	Total Tax Rate	5.7779	8.8065	3.6445	18.2289
	Assessed Value	\$39,500			
				T	
01.02	Washington County	-	2.9384	0.0675	3.0059
	Clackamas ESD	0.3687	-	-	0.3687
	Metro	-	0.1926	0.3774	0.5700
	Port of Portland	-	0.0701	-	0.0701
	Portland Community College	0.2828	-	0.3803	0.6631
	Tri-Met	-	-	-	-
	Tualatin Soil & Water District	-	0.0825	-	0.0825
	Tualatin Valley Fire & Rescue West Linn School District	-	1.9752	0.1411	2.1163
		6.3684		2.6782	9.0466
	Total Tax Rate	7.0199	5.2588	3.6445	15.9232
	Assessed Value	\$24,042,062			
01.03	Washington County	-	2.7677	0.0675	2.8352
	City of Wilsonville	-	2.0919	-	2.0919
	Clackamas ESD	0.3043	-	-	0.3043
	Metro	-	0.1763	0.3774	0.5537
	Port of Portland	-	0.0583	-	0.0583
	Portland Community College	0.2614	-	0.3803	0.6417
	Tualatin Soil & Water District	-	0.0763	-	0.0763
	Tualatin Valley Fire & Rescue	-	1.7144	0.1411	1.8555
	West Linn School District	5.3786	-	2.6782	8.0568
	Urban Renewal - Wilsonville	-	1.9701	-	1.9701
		5.9443	0.0550	2 6445	18.4438
	Total Tax Rate	5.9445	8.8550	3.6445	10.4430

x Code	District	School	Government	Unlimited	Total
01.04	Washington County	_	2.9384	0.0675	3.0059
	Clackamas ESD	0.3687	-	-	0.3687
	Metro	-	0.1926	0.3774	0.5700
	Port of Portland	_	0.0701	-	0.0701
	Portland Community College	0.2828	-	0.3803	0.6631
	Tualatin Soil & Water District	-	0.0825	-	0.0825
		-			
	Tualatin Valley Fire & Rescue		1.9752	0.1411	2.1163
	West Linn School District	6.3684		2.6782	9.0466
	Total Tax Rate	7.0199	5.2588	3.6445	15.9232
	Assessed Value	\$1,244,272	•		
01.05	Washington County	-	2.7677	0.0675	2.8352
	City of Wilsonville	-	2.0919	-	2.0919
	Clackamas ESD	0.3043	-	-	0.3043
	Metro	-	0.1763	0.3774	0.5537
	Port of Portland	-	0.0583	-	0.0583
	Portland Community College	0.2614	-	0.3803	0.6417
	Tri-Met	-	_	-	-
	Tualatin Soil & Water District		0.0763	-	0.0763
		-	1.7144		1.8555
	Tualatin Valley Fire & Rescue			0.1411	
	West Linn School District	5.3786	-	2.6782	8.0568
	Urban Renewal - Wilsonville	-	1.9701	-	1.9701
	Total Tay Data	E 0443	0.0550	2 6445	10 4420
	Total Tax Rate Assessed Value	5.9443 \$125,148	8.8550	3.6445	18.4438
	Assessed value	<i>Ş123,14</i> 0			
04.17	Washington County	-	2.9384	0.0675	3.0059
	City of Portland	-	8.1234	0.3637	8.4871
	Metro	-	0.1844	0.3592	0.5436
	Multnomah ESD	0.4178	-	-	0.4178
	Port of Portland	-	0.0642	-	0.0642
	Portland Community College	0.2566	-	0.3622	0.6188
	Portland School District	6.7729		2.2203	8.9932
			-		
	Portland Special Levy	-		0.1961	0.1961
	Tri-Met	-	-	-	-
	Tualatin Soil & Water District	-	0.0825	-	0.0825
	Urban Renewal - Portland	-	1.4082	-	1.4082
	Total Tax Rate	7.4473	12.8011	3.5690	23.8174
		7.4475	12.0011	3.3030	23.01/4

k Code	District	School	Government	Unlimited	Total
04.18	Washington County	-	2.9384	0.0675	3.0059
104.10	City of Portland	_	8.1234	0.3637	8.4871
	Metro	_	0.1844	0.3592	0.5436
	Multnomah ESD	0.4178	-	-	0.4178
	Port of Portland	-	0.0642	-	0.0642
	Portland Community College	0.2566	-	0.3622	0.6188
	Portland School District	6.7729	_	2.2203	8.9932
	Portland Special Levy	-	-	0.1961	0.1961
	Tri-Met	_	-	-	-
	Tualatin Soil & Water District		0.0825	-	0.0825
	Tualatin Valley Water District		0.0825	-	0.0825
	Urban Renewal - Portland	-	1.4082	-	1.4082
			1.4062		1.4062
	Total Tax Rate	7.4473	12.8011	3.5690	23.8174
	Assessed Value	\$79,904,740			
		-			
04.21	Washington County	-	2.9384	0.0675	3.0059
	Clean Water Services	-	-	-	-
	Enhanced Sheriff Patrol	-	1.3165	-	1.3165
	Metro	-	0.1926	0.3774	0.5700
	Multnomah ESD	0.4576	-	-	0.4576
	Port of Portland	-	0.0701	-	0.0701
	Portland Community College	0.2828	-	0.3803	0.6631
	Portland School District	7.2681	-	2.3335	9.6016
	Tri-Met	-	-	-	-
	Tualatin Hills Park & Recreation	-	1.3073	0.2905	1.5978
	Tualatin Soil & Water District	-	0.0825	-	0.0825
	Tualatin Valley Fire & Rescue	-	1.9752	0.1411	2.1163
	Urban Road Maintenance	-	0.2456	-	0.2456
	West Slope Water District	-	-	-	-
	Total Tax Rate	8.0085	8.1282	3.5903	19.7270
	Assessed Value	\$140,854,884			
04.23	Washington County	-	2.8644	0.0675	2.9319
	City of Beaverton	-	4.0869	0.1906	4.2775
	Clean Water Services	-	-	-	-
	Metro	-	0.1895	0.3774	0.5669
	Multnomah ESD	0.4576	-	-	0.4576
	Port of Portland	-	0.0678	-	0.0678
	Portland Community College	0.2735	-	0.3803	0.6538
	Portland School District	7.2681	-	2.3335	9.6016
	Tri-Met	-	-	-	-
	Tualatin Hills Park & Recreation	-	1.2638	0.2905	1.5543
	Tualatin Soil & Water District	_	0.0798	-	0.0798
	Tualatin Valley Fire & Rescue	-	1.9250	0.1411	2.0661
	Urban Renewal - Beaverton	-	0.3242	-	0.3242
	Total Tax Rate	7.9992	10.8014	3.7809	22.5815

< Code	District	School	Government	Unlimited	Total
04.24	Washington County	-	2.8644	0.0675	2.9319
	City of Beaverton	-	4.0869	0.1906	4.2775
	Clean Water Services	-	-	-	-
	Metro	-	0.1895	0.3774	0.5669
	Multnomah ESD	0.4576	-	-	0.4576
	Port of Portland	-	0.0678	-	0.0678
	Portland Community College	0.2735	-	0.3803	0.6538
	Portland School District	7.2681	_	2.3335	9.6016
	Tri-Met	-	_	-	-
	Tualatin Hills Park & Recreation	_	1.2638	0.2905	1.5543
	Tualatin Soil & Water District	_	0.0798	-	0.0798
	Tualatin Valley Fire & Rescue	-	1.9250	0.1411	2.0661
	Tualatin Valley Water District	-	-	-	2.0001
	Urban Renewal - Beaverton	-	0.3242	-	0.3242
	Orban Kenewal - Beaverton	-	0.5242	-	0.5242
	Total Tax Rate	7.9992	10.8014	3.7809	22.5815
	Assessed Value	\$231,350			
		1	· · · ·		
04.25	Washington County	-	2.8644	0.0675	2.9319
	City of Beaverton	-	4.0869	0.1906	4.2775
	Clean Water Services	-	-	-	-
	Metro	-	0.1895	0.3774	0.5669
	Multnomah ESD	0.4576	-	-	0.4576
	Port of Portland	-	0.0678	-	0.0678
	Portland Community College	0.2735	-	0.3803	0.6538
	Portland School District	7.2681	-	2.3335	9.6016
	Tri-Met	-	-	-	-
	Tualatin Hills Park & Recreation	-	1.2638	0.2905	1.5543
	Tualatin Soil & Water District	-	0.0798	-	0.0798
	Tualatin Valley Fire & Rescue	-	1.9250	0.1411	2.0661
	West Slope Water District	-	-	-	-
	Urban Renewal - Beaverton	-	0.3242	-	0.3242
	Total Tax Rate	7.9992	10.8014	3.7809	22.5815
			10.0014	5./605	22.5615
	Assessed Value	\$178,789,478			
17.02	Washington County	-	2.9384	0.0675	3.0059
_/.02	NW Regional ESD	0.1538	-	-	0.1538
	Port of Portland	-	0.0701	-	0.0701
	Portland Community College	0.2828	-	0.3803	0.6631
	Scappoose School District	4.9725	-	1.4278	6.4003
	Tualatin Soil & Water District	4.9725	0.0825	-	0.0825
		-	0.0825	-	0.0825
	Total Tax Rate	5.4091	3.0910	1.8756	10.3757

x Code	District	School	Government	Unlimited	Total
511.01	Washington County	-	2.9384	0.0675	3.0059
	City of Gaston	-	6.6146	-	6.6146
	Gaston Rural Fire District	-	1.7621	-	1.7621
	Gaston School District	5.0494	-	1.9439	6.9933
	NW Regional ESD	0.1538	-	-	0.1538
	Port of Portland	_	0.0701	-	0.0701
	Portland Community College	0.2828	_	0.3803	0.6631
	Tualatin Soil & Water District	-	0.0825	-	0.0825
	Total Tax Rate	5.4860	11.4677	2.3917	19.3454
	Assessed Value	\$41,820	11.4077	2.3317	13.3434
		1 ,			
11.02	Washington County	-	2.9384	0.0675	3.0059
	Forest Grove Rural Fire District	-	1.2766	-	1.2766
	Gaston School District	5.0494	-	1.9439	6.9933
	NW Regional ESD	0.1538	-	-	0.1538
	Port of Portland	-	0.0701	-	0.0701
	Portland Community College	0.2828	-	0.3803	0.6631
	Tualatin Soil & Water District	-	0.0825	-	0.0825
	Total Tax Rate Assessed Value	5.4860	4.3676	2.3917	12.2453
	Assessed value	\$106,180			
11.03	Washington County	-	2.9384	0.0675	3.0059
	Gaston Rural Fire District	-	1.7621	-	1.7621
	Gaston School District	5.0494	-	1.9439	6.9933
	NW Regional ESD	0.1538	-	-	0.1538
	Port of Portland	-	0.0701	-	0.0701
	Portland Community College	0.2828	-	0.3803	0.6631
	Tualatin Soil & Water District	-	0.0825	-	0.0825
	Total Tax Rate	5.4860	4.8531	2.3917	12.7308
	I UTAL TAX NALE	5.4000	4.0331	2.391/	12.7308

x Code	District	School	Government	Unlimited	Total
11.05	Washington County	-	2.9384	0.0675	3.0059
	Gaston Rural Fire District	_	1.7621	-	1.7621
	Gaston School District	5.0494	-	1.9439	6.9933
	NW Regional ESD	0.1538	-	-	0.1538
	Port of Portland	_	0.0701	-	0.0701
	Portland Community College	0.2828	_	0.3803	0.6631
	Tualatin Soil & Water District	-	0.0825	-	0.0825
	Total Tax Rate	5.4860	4.8531	2.3917	12.7308
	Assessed Value	\$1,070,200			
				0.000	
511.06	Washington County	-	2.9384	0.0675	3.0059
	Gaston School District	5.0494	-	1.9439	6.9933
	NW Regional ESD	0.1538	-	-	0.1538
	Port of Portland	-	0.0701	-	0.0701
	Portland Community College Tualatin Soil & Water District	0.2828	- 0.0825	0.3803	0.6631 0.0825
	Total Tax Rate Assessed Value	5.4860 \$584,740	3.0910	2.3917	10.9687
		<i>\$</i> 30 I <i>J</i> I I			
11.07	Washington County	_	2.9384	0.0675	3.0059
	Gaston School District	5.0494	-	1.9439	6.9933
	NW Regional ESD	0.1538	-	-	0.1538
	Port of Portland	-	0.0701	-	0.0701
	Portland Community College	0.2828	-	0.3803	0.6631
	Tualatin Soil & Water District	-	0.0825	-	0.0825
	Total Tay Data	F 4000	2 0010	2 2017	10.0007
	Total Tax Rate	5.4860	3.0910	2.3917	10.9687

ax Code	District	School	Government	Unlimited	Total
511.08	Washington County	-	2.9384	0.0675	3.0059
	Clean Water Services	_	-	-	-
	Gaston Rural Fire District	_	1.7621	-	1.7621
	Gaston School District	5.0494	-	1.9439	6.9933
	NW Regional ESD	0.1538	-	-	0.1538
	Port of Portland	-	0.0701	-	0.0701
	Portland Community College	0.2828	-	0.3803	0.6631
	Tualatin Soil & Water District	-	0.0825	-	0.0825
					0.0025
	Total Tax Rate	5.4860	4.8531	2.3917	12.7308
	Assessed Value	\$0			
11.09	Washington County	-	2.9384	0.0675	3.0059
	City of Gaston	-	6.6146	-	6.6146
	Clean Water Services	-	-	-	-
	Gaston Rural Fire District	-	1.7621	-	1.7621
	Gaston School District	5.0494	-	1.9439	6.9933
	NW Regional ESD	0.1538	-	-	0.1538
	Port of Portland	-	0.0701	-	0.0701
	Portland Community College	0.2828	-	0.3803	0.6631
	Tualatin Soil & Water District	-	0.0825	-	0.0825
	Total Tay Pata	E 4960	11 4677	2 2017	10 2454
	Total Tax Rate Assessed Value	5.4860 \$39,192,827	11.4677	2.3917	19.3454

City	Code Area	School (Operating)	General Gov (Operating)	Excluded From Limitation	Tax Rate Total
	001.03	5.4115	5.2588	3.0984	13.7687
	001.04	5.4115	5.0662	2.7210	13.1987
	001.06	5.4115	5.0662	2.7210	13.1987
	001.07	5.4115	6.6283	2.7210	14.7608
Hillsboro	001.12	5.1644	8.9172	2.9573	17.0389
	001.13	5.4115	6.8209	3.0984	15.3308
	001.15	5.4115	6.8209	3.0984	15.3308
Hillsboro	001.16	5.1644	8.7246	2.5799	16.4689
Hillsboro	001.17	5.1644	8.9172	2.9573	17.0389
Hillsboro	001.19	5.1644	8.9172	2.9573	17.0389
	001.20	5.4115	5.2588	3.0984	13.7687
	001.23	5.4115	5.0662	2.7210	13.1987
	001.24	5.4115	5.0662	2.7210	13.1987
	001.25	5.4115	5.0662	2.7210	13.1987
	001.26	5.4115	3.0910	2.5799	11.0824
	001.27	5.4115	6.8209	3.0984	15.3308
	001.28	5.4115	6.8209	3.0984	15.3308
Hillsboro	001.34	5.1644	10.2245	3.2478	18.6367
	001.36	5.4115	8.1282	3.3889	16.9286
	001.37	5.4115	8.1282	3.3889	16.9286
Hillsboro	001.38	5.1644	9.1628	2.9573	17.2845
Hillsboro	001.39	5.1644	10.2245	3.2478	18.6367
	001.41	5.4115	3.0910	2.5799	11.0824
	001.44	5.4115	5.0662	2.7210	13.1987
North Plains	001.49	4.5417	8.1072	2.7210	15.3699
North Plains	001.50	4.5417	8.1072	2.7210	15.3699
Hillsboro	001.53	5.1644	8.9172	2.9573	17.0389
North Plains	001.54	4.5417	8.1072	2.7210	15.3699
Hillsboro	001.58	5.1644	8.9172	2.9573	17.0389
Hillsboro	001.61	5.1644	8.9172	2.9573	17.0389

City	Code Area	School (Operating)	General Gov (Operating)	Excluded From Limitation	Tax Rate Total
Hillsboro	007.01	5.1644	8.9172	2.9573	17.0389
	007.02	5.4115	4.1792	2.5799	12.1706
	007.03	5.4115	4.3676	2.5799	12.3590
	007.04	5.4115	4.3676	2.5799	12.3590
	007.05	5.4115	4.8531	2.5799	12.8445
Hillsboro	007.06	5.1644	10.2337	2.9573	18.3554
Hillsboro	007.08	5.1644	10.4793	2.9573	18.6010
	007.10	5.4115	3.2836	2.9573	11.6524
	007.11	5.4115	5.9339	2.9573	14.3027
	007.12	5.4115	5.0662	2.7210	13.1987
	007.13	5.4115	5.1441	3.0292	13.5848
	007.16	5.4115	6.8209	3.0984	15.3308
	007.17	5.4115	6.6283	2.7210	14.7608
	007.18	5.4115	4.3718	2.9573	12.7406
Cornelius	007.19	5.3996	7.7661	2.9573	16.1230
	007.20	5.4115	5.2588	3.0984	13.7687
	007.21	5.4115	5.2588	3.0984	13.7687
	007.22	5.4115	5.0662	2.7210	13.1987
	007.23	5.4115	4.3718	2.9573	12.7406
	007.25	5.4115	4.1792	2.5799	12.1706
Cornelius	007.26	5.3996	7.5735	2.5799	15.5530
	007.27	5.4115	5.0662	2.7210	13.1987
Cornelius	007.28	5.3996	7.5735	2.5799	15.5530
Cornelius	007.29	5.3996	7.7661	2.9573	16.1230
Hillsboro	007.30	5.1644	8.9172	2.9573	17.0389
Hillsboro	007.31	5.1644	8.7246	2.5799	16.4689
	007.32	5.4115	6.8209	3.0984	15.3308
	007.33	5.4115	6.6283	2.7210	14.7608
Hillsboro	007.34	5.1644	8.7246	2.5799	16.4689
Hillsboro	007.42	5.1644	8.9172	2.9573	17.0389

City	Code Area	School (Operating)	General Gov (Operating)	Excluded From Limitation	Tax Rate Total
	007.44	5.2278	5.4425	3.0984	13.7687
Hillsboro	007.45	5.1644	8.9172	2.9573	17.0389
	007.46	5.2278	5.4425	3.0984	13.7687
	007.47	5.2278	5.2499	2.7210	13.1987
	007.48	5.2278	5.2499	2.7210	13.1987
Hillsboro	007.49	5.1644	8.9172	2.9573	17.0389
Hillsboro	007.50	5.1644	8.7246	2.5799	16.4689
Cornelius	007.52	5.3996	9.7413	3.0984	18.2393
Hillsboro	007.53	5.1644	8.7246	2.5799	16.4689
	007.55	5.3996	5.9458	2.9573	14.3027
Cornelius	007.56	5.3996	7.7661	2.9573	16.1230
Cornelius	007.57	5.3996	7.7661	2.9573	16.1230
Hillsboro	007.59	5.1644	8.9172	2.9573	17.0389
Banks	013.06	5.2143	9.7016	2.7357	17.6516
	013.07	5.2143	5.3816	2.7357	13.3316
Banks	013.08	5.2143	9.7016	2.7357	17.6516
Banks	013.09	5.2143	9.7016	2.7357	17.6516
	013.10	5.4518	3.0910	2.2864	10.8292
	013.11	5.4518	3.0910	2.2864	10.8292
	013.12	5.4518	4.3676	2.2864	12.1058
	013.13	5.4518	5.0662	2.4275	12.9455
	013.14	5.4518	5.1441	2.7357	13.3316
	013.15	5.4518	5.1441	2.7357	13.3316
	013.16	5.4518	4.3676	2.2864	12.1058
	013.17	5.4518	4.1792	2.2864	11.9174
Banks	013.19	5.2143	9.7016	2.7357	17.6516
Banks	013.20	5.2143	7.6485	2.2864	15.1492
	013.21	5.4518	4.3676	2.2864	12.1058
Banks	013.25	5.2143	9.7016	2.7357	17.6516
	015.01	5.3508	3.0910	2.6203	11.0621

City	Code Area	School (Operating)	General Gov (Operating)	Excluded From Limitation	Tax Rate Total
	015.02	5.3508	3.0910	2.6203	11.0621
	015.03	5.3508	4.3676	2.6203	12.3387
	015.04	5.3508	4.3718	2.9977	12.7203
	015.05	5.3508	4.1792	2.6203	12.1503
	015.06	5.3508	4.8531	2.6203	12.8242
	015.07	5.3508	5.1441	3.0696	13.5645
Cornelius	015.08	5.2560	7.6564	2.6203	15.5327
	015.09	5.3508	6.1223	2.9977	14.4708
	015.10	5.3508	4.5602	2.9977	12.9087
	015.11	5.3508	5.9339	2.9977	14.2824
Cornelius	015.12	5.2560	7.8490	2.9977	16.1027
Forest Grove	015.13	5.2231	8.7741	2.6203	16.6175
	015.14	5.3508	5.9297	2.6203	13.9008
	015.15	5.3508	4.5602	2.9977	12.9087
	015.16	5.3508	5.7413	2.6203	13.7124
	015.17	5.3508	4.5602	2.9977	12.9087
Forest Grove	015.18	5.2231	8.9667	2.9977	17.1875
Forest Grove	015.19	5.2231	8.9667	2.9977	17.1875
	015.20	5.3508	6.1223	2.9977	14.4708
	015.21	5.3508	5.9297	2.6203	13.9008
Forest Grove	015.22	5.2231	8.9667	2.9977	17.1875
	015.23	5.3508	4.1792	2.6203	12.1503
Forest Grove	015.24	5.2231	8.7741	2.6203	16.6175
Forest Grove	015.25	5.2231	8.7741	2.6203	16.6175
	015.26	5.3508	4.8531	2.6203	12.8242
	015.27	5.3508	4.3676	2.6203	12.3387
	015.28	5.3508	4.3718	2.9977	12.7203
Cornelius	015.29	5.2560	7.8490	2.9977	16.1027
	015.31	5.3508	4.3676	2.6203	12.3387
Forest Grove	015.33	5.2231	8.9667	2.9977	17.1875

City	Code Area	School (Operating)	General Gov (Operating)	Excluded From Limitation	Tax Rate Total
Cornelius	015.38	5.2560	7.8490	2.9977	16.1027
Rivergrove	017.01	6.7622	5.2588	2.9670	14.9880
Tualatin	017.02	6.7622	7.5253	3.5650	17.8525
Tualatin	017.03	6.7622	7.5253	3.5650	17.8525
Rivergrove	017.04	6.7622	5.2588	2.9670	14.9880
	017.05	6.7622	6.8209	2.9670	16.5501
	017.06	6.7622	6.8209	2.9670	16.5501
Lake Oswego	017.07	6.4397	8.7249	2.9046	18.0692
Tigard	023.02	6.2996	8.0855	2.7267	17.1118
	023.04	6.4258	5.1562	2.3838	13.9658
Tualatin	023.05	6.4258	5.6401	3.2181	15.2840
	023.06	6.4258	5.1562	2.3838	13.9658
Tigard	023.08	6.2996	8.0855	2.7267	17.1118
	023.11	6.4258	8.2182	3.0517	17.6957
Tigard	023.12	6.2996	8.2781	3.1041	17.6818
Tigard	023.13	6.2996	8.2781	3.1041	17.6818
	023.14	6.4258	5.3488	2.7612	14.5358
	023.15	6.2996	8.2781	3.1041	17.6818
	023.16	6.4258	5.3488	2.7612	14.5358
	023.17	6.4258	5.3488	2.7612	14.5358
Tualatin	023.19	6.4258	7.6153	3.3592	17.4003
	023.23	6.4258	6.9109	2.7612	16.0979
	023.24	6.4258	6.9109	2.7612	16.0979
Tualatin	023.25	6.4258	7.6153	3.3592	17.4003
Portland	023.60	6.3996	12.4390	2.9475	21.7861
Beaverton	023.61	6.4114	9.5892	2.9518	18.9524
	023.64	6.4258	6.9109	2.7612	16.0979
Tigard	023.66	6.2996	8.2781	3.1041	17.6818
Tualatin	023.70	6.4258	7.8609	3.3592	17.6459
Tigard	023.73	6.2996	8.2781	3.1041	17.6818

City	Code Area	School (Operating)	General Gov (Operating)	Excluded From Limitation	Tax Rate Total
Tigard	023.74	6.2996	8.2781	3.1041	17.6818
Tigard	023.75	6.2996	8.2781	3.1041	17.6818
Tualatin	023.76	6.4258	7.6153	3.3592	17.4003
	023.78	6.4258	6.9109	2.7612	16.0979
Tigard	023.79	6.2996	9.8402	3.1041	19.2439
Tigard	023.80	6.2996	8.2781	3.1041	17.6818
Tigard	023.81	6.2996	8.2781	3.1041	17.6818
Tigard	023.82	6.2996	8.2781	3.1041	17.6818
Tigard	023.83	6.2996	6.3029	2.9630	15.5655
King City	023.86	6.4258	7.5049	2.7612	16.6919
Durham	023.87	6.4258	5.8415	2.7612	15.0285
Tigard	023.89	6.2996	8.5237	3.1041	17.9274
	023.90	6.4258	4.9357	2.6201	13.9816
King City	023.92	6.4258	7.5049	2.7612	16.6919
Tigard	023.93	6.2996	8.2781	3.1041	17.6818
King City	023.94	6.4258	7.3970	2.7612	16.5840
	029.02	5.4115	5.0662	2.7210	13.1987
	029.04	5.4115	5.2588	3.0984	13.7687
	029.05	5.4115	5.0662	2.7210	13.1987
	029.06	5.4115	5.0662	2.7210	13.1987
Hillsboro	029.07	5.1644	10.4793	2.9573	18.6010
	029.09	5.4115	5.0662	2.7210	13.1987
Hillsboro	029.10	5.1644	8.9172	2.9573	17.0389
Hillsboro	029.12	5.1644	8.7246	2.5799	16.4689
Hillsboro	029.13	5.1644	8.9172	2.9573	17.0389
Hillsboro	029.14	5.1644	8.9172	2.9573	17.0389
	029.15	5.4115	5.2588	3.0984	13.7687
	029.17	5.4115	6.8209	3.0984	15.3308
	029.20	5.4115	6.8209	3.0984	15.3308
	029.21	5.4115	5.2588	3.0984	13.7687

City	Code Area	School (Operating)	General Gov (Operating)	Excluded From Limitation	Tax Rate Total
	029.24	5.4115	3.2836	2.9573	11.6524
	029.26	5.4115	6.8209	3.0984	15.3308
Hillsboro	029.28	5.1644	10.8924	3.0984	19.1552
	029.29	5.4115	8.1282	3.3889	16.9286
Hillsboro	029.32	5.1644	8.9172	2.9573	17.0389
	039.02	5.4115	5.0662	2.7210	13.1987
	039.03	5.4115	5.0662	2.7210	13.1987
	039.04	5.4115	5.2588	3.0984	13.7687
Beaverton	039.05	5.3971	9.4992	3.2890	18.1853
	039.06	5.4115	5.0662	2.7210	13.1987
	039.07	5.4115	5.2588	3.0984	13.7687
	039.08	5.4115	5.0662	2.7210	13.1987
	039.09	5.4115	5.0662	2.7210	13.1987
Hillsboro	039.11	5.1644	10.2245	3.2478	18.6367
	039.12	5.4115	6.5661	3.3889	15.3665
	039.13	5.4115	5.5550	2.7210	13.6875
	039.14	5.4115	6.5661	3.3889	15.3665
	039.15	5.4115	6.3735	3.0115	14.7965
	046.01	5.2411	3.0910	1.9815	10.3136
	046.05	5.2411	5.0662	2.1226	12.4299
	046.06	5.2411	5.0662	2.1226	12.4299
	049.03	5.4487	3.0910	2.0079	10.5476
	049.05	5.4487	3.0910	2.0079	10.5476
	049.06	5.4487	5.1441	2.4572	13.0500
	050.93	6.3796	8.1282	3.3437	17.8515
Tigard	050.94	6.3712	8.0703	3.3961	17.8376
	051.01	8.0085	6.8134	3.2998	18.1217
	051.02	6.3796	6.8134	3.0532	16.2462
	051.04	6.3796	6.8134	3.0532	16.2462
	051.05	6.3796	6.8134	3.0532	16.2462

City	Code Area	School (Operating)	General Gov (Operating)	Excluded From Limitation	Tax Rate Total
	051.06	6.3796	8.1207	3.3437	17.8440
	051.08	6.3796	6.8134	3.0532	16.2462
	051.11	8.0085	8.1207	3.5903	19.7195
Tigard	051.34	6.3712	8.0703	3.3961	17.8376
Tigard	051.36	6.3712	7.8777	3.0187	17.2676
	051.41	6.3796	6.5661	3.3437	16.2894
	051.42	6.3796	6.5661	3.3437	16.2894
Tigard	051.44	6.3712	8.0703	3.3961	17.8376
Hillsboro	051.47	6.3616	9.9954	3.2026	19.5596
	051.50	6.3796	8.1282	3.3437	17.8515
Beaverton	051.51	6.2083	10.9676	3.5301	20.7060
	051.52	6.3796	6.5661	3.3437	16.2894
	051.54	6.3796	5.2588	3.0532	14.6916
	051.56	6.3796	5.2588	3.0532	14.6916
	051.57	6.3796	6.5661	3.3437	16.2894
Beaverton	051.58	6.2083	10.9676	3.5301	20.7060
Beaverton	051.59	6.2083	10.7750	3.1527	20.1360
Beaverton	051.60	6.2083	9.6603	3.2396	19.1082
Beaverton	051.61	6.2083	9.6603	3.2396	19.1082
Beaverton	051.62	6.2083	10.9676	3.5301	20.7060
	051.63	6.3796	6.5661	3.3437	16.2894
	051.64	6.3796	8.1282	3.3437	17.8515
Hillsboro	051.69	6.3616	8.6881	2.9121	17.9618
	051.71	6.3796	8.1282	3.3437	17.8515
Tigard	051.73	6.3712	8.0703	3.3961	17.8376
	051.76	6.3796	5.2588	3.0532	14.6916
	051.78	6.3796	6.8209	3.0532	16.2537
Hillsboro	051.81	6.3616	8.6881	2.9121	17.9618
Beaverton	051.82	6.2083	9.6603	4.5824	20.4510
	051.83	6.3796	5.2588	4.3960	16.0344

City	Code Area	School (Operating)	General Gov (Operating)	Excluded From Limitation	Tax Rate Total
Beaverton	051.84	6.2083	9.6603	4.5824	20.4510
Tigard	051.85	6.3712	8.0703	3.3961	17.8376
Beaverton	051.90	6.2083	10.9676	3.5301	20.7060
Beaverton	051.91	6.2083	10.9676	3.5301	20.7060
Beaverton	051.92	6.2083	10.9676	3.5301	20.7060
Beaverton	051.93	6.2083	8.9924	3.3890	18.5897
	052.00	6.3796	6.1530	3.2026	15.7352
	052.01	6.3796	6.1530	3.2026	15.7352
	052.13	6.3796	5.2588	3.0532	14.6916
	052.18	6.3796	6.8209	3.0532	16.2537
Beaverton	052.26	6.2083	10.9676	3.5301	20.7060
Portland	052.28	6.3534	12.3490	3.2395	21.9419
Tigard	052.31	6.3712	6.0951	3.2550	15.7213
Portland	052.35	6.3534	13.6563	3.5300	23.5397
Portland	052.36	6.3534	13.6563	3.5300	23.5397
Portland	052.40	6.3534	12.3490	3.2395	21.9419
Beaverton	052.43	6.2083	10.9676	3.5301	20.7060
	052.44	6.3796	6.3735	2.9663	15.7194
	052.45	6.3796	5.0662	2.6758	14.1216
	052.46	6.3796	5.0662	2.6758	14.1216
	052.48	6.3796	5.0662	2.6758	14.1216
	052.54	6.3796	9.3782	3.3437	19.1015
	052.55	6.3796	8.0709	3.0532	17.5037
	052.56	6.3796	7.6235	2.9663	16.9694
	052.57	6.3796	6.3162	2.6758	15.3716
	052.58	6.3796	6.3162	2.6758	15.3716
	052.66	6.3796	9.1856	2.9663	18.5315
Beaverton	052.71	6.2083	9.6603	3.2396	19.1082
Beaverton	052.72	6.2083	9.6603	4.5824	20.4510
Beaverton	052.73	6.2083	9.6603	3.2396	19.1082

City	Code Area	School (Operating)	General Gov (Operating)	Excluded From Limitation	Tax Rate Total
Beaverton	052.75	6.2083	10.9676	3.5301	20.7060
Beaverton	052.76	6.2083	10.9676	4.8729	22.0488
Beaverton	052.77	6.2083	9.6603	4.5824	20.4510
	052.78	6.3796	7.9356	2.9663	17.2815
	058.02	5.4115	4.1792	2.5799	12.1706
	058.03	5.4115	5.0662	2.7210	13.1987
	058.04	5.4115	4.8531	2.5799	12.8445
	058.05	5.4115	5.0662	2.7210	13.1987
Hillsboro	058.06	5.1644	8.9172	2.9573	17.0389
	058.07	5.4115	4.1792	2.5799	12.1706
Hillsboro	058.08	5.1644	8.7246	2.5799	16.4689
	070.02	5.4115	3.0910	2.5799	11.0824
	070.03	5.4115	5.0662	2.7210	13.1987
	070.04	5.4115	3.0910	2.5799	11.0824
	070.05	5.4115	5.0662	2.7210	13.1987
	070.07	5.4115	5.0662	2.7210	13.1987
	070.13	5.4115	5.1441	3.0292	13.5848
North Plains	070.14	4.5417	8.1072	2.7210	15.3699
North Plains	070.15	4.5417	8.1072	2.7210	15.3699
North Plains	070.17	4.5417	6.1320	2.5799	13.2536
North Plains	070.22	4.5417	8.1072	2.7210	15.3699
North Plains	070.23	4.5417	8.1072	2.7210	15.3699
	088.02	5.2489	5.0662	4.3078	14.6229
	088.03	5.2489	5.0662	4.3078	14.6229
	088.04	5.2489	3.0910	4.1667	12.5066
Wilsonville	088.08	4.7574	8.2709	4.6852	17.7135
	088.09	5.2489	6.8209	4.6852	16.7550
Sherwood	088.10	4.7778	9.4479	4.2647	18.4904
	088.11	5.2489	6.8209	4.6852	16.7550
Sherwood	088.12	4.7778	7.4601	4.1362	16.3741

City	Code Area	School (Operating)	General Gov (Operating)	Excluded From Limitation	Tax Rate Total
	088.13	5.2489	5.2588	4.6852	15.1929
	088.14	5.2489	5.0662	4.3078	14.6229
Tualatin	088.15	5.2489	7.5253	5.2832	18.0574
Tualatin	088.16	5.2489	5.5501	5.1421	15.9411
	088.17	5.2489	4.8457	4.5441	14.6387
Wilsonville	088.18	4.7574	8.2709	4.6852	17.7135
Sherwood	088.20	4.7778	9.4479	4.2647	18.4904
Sherwood	088.21	4.7778	9.2214	3.9212	17.9204
Sherwood	088.22	4.7778	9.2214	3.9212	17.9204
Sherwood	088.23	4.7778	9.4479	4.2647	18.4904
Sherwood	088.25	4.7778	9.4479	4.2647	18.4904
Sherwood	088.26	4.7778	9.2214	3.9212	17.9204
Tualatin	088.28	5.2489	7.5253	5.2832	18.0574
	088.29	5.2489	5.2588	4.6852	15.1929
Sherwood	088.30	4.7778	9.4479	4.2647	18.4904
Sherwood	088.31	4.7778	7.4601	4.1362	16.3741
Sherwood	088.32	4.7778	9.4479	4.2647	18.4904
Sherwood	088.33	4.7778	9.2214	3.9212	17.9204
Wilsonville	088.34	4.7574	8.2709	4.6852	17.7135
Wilsonville	088.38	4.9238	8.3194	4.6852	17.9284
	088.39	4.7574	5.5577	4.3078	14.6229
Wilsonville	088.40	4.7574	8.2709	4.6852	17.7135
	088.43	4.7574	5.7503	4.6852	15.1929
Wilsonville	088.44	4.7574	8.2709	4.6852	17.7135
Wilsonville	088.45	4.7574	8.2709	4.6852	17.7135
Wilsonville	088.46	4.7574	8.0783	4.3078	17.1435
Sherwood	088.47	4.7778	9.6935	4.2647	18.7360
Wilsonville	101.01	5.7779	8.8065	3.6445	18.2289
	101.02	7.0199	5.2588	3.6445	15.9232
Wilsonville	101.03	5.9443	8.8550	3.6445	18.4438

City	Code Area	School (Operating)	General Gov (Operating)	Excluded From Limitation	Tax Rate Total
	101.04	7.0199	5.2588	3.6445	15.9232
Wilsonville	101.05	5.9443	8.8550	3.6445	18.4438
Portland	104.17	7.4473	12.9972	3.3729	23.8174
Portland	104.18	7.4473	12.9972	3.3729	23.8174
	104.21	8.0085	8.1282	3.5903	19.7270
Beaverton	104.23	7.9992	10.8014	3.7809	22.5815
Beaverton	104.24	7.9992	10.8014	3.7809	22.5815
Beaverton	104.25	7.9992	10.8014	3.7809	22.5815
	117.02	5.4091	3.0910	1.8756	10.3757
Gaston	511.01	5.4860	11.4677	2.3917	19.3454
	511.02	5.4860	4.3676	2.3917	12.2453
	511.03	5.4860	4.8531	2.3917	12.7308
	511.05	5.4860	4.8531	2.3917	12.7308
	511.06	5.4860	3.0910	2.3917	10.9687
	511.07	5.4860	3.0910	2.3917	10.9687
	511.08	5.4860	4.8531	2.3917	12.7308
Gaston	511.09	5.4860	11.4677	2.3917	19.3454

School District Name	Tax Code Prefix	
Banks School District	013	
Beaverton School District	050, 051, 052	
Forest Grove School District	015	
Gaston School District	511	
Hillsboro School District	001, 007, 029, 039, 058, 070	
Lake Oswego School District	017	
Newberg School District	046	
Portland School District	051, 104	
Scappoose School District	117	
Sherwood School District	088	
Tigard / Tualatin School District	023	
Vernonia School District	049	
West Linn / Wilsonville School	101	

2021-22 School Districts in Washington County

2021-22 Cities in Washington County

City	Tax Code Areas	
Banks	013.06, 013.08, 013.09, 013.19, 013.20, 013.25	
Beaverton	023.61, 039.05, 051.51, 051.58, 051.59, 051.60, 051.61, 051.62, 051.82 051.84, 051.90, 051.91, 051.92, 051.93, 052.26, 052.43, 052.71, 052.72 052.73, 052.75, 052.76, 052.77, 104.23, 104.24, 104.25	
Cornelius	007.19, 007.26, 007.28, 007.29, 007.52, 007.56, 007.57, 015.08, 015.12 015.29, 015.38	
Durham	023.87	
Forest Grove	015.13, 015.18, 015.19, 015.22, 015.24, 015.25, 015.33	
Gaston	511.01, 511.09	
Hillsboro	001.12, 001.16, 001.17, 001.19, 001.34, 001.38, 001.39, 001.53, 001.58 001.61, 007.01, 007.06, 007.08, 007.30, 007.31, 007.34, 007.42, 007.45 007.49, 007.50, 007.53, 007.59, 029.07, 029.10, 029.12, 029.13, 029.14 029.28, 029.32, 039.11, 051.47, 051.69, 051.81, 058.06, 058.08	
King City	023.86, 023.92	
King City (Phase-In)	023.94	
Lake Oswego	017.07	
North Plains	001.49, 001.50, 001.54, 070.14, 070.15, 070.17, 070.22, 070.23	
Portland	023.60, 052.28, 052.35, 052.36, 052.40, 104.17, 104.18	
Rivergrove	017.01, 017.04	
Sherwood	088.10, 088.12, 088.20, 088.21, 088.22, 088.23, 088.25, 088.26, 088.30 088.31, 088.32, 088.33, 088.47	
Tigard	023.02, 023.08, 023.12, 023.13, 023.66, 023.73, 023.74, 023.75, 023.79 023.80, 023.81, 023.82, 023.83, 023.89, 023.93, 050.94, 051.34, 051.36 051.44, 051.73, 051.85, 052.31	
Tualatin	017.02, 017.03, 023.05, 023.19, 023.25, 023.70, 023.76, 088.15, 088.16 088.28	
Wilsonville	088.08, 088.18, 088.34, 088.38, 088.40, 088.44, 088.45, 088.46, 101.01 101.03, 101.05	

Measure 5 value is the value used to calculate the Measure 5 limits. This value differs from Real Market Value for property that is assessed under a Special Assessment program (such as Farm and Forest property, and SIP). For non-specially assessed property, Measure 5 Value is equal to Real Market Value (RMV). For specially assessed property, Measure 5 Value is the sum of the Real Market Value of the market portion of the account plus the Specially Assessed Value (SAV) of the specially assessed portion of the account.

Glossary of Terminology

Assessed Value (AV)

(See Taxable Assessed Value)

Assessment Date

January 1 at 1:00 a.m. each year. The "as of" date that becomes the basis for valuation of property.

Maximum Assessed Value (MAV)

Maximum Assessed Value (MAV) is generally equal to the prior year Taxable Assessed Value times 103% or the prior year MAV, whichever is greater. MAV was initially established for 1997-98 as equal to 90% of the property's Real Market Value in 1995-96.

Maximum Specially Assessed Value (MSAV)

Maximum Specially Assessed Value (MSAV) applies only to the specially assessed portion of specially assessed property. For 1997-98, it was equal to 90% of the 1995-96 Specially Assessed Value. For subsequent years it was equal to its prior year Maximum Specially Assessed Value times 103%. Beginning with 2002 for farmland and 2004 for forestland, the MSAV is calculated as the prior year assessed value of the specially assessed portion times 103% or the prior year MSAV, whichever is greater.

Measure 5 (M5)

Oregon Ballot Measure 5, passed in 1990, established constitutional limits on property taxes. After a period of implementation, total property taxes levied on any property were limited to a maximum of \$5 per thousand of Real Market Value for all education levies, and \$10 per thousand of Real Market Value for general government. Property taxes beyond these limits are not levied and are said to be "lost to compression."

Measure 5 Value (M5 Value)

ORS 310.202

ORS 308.146

ORS 308.007

Glossary of Terminology

Measure 50

The voters of Oregon passed an initiative Petition in November 1996 called Ballot Measure 47. This change to the Oregon Constitution provided for a "cut and cap" of property tax assessed values in the State. The cut was a roll back of the value of each property to its 1995 assessed value minus ten percent. The value cap restricted annual increases in assessed value to three percent unless certain changes to the property were made, such as new construction.

The 1997 Legislature found parts of Measure 47 to be unworkable and offered a substitute. Measure 50 provided for the same outcomes as well as additional provisions to enable a smoother implementation. The voters approved Measure 50 as a substitute for Measure 47 in May 1997. The changes in the property tax system were implemented in the 1997/98 tax year. These changes are found under Article XI, Section 11 in the Oregon Constitution.

Real Market Value (RMV)

ORS 308.205

Real Market Value is the value a property would sell for in a competitive market if the property were used in its highest and best use. RMV is the amount in cash that could reasonably be expected to be paid by an informed buyer to an informed seller, each acting without compulsion in an arm's length transaction occurring as of the assessment date for the tax year.

Specially Assessed Value (SAV)

Specially Assessed Value (SAV) applies only to the specially assessed portion of a property. It is the value, specially assessed according to statute, of the specially assessed portion of the account only. Specially assessed property is assessed at less than its full value. Farm use special assessments apply to land used primarily to make a profit in farming. Forestland special assessments apply to land used for growing timber.

Taxable Assessed Value (TAV)

ORS 308.146

Taxable Assessed Value (TAV) is the value to which the billing rates are applied to calculate taxes. For most properties, Taxable Assessed Value is the lesser of Maximum Assessed Value (MAV) or Measure 5 Value (M5). For property that is partially or wholly specially assessed, Taxable Assessed Value is the lesser of: (A) the lesser of MSAV or SAV by land class of the specially assessed portion, plus the lesser of RMV or MAV of the market portion; or (B) account RMV.



155 N. First Ave., Suite 130, Hillsboro, OR 97124 503-846-8741 | www.co.washington.or.us