

# WASHINGTON COUNTY OREGON

August 17, 2012

To: Citizen Participation Organizations and Interested Parties From: WAndy Back, Interim Long Range Planning Manager Department of Land Use & Transportation

## Subject: **PROPOSED A-ENGROSSED ORDINANCE NO. 749**

On May 14, 2012, you were notified about initial public hearings before the Planning Commission and the Board of County Commissioners (Board) on proposed Land Use Ordinance No. 749. On June 20, and July 11, 2012 the Planning Commission conducted public hearings on Ordinance 749 and forwarded a recommendation to the Board for approval of Ordinance 749. On July 24 and August 7, 2012 the Board conducted public hearings on Ordinance No. 749, and ordered substantive amendments to this ordinance. These changes have been incorporated into proposed **A-Engrossed Ordinance No. 749** and are summarized below. As required by Chapter X of the County Charter, the Board has directed staff to prepare and provide you with notice of these amendments.

Enclosed for your information is a copy of proposed **A-Engrossed Ordinance No. 749**. Listed below is a description of the ordinance, upcoming hearing dates, and other relevant information. If you have any questions about the ordinance, or if you would like additional information, please contact the Long Range Planning Division.

#### **Ordinance Purpose and Summary**

**Proposed A-Engrossed Ordinance No. 749** amends the Washington County Transportation Plan to incorporate elements of the U.S. 26-Brookwood Parkway/Helvetia Road Interchange Area Management Plan, and amends the lane number map for Cornelius Pass Road.

#### Who Is Affected

Residents in the vicinity of the U.S. 26-Brookwood Parkway/Helvetia Road Interchange, and along Cornelius Pass Road between U.S. 26 and Cornell Road.

#### What Land is Affected

Property in the vicinity of the U.S. 26-Brookwood Parkway/Helvetia Road Interchange, and along Cornelius Pass Road between U.S. 26 and Cornell Road.

## **Original Ordinance No. 749 Provisions**

As originally filed, Ordinance No. 749 proposed the following amendments to the Washington County 2020 Transportation Plan:

- Adds some new roadways and modifies the functional classification and number of lanes of some existing roadways consistent with the U.S. 26-Brookwood Parkway/Helvetia Road Interchange Area Management Plan (IAMP). See ODOT Region 1 website for IAMP overview: <u>http://www.oregon.gov/ODOT/HWY/REGION1/US26\_brookwoodpkwy/index.shtml#iamppac</u>
- > Limits transportation system changes to roadways within the Urban Growth Boundary (UGB) as it existed before Metro's decision to expand the UGB in October 2011 (Metro Ordinance 11-1264 B).
- Adds or modifies strategy statements in Washington County Transportation Plan Policy 10 Functional Classification Policy and Policy 19 – Transportation Planning Coordination and Public Involvement Policy to describe and enable implementation of the IAMP.

#### **Proposed A-Engrossed Ordinance No. 749 Provisions**

Proposed **A-Engrossed Ordinance No. 749** incorporates all of the above-described amendments, plus the following proposed amendment:

The lane number designation for Cornelius Pass Road between U.S. 26 and Cornell Road will be changed from 5-lanes to 7-lanes.

#### Public Hearings Time and Place

#### Board of County Commissioners 6:30 pm August 28, 2012

Board of County Commissioners 10:00 am September 18, 2012

Hearings will be held in the Shirley Huffman Auditorium in the Public Services Building, 155 North 1<sup>st</sup> Avenue, Hillsboro, Oregon.

On September 18, 2012, the Board of County Commissioners (Board) may choose to adopt the ordinance, make changes to it, continue the hearing to a future date, or reject the ordinance. If it is adopted, it would become effective on October 18, 2012.

How to Submit Comments	Submit oral or written testimony to the Board at one of the public hearings. Written testimony may be mailed or faxed to the Board in advance of the public hearings in care of the Long Range Planning Division. <b>We are</b> <b>unable to accept e-mail as public testimony.</b>
	Washington County, Long Range Planning Division 155 N. 1 <sup>st</sup> Ave., Suite 350-14, Hillsboro, OR 97124-3072 Fax: 503-846-4412
Staff Contact	Steve L. Kelley, Senior Planner 155 North 1 <sup>st</sup> Ave., Suite 350-14, Hillsboro, OR 97124-3072 Telephone: 503-846-3764 Fax: 503-846-4412 e-mail: SteveL_Kelley@co.washington.or.us
Proposed Ordinance is available at the following locations:	<ul> <li>Washington County Department of Land Use &amp; Transportation Long Range Planning Division, 155 North 1<sup>st</sup> Ave. Hillsboro, OR 97124-3072 Telephone: 503-846-3519 <u>http://www.co.washington.or.us/LUT/Divisions/LongRangePlanning/2012-land-use-ordinances.cfm</u></li> <li>Cedar Mill Community Library and Tigard Public Library</li> <li>Citizen Participation Organizations (CPOs); Call 503-821-1128 for a directory of CPOs.</li> </ul>

S:\PLNG\WPSHARE\2012ord\Ord749\_Brookwood-26\_IAMP\Notices\_Affidavits\engrossment notices\A-EngOrd749\_CPOnotice\_081712\_final.doc

## AGENDA

## WASHINGTON COUNTY BOARD OF COMMISSIONERS

Agenda Category:	Public Hearing – Fourth Reading and Fourth Public Hearing Land Use & Transportation; County Counsel	(CPO 7)	
Agenda Title:	PROPOSED A-ENGROSSED ORDINANCE NO. 749 – AN ORDINANCE AMENDING THE TRANSPORTATION PLAN ELEMENT OF THE COMPREHENSIVE PLAN RELATING TO THE BROOKWOOD PARKWAY INTERCHANGE AREA MANAGEMENT PLAN		
Presented by:	Andrew Singelakis, Director, Land Use & Transportation Alan Rappleyea, County Counsel		

## SUMMARY:

A-Engrossed Ordinance No. 749 amends the Washington County Transportation Plan to add some new roadways and modify the functional classification and number of lanes of some existing roadways consistent with the U.S. 26 – Brookwood Parkway/Helvetia Road Interchange Area Management Plan. The ordinance is posted on the county's land use ordinance web page at the following link:

# http://www.co.washington.or.us/LUT/Divisions/LongRangePlanning/2012-land-use-ordinances.cfm

The Board conducted public hearings for Ordinance No. 749 on July 24 and August 7, 2012. On August 7, the Board ordered engrossment of the ordinance to include the 7-lane Cornelius Pass Road request by the City of Hillsboro. The hearing was continued to August 28, and September 18, 2012 for the required public hearings for the engrossed ordinance.

• Consistent with Board policy, testimony about the ordinance is limited to two minutes for individuals and five minutes for a representative of a group.

## **DEPARTMENT'S REQUESTED ACTION:**

Read A-Engrossed Ordinance No. 749 by title only and conduct the fourth public hearing. At the conclusion of the hearing, adopt the Ordinance.

# **COUNTY ADMINISTRATOR'S RECOMMENDATION:**

I concur with the requested action.



Agenda Item No.	<b>4.</b> a.
Date:	09/18/12

# EN 51)

AUG 1 0 2012

Washington County County Clerk

1 BEFORE THE BOARD OF COUNTY COMMISSIONERS 2 FOR WASHINGTON COUNTY, OREGON 3 An Ordinance Amending the Transportation Plan **A-ENGROSSED ORDINANCE 749** 4 Element of the Comprehensive Plan Relating to the Brookwood Parkway Interchange Area 5 Management Plan 6 7 The Board of County Commissioners of Washington County, Oregon, ordains as follows: 8 **SECTION 1.** 9 Α. The Board of County Commissioners of Washington County, Oregon, recognizes 10 that the Transportation Plan Element of the Comprehensive Plan (Volume XV) was adopted on 11 October 25, 1988, by way of Ordinance Nos. 332 and 333, with portions subsequently amended 12 by Ordinance Nos. 343, 382, 409, 419, 426, 432, 450, 463, 470, 471, 473, 474, 480, 483-485, 493, 13 494, 503, 515, 526, 537, 542, 546, 552, 556, 588, 601, 609, 611, 626, 627, 631, 642, 649, 663, 14 674, 683, 712, 713, 717, 718, 730, 739, and 744. 15 Β. Subsequent ongoing planning efforts of the County indicate a need for changes to 16 the Transportation Plan to incorporate provisions of the U.S. 26 – Brookwood Parkway/Helvetia 17 Road Interchange Area Management Plan (IAMP). The Board recognizes that the U.S. 26 – 18 Brookwood interchange is slated for improvement beginning in 2013 and, as a result, coordinated 19 development of the local transportation system identified in the IAMP is important in order to 20 ensure sufficient capacity and safe operations due to increased future use. Certain changes to the Washington County Lane Numbers map are necessary to ensure consistency with planning efforts 22 undertaken by other jurisdictions included in the IAMP. The Board takes note that such changes Page 1 – A-ENGROSSED ORDINANCE 749

21

12-4816

are necessary for the benefit of the health, safety, and general welfare of the residents of Washington County, Oregon.

C. Under the provisions of Washington County Charter Chapter X, the Department of
Land Use and Transportation has carried out its responsibilities, including preparation of notices,
and the County Planning Commission has conducted public hearings on the proposed
amendments and has submitted its recommendations to the Board. The Board finds that this
Ordinance is based on that recommendation and any modifications made by the Board, as a result
of the public hearings process.

D. The Board finds and takes public notice that it is in receipt of all matters and
information necessary to consider this Ordinance in an adequate manner, and that this Ordinance
complies with the Statewide Planning Goals, the Metro Urban Growth Management Functional
Plan, and the standards for legislative plan adoption, as set forth in Chapters 197 and 215 of the
Oregon Revised Statutes, the Washington County Charter, and the Washington County
Development Code.

15 SECTION 2.

21

22

1

2

16 The following exhibits, attached and incorporated herein by reference, are hereby adopted as17 amendments to the Transportation Plan:

- (A) Exhibit 1: Figure 4C Washington County Functional Classification System map, is
   amended to add or modify the functional classification of transportation facilities
   consistent with the IAMP;
  - (B) Exhibit 2 (2 pages): Figure 5 Washington County Lane Numbers map, is amended to add or modify the number of lanes on transportation facilities consistent with the

Page 2 – A-ENGROSSED ORDINANCE 749

IAMP;

1

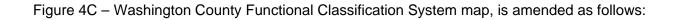
2	(C)	Exhibit 3: Policy 10.0 – Functional Classification Policy, is amende	ed to add a
3		strategy to describe and enable implementation of the U.S. 26 – Bro	okwood
4		Parkway/Helvetia Road Interchange Area Management Plan; and	
5	(D)	Exhibit 4: Policy 19.0 – Transportation Planning Coordination and	Public
6		Involvement Policy, is amended to integrate the U.S. 26 – Brookwo	od
7		Parkway/Helvetia Road Interchange Area Management Plan with th	e Transportation
8		Plan.	
9	SECTION 3.		
10	All oth	ner Comprehensive Plan provisions that have been adopted by prior of	rdinance, which
11	are not expres	sly amended or repealed herein, shall remain in full force and effect.	
12	SECTION 4.		
13	All app	plications received prior to the effective date shall be processed in acc	cordance with
14	ORS 215.427.		
15	<u>SECTION 5</u> .		
16	If any j	portion of this Ordinance, including the exhibits, shall for any reason	be held invalid
17	or unconstituti	onal by a body of competent jurisdiction, the remainder shall not be a	affected thereby
18	and shall rema	in in full force and effect, and any provision of a prior land use ordin	ance amended or
19	repealed by the	e stricken portion of this Ordinance shall be revived and again be con	sidered in full
20	force and effec	et.	
21	<u>SECTION 6</u> .		
22	The Of	fice of County Counsel and Department of Land Use and Transporta	tion are
F	Page 3 – A-ENGR	OSSED ORDINANCE 749	12-4816

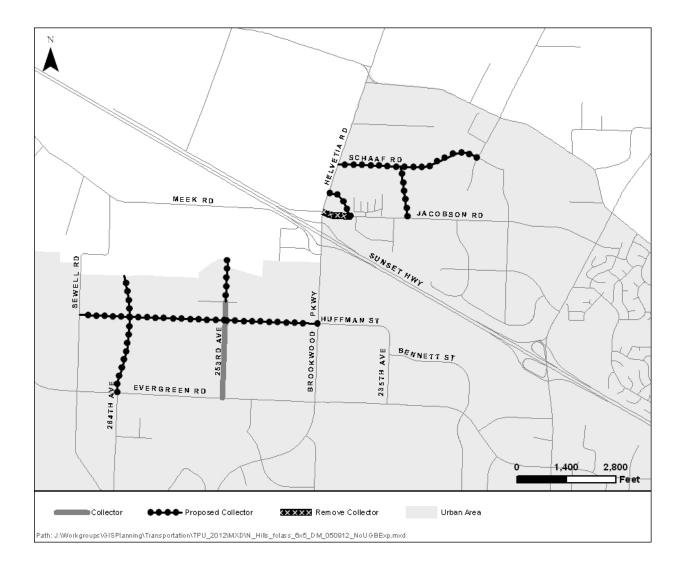
1	authorized to prepare planning documents to reflect the changes adopted under Section 2 of this
2	Ordinance, including deleting and adding textual material and maps, renumbering pages or sections,
3	and making any technical changes not affecting the substance of these amendments as necessary to
4	conform to the Washington County Comprehensive Plan format.
5	SECTION 7.
6	This Ordinance shall take effect thirty (30) days after adoption.
7	ENACTED this 18 day of September, 2012, being the 4th reading and
8	<u>4.14</u> public hearing before the Board of County Commissioners of Washington County,
9	Oregon.
10	BOARD OF COUNTY COMMISSIONERS
11	FOR WASHINGTON COUNTY, OREGON
12	ADOPTED and
13	CHAIRMAN
14	<u>Barbara</u> Hejtmanek RECORDING SECRETARY
15	READING PUBLIC HEARING
16	First July 24, 2012 First July 24, 2012
17	Second <u>August 7, 2012</u> Third <u>August 28, 2012</u> Fourth <u>September 18, 2012</u> Second <u>August 7, 2012</u> Third <u>August 28, 2012</u> Fourth <u>September 18, 2012</u>
18	Fourth <u>September 18</u> , <u>auta</u> Fourth <u>September 18</u> , <u>auta</u> Fifth Fifth
19	VOTE: Aye: Duyck, Malinowski, Nay: Schouten
20	VOTE: Aye: Duyck, Malinowski, Nay: Schouten Rogers, Terry Recording Secretary: <u>Burbara Hejtmanek</u> Date: <u>9-18-12</u>
21	
22	

# Page 4 – A-ENGROSSED ORDINANCE 749

WASHINGTON COUNTY COUNSEL 155 N. FIRST AVENUE, SUITE 340, MS 24 HILLSBORO, OR 97124-3072 PHONE (503) 846-8747 - FAX (503) 846-8636 12-4816

A-Engrossed Ordinance No. 749 Exhibit 1 August 10, 2012 Page 1 of 1





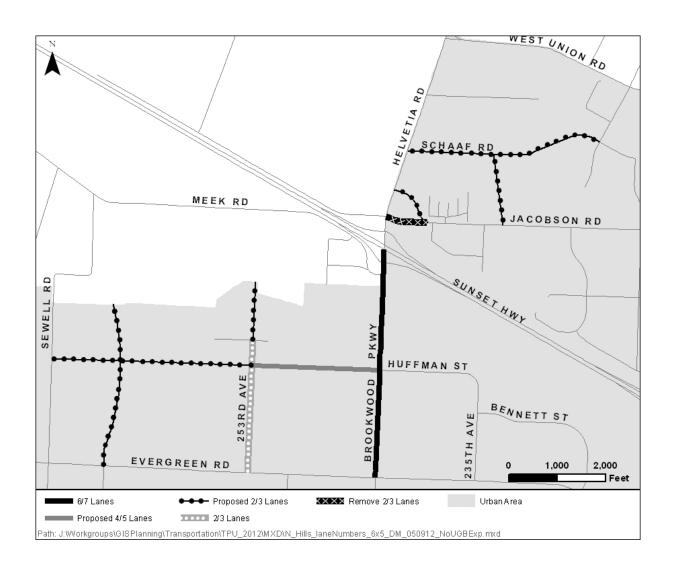


Figure 5 – Washington County Lane Numbers map, is amended as follows:

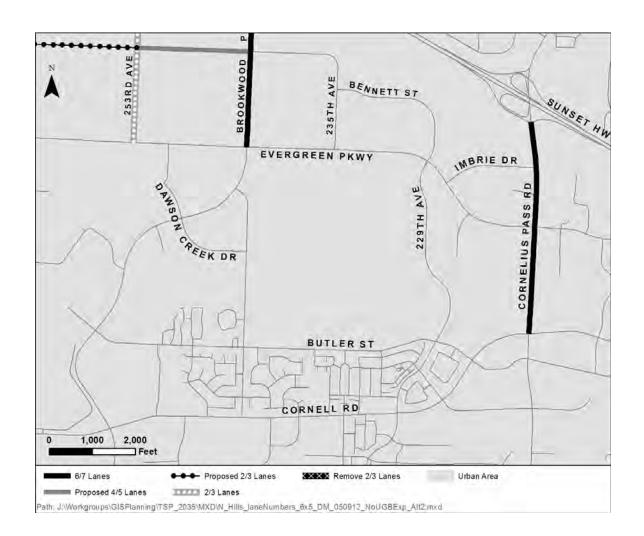


Figure 5 – Washington County Lane Numbers map, is amended as follows:

Policy 10.0 – Functional Classification Policy is amended as follows:

- 10.11 The Oregon Department of Transportation (ODOT), the City of Hillsboro and Washington County have developed and adopted an Interchange Area Management Plan (IAMP) for the U.S. 26 - Brookwood Parkway/Helvetia Road Interchange. This interchange, a locally and regionally significant facility, is slated for improvement with funds provided by the state Jobs and Transportation Act. Among its functions is to serve as a primary entry point to regionally-significant high-tech employment centers south of the interchange. The IAMP defines improvements to the local transportation system in the vicinity of the interchange that are necessary to ensure the intended purpose and function of the interchange are maintained and sufficient to ensure safe operations through the year 2035. IAMP elements should be incorporated into the Washington County Transportation Plan, as appropriate.
- 10.11.12 The Transportation Plan also identifies several specific study areas where the function or alignment of the facility has not been determined. These study areas are described below and shown on the Study Area Map.

# **Meek Road - Realignment at <u>Brookwood Parkway</u>Shute Road:</u> There has been concern regarding the proximity of the intersection at Meek Rd and <u>Brookwood ParkwayShute Rd</u> to the interchange at US 26 and <u>Brookwood</u> <u>ParkwayShute Rd</u>. This study will evaluate options for moving the intersection of <u>Meek further south</u>issue has been evaluated and a proposed solution identified through development of the U.S. 26 – Brookwood Parkway/Helvetia Road Interchange Area Management Plan that was developed in conjunction with plans for improvements to the interchange itself.**

Policy 19.0 – Transportation Planning Coordination and Public Involvement Policy, is amended as follows:

<u>19.15</u> Integrate the U.S. 26 -- Brookwood Parkway/Helvetia Road Interchange Area Management Plan with the Washington County Transportation Plan and carry out its applicable provisions as part of transportation plan implementation.