	ELECTRONI PLAN REVIE	C	-	
		agreeing to comply wit	e. If you continue to browse and use this web h and be bound by the following terms and co r privacy policy govern	
ELECT PLAN R		E-mail: pdoxus Password: Login	ser@yahoo.com	Step #1 - Log in to ProjectDox.
	© 2021 Avolve Software. Pr	ojectDox (Version 9.2.8.909) an of Avolve Software. All ri	d ProjectFlow (Version 9.2.8.916) are trademarks ghts reserved.	a voire e"
	GETTING ST		O SERIES SK DOWNLOADING APPROVED PLANS	
	Projec	t <mark>Dox</mark> .	To add ProjectDox to your favorites Click here	

ELECTRONIC PLAN REVIEW	Washington County Department of Land Use & Transportation		2 - Select the 'T Iready selected		
Standard Task List Refresh Save Setti	Tasks Projects			k on 'Corrections Task' open the Eform.	
ACTION	ТАЅК	PROJECT		GROUP	STATUS
	▼ Contains	Contains		T Contains	▼ Contains
Accept	Prescreen Corrections Task	BLDG-2100446		Applicant	Pending
1 - 1 of 1 records					

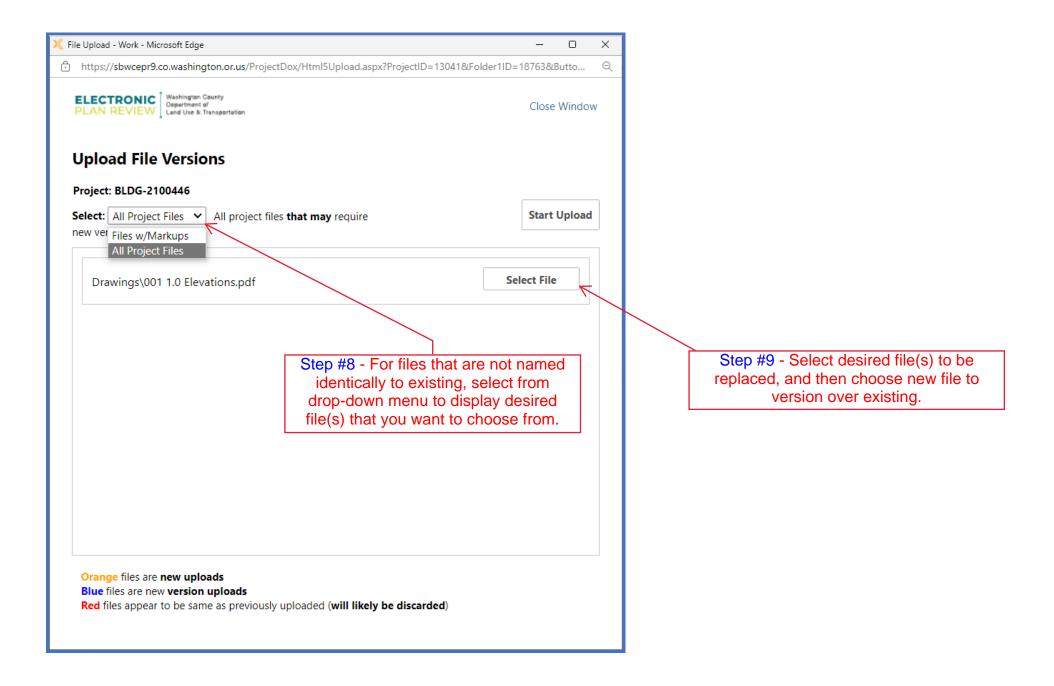
Resolve Review Comments	0	
Unresolved Comments: 1 Info Only Comments: 1		Step # 4 - Click on 'Review Commer button.
Files with Markups: 0		
Plan Review:	Review Comments	Learn how NOTE: If desired, instruct video available

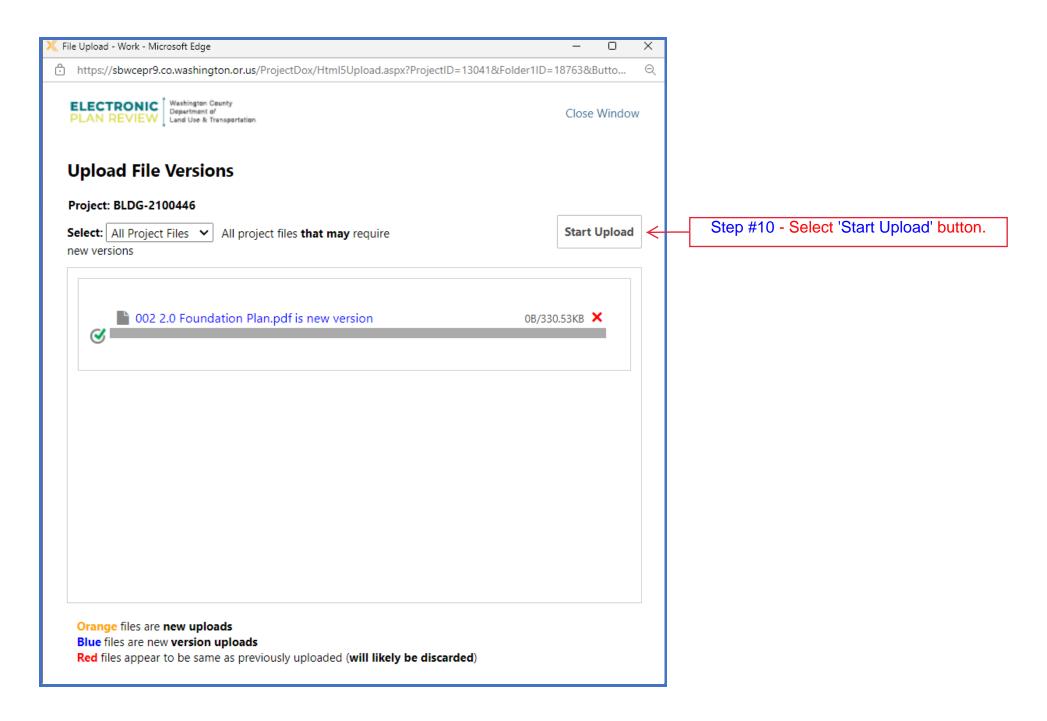
Step #5 - See Reviewer Comment(s). Notice 'INFO ONLY' comment. This comment **does not** require a response.

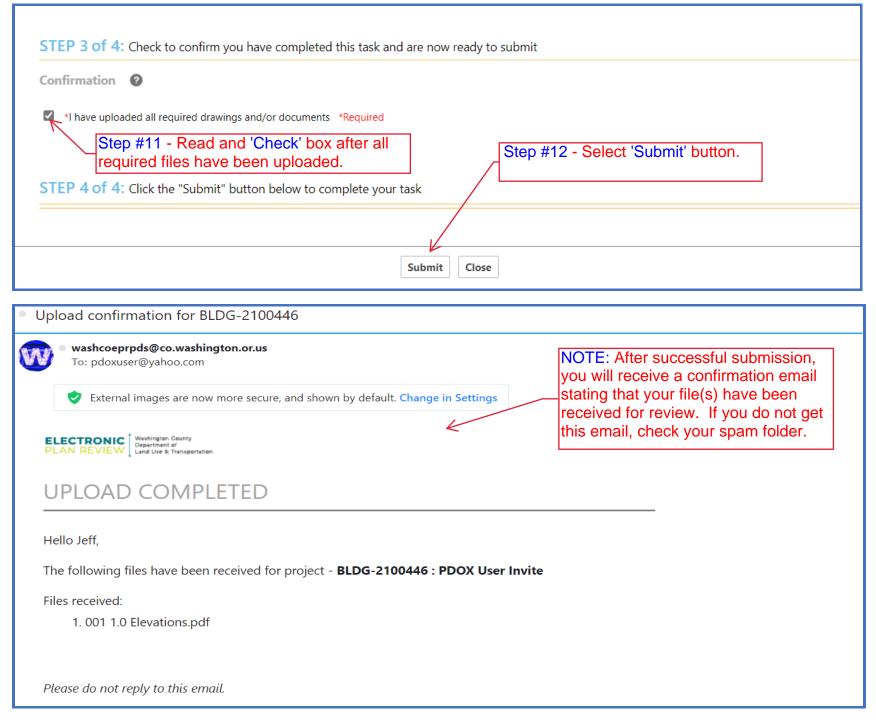
NOTE: If desired, instructional video available.

X ProjectDox	- ProjectDox -	Test 9.2.8.	909 - Work - Microsoft	: Edge											- 0	×
🙃 https://	/sbwcepr9.co	owashing	gton.or.us/ProjectD	okWebU	II/Project/F	rojectCorrection	ns?proj	ectID=13041&	wflowTaskID=8116							Q
Refresh	• L	Show A Show A	/	~	Status: Cycle:	Show All Show All	~	Response: Time:	Show All Show All	~	Search:	Enter keyword		Clos	e Window	
		,								Add Cor	mment / A	sk Question	Please enter	your response	s 😧	
	Ref.#	1	Permit echnicia	n			Jeff	Shelby	11/15/2	1 1:12 PM			Type your response here.			
	Unresol Checklist		corner elevation easements and o	s (if the drivewa	re is more y; footprir	than a 4-ft ele t of structure (vation includi	differential, p ing decks); loc	ust show lot and building alan must show contour ation of wells/septic sys mpervious area; existing	ine at 2-ft tems; utili	t intervals); ty locations	location of s; direction	Step #6 - Provide response(s) for ea applicable.		t, as	
	Ref.#	2	Permit Technicia	n			Jeff	Shelby	11/15/2	1 1:12 PM			No response required.			
	Info Or Comme	-	Prior to issuance	of peri	nit CWS c	r HHS approva	al letter	r is required to	b be submitted.							l

	Upload all required plans and	I documents Step #7 - Choose whether new files to be uploaded are identical to existing.
rsion Upload	for: BLDG-2100446 🛛 🛛 🛛 🖉	uploaded are identical to existing.
	les" to upload files as new version o upload any additional new file int	updates for files previously submitted and received. to this project as requested
/ersioned Files	New Files	
	ed files named exactly te prior versions?	Yes No Learn how
* "name-v2.pdf	f" is not an "exact" file name ma	atch to "name.pdf" NOTE:_If desired, Instructional
Please click appr	ropriately for the type of files you	video available
Please click app	ropriately for the type of files you	video available
Please click appr Uploaded f		video available
	ïles:	video available
Uploaded f Select folder to	ïles:	video available
Uploaded f Select folder to	ïles: open file list. ngs (1 - 1 New)	video available







END OF DOCUMENT