
City of Banks



- Urban Growth
 Boundary
- --- City Limits








Existing Conditions

Existing Two-Way Stop-Controlled Intersection



North Banks Public Outreach Event







Increased delay on Banks Road Approach* **Intersection Meets** Oregon Department of Transportation (ODOT) Traffic Signal Warrants* 2027 2028 Intersection Fails^{1*}

^{*} Includes the forecasted projections for East Banks growth due to Urban Growth Boundary (UGB) expansion

¹ According to Traffic Mobility Standards

² Future planning year according to Banks Transportation System Plan

Conceptual Roundabout Option #1

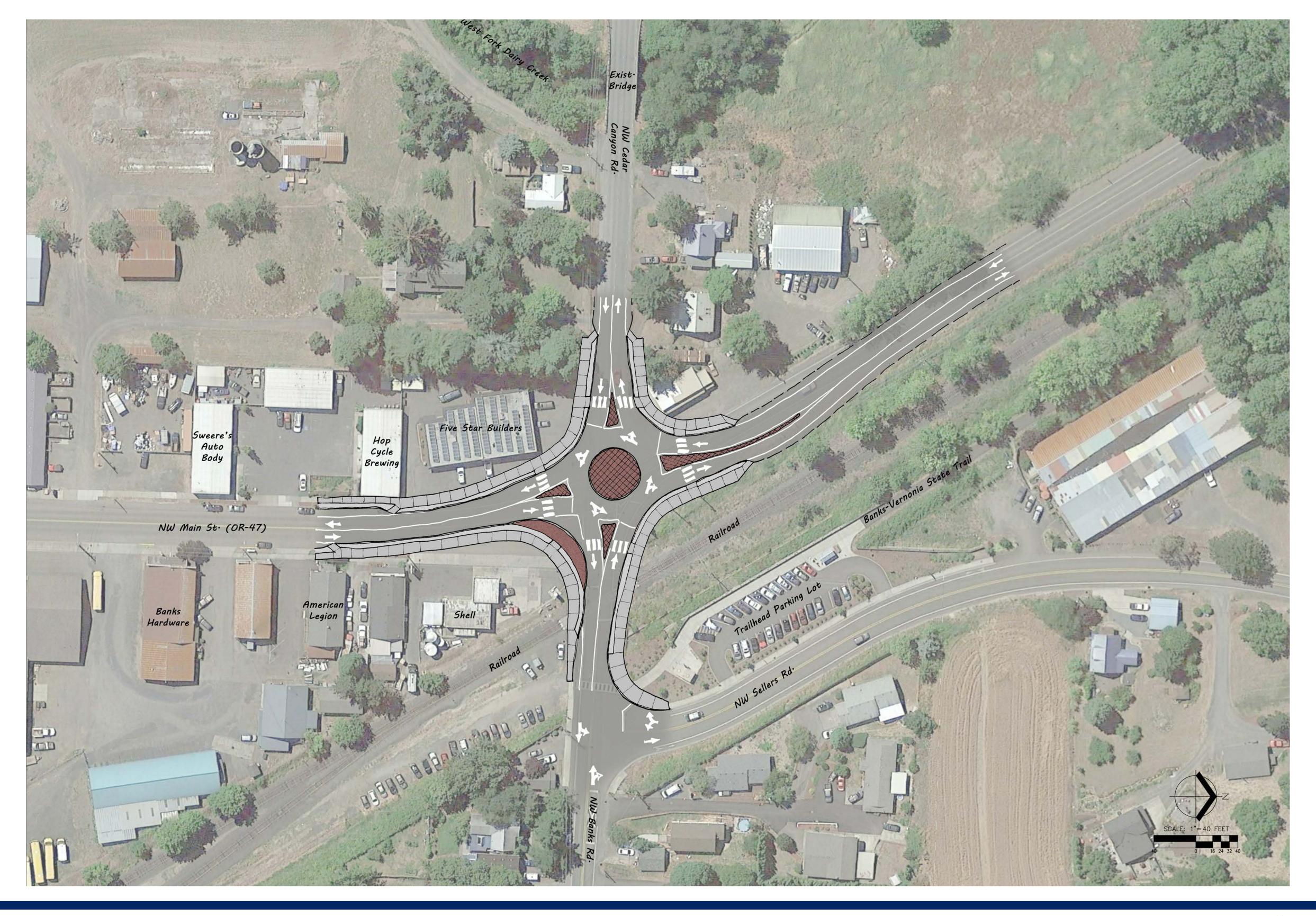








Conceptual Roundabout Option #2









Conceptual Signal Option









Why a Roundabout?


- » Proven safety benefit over signalized intersection:
 - 35% reduction in total crashes*
 - 75% reduction in injury crashes*
 - Over 90% reduction in fatalities*
 - Very little reported pedestrian and bicycle crash experience
- Shorter delays than a signal
- Less pollution as a result of lower idling time
- "Gateway" enhancement



Roundabout at Highway 47

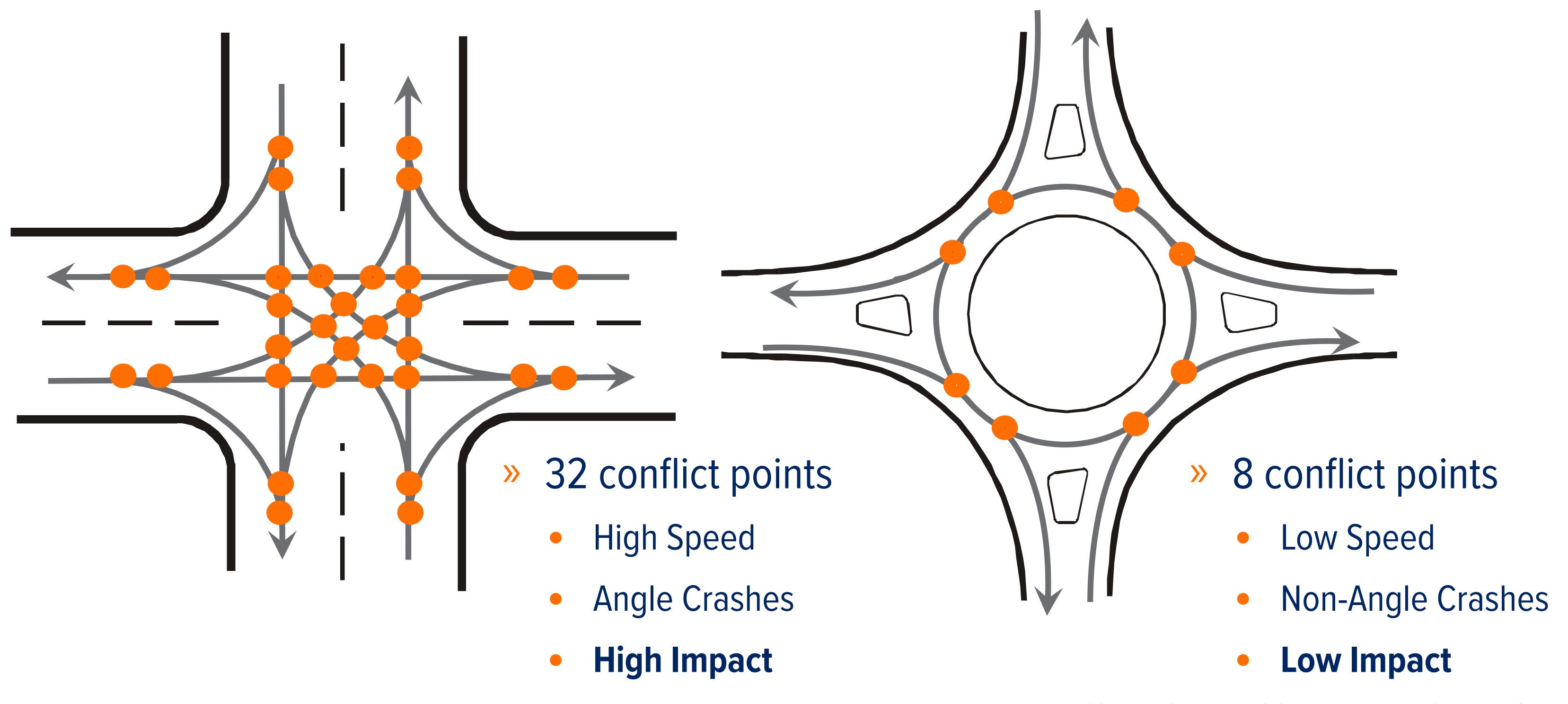
* National Cooperative Highway Research Program (NCHRP) Report 572: Roundabouts in the United States — A 2007 publication sponsored by the American Association of State Highway and Transportation Officials (AASHTO) and Federal Highway Administration (FHWA)








Reduced Conflict Points



* Source: NCHRP Report 672: Roundabouts: An Informational Guide








Intersection Users

- » Pedestrians
- » Bicyclists
- » Passenger Vehicles
- » Log Trucks
- >> Lowboy Trucks
- Semi-Trucks
- Combines

- Tractors
- » Firetrucks
- » Motor Homes/
 Recreational Vehicles
- School Buses
- Other



















Proposed Schedule

	2017	2018				2019				2020	
	Q4	Q1	Q2	Q3	Q4	Q1	Q2	Q3	Q4	Q1	Q2
Public Open House 1		Decembe	er 2017								
Preliminary Design				January -	- June 20	018					
Final Design						July – De	ecember 2	2018			
Public Open House 2						Jan	uary/Feb	ruary 201	9		
Construction					June 2	2019 – Ju	ne 2020				







How to Stay Involved

Open Houses

An additional open house is planned after final design and prior to the start of construction.

One-on-One Meetings

>>> The project team is always available to talk about specific concerns or questions upon request.

Comments

Your comments and ideas are always welcome. Use the comment form provided at tonight's meeting or submit your comments electronically via the project website.

Electronic Mailing List

- Periodic project update newsletters will be mailed electronically to interested parties who sign up.
- >>> Subscribe at the sign-in table today!


Mailer Updates/Flyers

- Mailers will continue to be sent periodically to residents and businesses within the vicinity of the project to keep stakeholders informed of upcoming meetings and activities that impact traffic.
- We encourage you to visit the website periodically and/or sign up to be added to the electronic mailing list.

Project Website

- A project-specific website will be kept up to date with project information at:
 - www.co.washington.or.us/transportationprojects







Post Your Ideas Here

- 1. Take a look at the aerial map. What comes to mind?
- 2. Grab a Post-it note and pen.
- 3. Write a brief note on a Post-it note that identifies a concern, idea, issue, comment, or compliment.

- 4. Stick the note on the map in the general vicinity of where your note applies.
- 5. Too much information to write on one Post-it note? Complete a Comment Form before you leave.





Banks Expansion Areas





Urban Growth
Boundary (UGB)



UGB Expansion
Area



City Limits



Critical
Intersections



