

### Saltzman Road Improvement Project (Laidlaw Road to Bayonne Lane)

### PROJECT ADVISORY COMMITTEE MEETING #5



02/18/2021

### Land Use & Transportation

co.washington.or.us

### Project Overview

Saltzman Road: Laidlaw Road to Bayonne Lane:

- Narrow vehicle lanes; no bicycle and pedestrian facilities
- MSTIP 3e description (\$5.3M allocation): Full improvement of existing alignment, including wider travel lanes, bike lanes and sidewalks; OR partial funding for improvement on "western alignment." Total project estimate [to improve existing alignment] is \$6.5 million. The remaining \$1.2 million is proposed from the Bonny Slope West funding plan.
- Improvement options to be evaluated by the BCC



# Project Advisory Committee

The Saltzman Road Project Advisory Committee (PAC) was created to help decision-makers understand the community's preference for one of the two proposed alignment alternatives

### Members represented a variety of viewpoints and organizations

PAC Member	Representing	PAC Member	Representing	PAC Member	Representing
Suresh Bala	Bauer Highlands HOA	Asif Rahman	BNC/Homeown er	Christopher Temple-Morris	Findley Elementary School
Bruce Barbarasch	THPRD	Trace Richards	TVF&R	Mariana Valenzuela	Centro Cultural
Mary Manseau	CPO 7	Virginia Bruce	CPO 1	Venkat Kambham	Arbor Heights Neighborhood

## Initial Alignment Alternatives

### Eastern Alignment (3-lanes)\*

\* Revised option (2-3 lanes, curb-tight sidewalks; tighter curve at Paul property) shown on slide 7

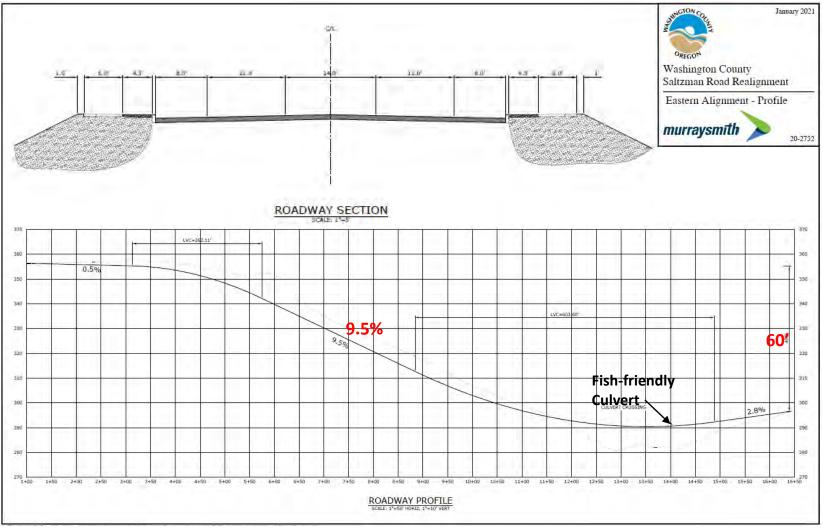
### Western Alignment (2-3 lanes)



## Initial Eastern Alignment Plan (3 lanes)

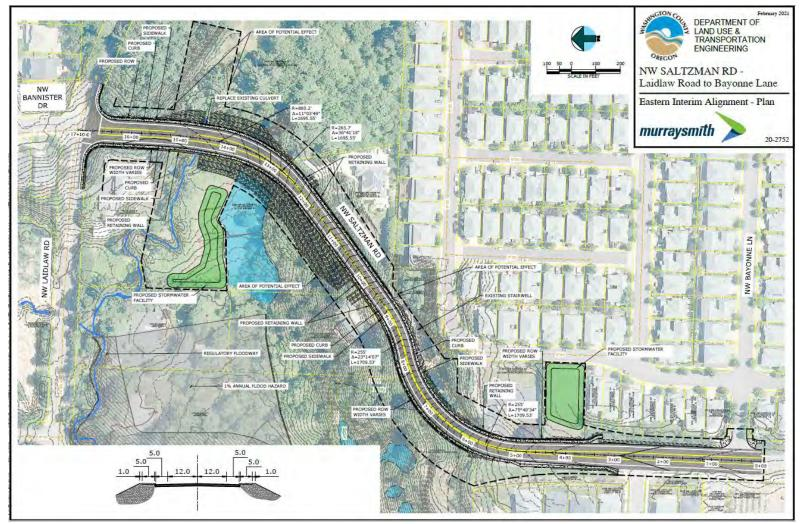


## → Initial Eastern Alignment Profile (3 lanes)



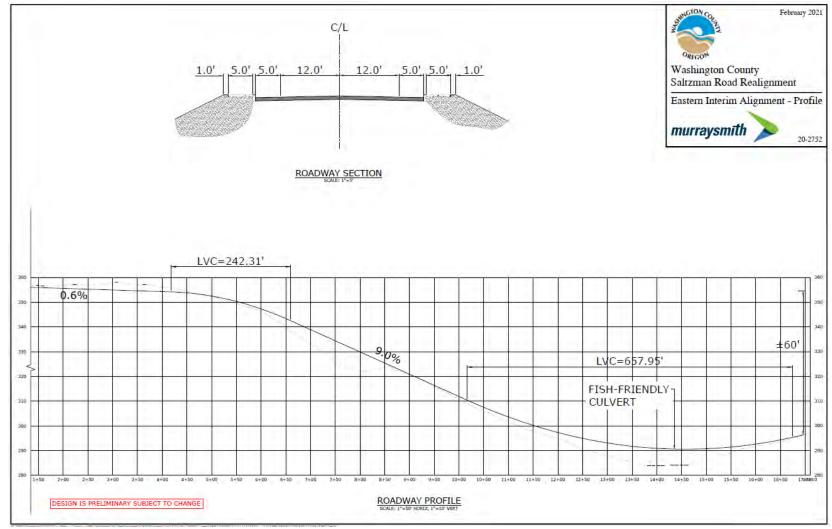
co.washington.or.us

### Revised Eastern Alignment Plan (new info)



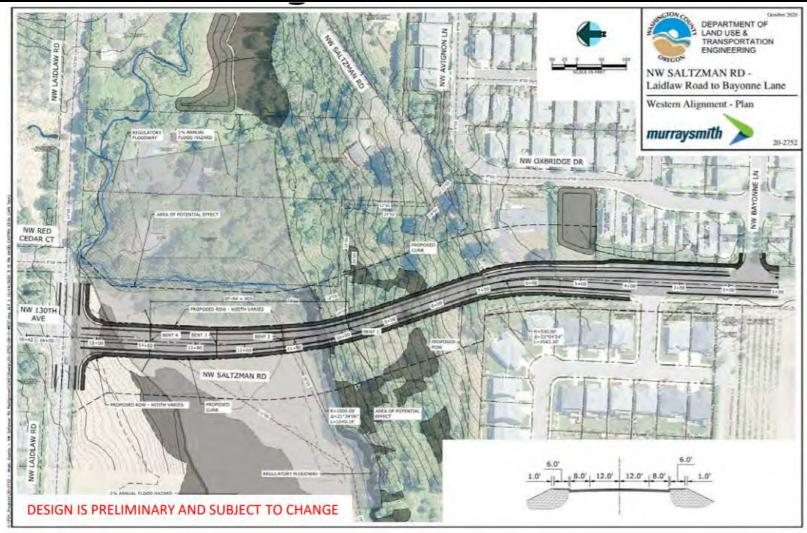
co.washington.or.us

### → Revised Eastern Alignment Profile (new info)

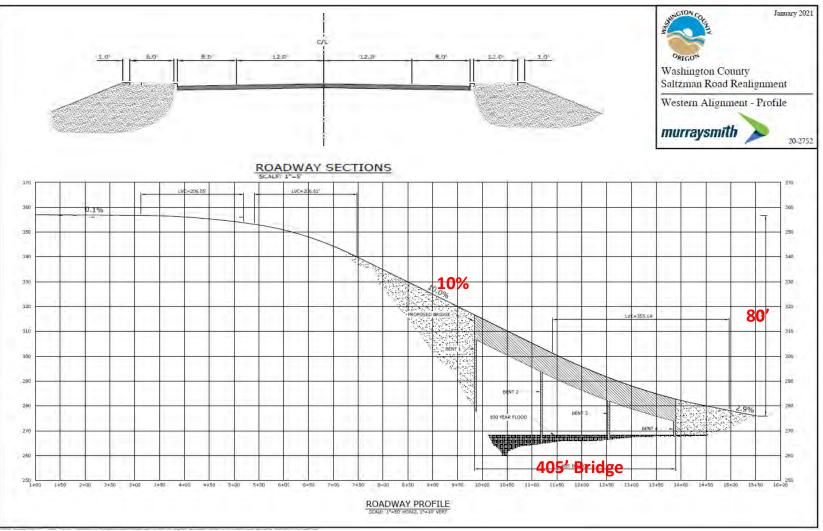


co.washington.or.us

## Western Alignment Plan (2-3 lanes)



### → Western Alignment Profile



# Western Alignment Viewing East (new info)



## Western Alignment Viewing South (new info)



## Western Alignment Viewing North (new info)



### → PAC Comparison Criteria

Comparison Criteria <sup>1</sup>	Eastern Alignment	Eastern Interim Alignment	Western Alignment	Reason for Higher Impact Potential
Environmental Permitting	**	**	***	Would need to demonstrate to DSL/ACOE/CWS that it is the least environmentally damaging or impactful alternative.
Stormwater Management	****	***	****	Western and Eastern Alignment have more impervious area then Eastern Interim Alignment.
Structures	**	**	****	Bridge construction vs. culvert replacement
Traffic	*	*	***	Additional improvements may be necessary for neighborhood connectivity at 130 <sup>th</sup> /Laidlaw.
Utilities	**	**	****	Utilities within private easements may be impacted by construction and may have reimbursable relocations at the cost of the Project.
Right-of-Way	***	**	****	The Western Alignment will have a larger ROW needs due to new alignment.
Trees	***	***	**	Larger clearing of wooded area.
Traffic Control	***	****	**	Eastern Alignment requires road closure and detour route during construction.
Safety	*	***	*	Horizontal curve has lower safe speed.
Estimated Total Project Cost	\$10.6 m	\$8.2 m	\$19.1 m	Includes 40% construction continency and 15% administration contingency (all alignments)

# > Tentative Next Steps

- Follow up PAC meeting #5: 2/18/2021
- Board of Commissioners briefing: 4/6/21 (tentative)
- Engineering Design: 4/2021 4/2023\*
- Environmental Studies and Permitting: 4/2021 12/2022\*
- *Right-of-Way Acquisition: 9/2022 5/2023\**
- *Construction:* 7/2023 12/2024\*

\* Dependent on Board approval of funding for a preferred improvement option.



### Saltzman Road PAC: <u>www.co.washington.or.us/Saltzman</u>

- PAC meeting agendas and summaries
- PAC member alignment alternatives evaluation forms
- Alignment alternatives cost estimates
- Alignment alternatives evaluation memo



### • PAC members discussion and public comments